

ROCKWALL CITY COUNCIL REGULAR MEETING

Monday, May 17, 2021 - 5:00 PM

City Hall Council Chambers - 385 Goliad St., Rockwall, TX 75087

- I. Call Public Meeting to Order
- II. Executive Session.

The City of Rockwall City Council will Recess into Executive Session to discuss the following matter as authorized by Chapter 551 of the Texas Government Code:

- **1.** Discussion regarding appointment of city council subcommittees, board liaisons and designation of Mayor Pro Tem, pursuant to Section, §551.074 (Personnel Matters).
- 2. Discussion regarding the 212 Development Agreement and the possible annexation of land in the vicinity of FM-1141 and Clem Road pursuant to Section §551.072 (Real Property) and Section §551.071 (Consultation with Attorney).
- **3.** Discussion regarding appointment of Presiding Judge, Associate Judge, and Prosecutor of the Rockwall Municipal Court, pursuant to Section, §551.074 (Personnel Matters).
- **4.** Discussion regarding Texas Coalition for Affordable Power and Gexa Energy's notice of Ancillary Services costs pursuant to Section 551.071 (Consultation with Attorney) and Section 551.086 (Competitive Matter).
- III. Adjourn Executive Session
- IV. Reconvene Public Meeting (6:00 P.M.)
- V. Invocation and Pledge of Allegiance Mayor Fowler
- VI. Proclamations & Ceremonial Items
 - 1. Swearing in of Newly Elected City Council Members
 - 2. Mental Health Awareness Month
 - 3. Motorcycle Safety & Awareness Month
 - 4. Safe Boating Week
 - 5. Public Works Week
- VII. Open Forum

This is a time for anyone to address the Council and public on any topic not already listed on the agenda or set for a public hearing. Per Council policy, public comments should be limited to three minutes out of respect for other citizens' time. If you have a topic that warrants longer time, please contact the City Secretary at kcole@rockwall.com to be placed on the Agenda during the "Appointment Items" portion of the meeting. This will allow your topic to be provided sufficient time for discussion and will permit proper notice to be given to the public. On topics raised during Open Forum, please know Council is not permitted to respond to your comments during the meeting since the topic has not been specifically listed on the agenda (the Texas Open Meetings Act requires that topics of discussion/deliberation be posted on an agenda not less than 72 hours in advance of the Council meeting). This, in part, is so that other citizens who may have the same concern may also be involved in the discussion.

- VIII. Take any Action as a Result of Executive Session
- IX. Consent Agenda

These agenda items are routine/administrative in nature, have previously been discussed at a prior City Council meeting, and/or they do not warrant Council deliberation. If you would like to discuss one of these items, please let the City Secretary know before the meeting starts so that you may speak during "Open Forum."

- 1. Consider approval of the minutes from the May 3, 2021 regular city council meeting, and take any action necessary.
- **2.** Consider approval of the minutes from the May 10, 2021 special city council meeting, and take any action necessary.
- **3.** Consider a resolution denying approval of an amendment to the Distribution Cost Recovery Factor increase in distribution rates filed by Oncor Electric Delivery, approving cooperation with the Steering Committee of Cities served by Oncor to evaluate the filing, to negotiate with Oncor on the City's behalf, and take any action necessary.
- **4.** Consider awarding bids to various vendors and authorizing the Interim City Manager to execute Purchase Orders for the installation of a new Pickleball Court and Parking Lot at the Park at Hickory Ridge in the amount of \$456,678.61 to be funded out of the Recreation Development Fund, and take any action necessary.
- 5. Consider awarding a bid to Caldwell Country Chevrolet and authorizing the Interim City Manager to execute a Purchase Order for two new 2021 model Police Pursuit Tahoe's in the amount of \$116,000 to be funded out of General Fund Reserves to replace 'total loss' vehicles involved in accidents, and take any action necessary.
- **6.** Consider approval of the construction contract for the Ridge Road West Reconstruction Project and authorize the Interim City Manager to execute a construction contract with DDM Construction Corporation in the amount of \$3,354,900.00 to be funded out of 2018 Street Bonds, and take any action necessary.
- 7. Consider approval of the contract for the construction materials testing for the Ridge Road West Reconstruction Project and authorize the Interim City Manager to execute a construction contract with ESC Southwest, LLP in the amount of \$62,590.00 to be funded by 2018 Street Bonds, and take any action necessary.
- **8.** Consider approval of a professional engineering services contract with Birkhoff, Hendricks, and Carter, L.L.P. to perform the engineering design and the construction plans for the SH 276 Utility Relocation Project in an amount not to exceed \$251,020.00, to be funded out of the Water and Sewer Fund, and take any action necessary.
- **9.** Consider approval of the construction contract for the Heath Street Pump Station Project and authorize the Interim City Manager to execute a construction contract with Crescent Construction, Inc. in the amount of \$2,777,000.00 to be funded out of the Water and Sewer Fund, and take any action necessary.
- 10. Consider approval of the contract for the construction materials testing for the Heath Street Pump Station Improvement Project and authorize the Interim City Manager to execute a construction contract with Alliance Geotechnical Group in the amount of \$32,915.63 to be funded out of the Water and Sewer Fund, and take any action necessary.
- 11. Consider approval of the construction contract for the North Lakeshore Bridge Repair Project and authorize the Interim City Manager to amend the General Fund Budget and execute a construction contract with A&B Construction, LLC in the amount of \$489,414.50 to be funded out of General Fund Reserves, and take any action necessary.
- 12. P2021-019 Consider a request by Humberto Johnson of the Skorburg Co. on behalf of John Arnold of Gideon Grove Addition, LTD for the approval of a *Einal Plat* for Phase 2 of the Gideon Grove Subdivision consisting of 84 single-family residential lots on a 30.36-acre tract of land identified as a portion of Tract 1-01 of the S. R. Barnes Survey, Abstract No. 13, City of Rockwall, Rockwall County, Texas, zoned Planned Development District 84 (PD-84) for Single-Family 7 (SF-7) District land uses, generally located at the northwest corner of the intersection of E. Quail Run Road and John King Boulevard, and take any action necessary.

- 13. P2021-020 Consider a request by Randall Eardley of Weir & Associates, Inc. on behalf of Stephen Doyle of Structured REA-Rockwall Land, LLC for the approval of a Preliminary Plat for Lots 1-6, Block A, Fit Sport Life Addition being a 55.784-acre tract of land identified as a portion of Tract 22 and all of Tracts 22-2 & 24 of the R. Irvine Survey, Abstract No. 120, City of Rockwall, Rockwall County, Texas, zoned Commercial (C) District, situated within the IH-30 Overlay (IH-30 OV) and FM-549 Overlay (FM-549 OV) Districts, generally located at the southeast corner of the intersection of Corporate Crossing [FM-549] and the IH-30 Frontage Road, and take any action necessary.
- **14.** Consider approval of a recommendation from the Hotel Occupancy Tax (HOT) Subcommittee regarding funding for the Texas State Association of Fire Fighters Convention in the amount of \$66,341 and authorize the Interim City Manager to execute associated contract, and take any action necessary.

X. Appointment Items

1. Appointment with Planning & Zoning Commission representative to discuss and answer any questions regarding planning-related cases on the agenda.

XI. Public Hearing Items

If you would like to speak regarding an item listed below, please turn in a (yellow) "Request to Address City Council" form to the City Secretary either before the meeting or as you approach the podium. The Mayor or Mayor Pro Tem will call upon you to come forth at the proper time. Please limit your comments to no more than three minutes.

- 1. Z2021-008 Hold a public hearing to discuss and consider a request by Lance Tyler on behalf of the owner Mike Worster for the approval of an ordinance for a Specific Use Permit (SUP) allowing Residential Infill Adjacent to an Established Subdivision, an Accessory Building, and a Guest Quarters/Secondary Living Unit for the purpose of constructing a single-family home, accessory building, detached garage, and guest quarters/secondary living unit on a 8.011-acre tract of land identified as Tract 19-2 of the S. S. McCurry Survey, Abstract No. 146, City of Rockwall, Rockwall County, Texas, zoned Planned Development District 5 (PD-5) for Single-Family 8.4 (SF-8.4) District land uses, addressed as 550 E. Quail Run Road, and take any action necessary (1st Reading).
- 2. Z2021-009 Hold a public hearing to discuss and consider a request by Michael Morgan on behalf of the owner Gary Scott Barron for the approval of an ordinance for a Specific Use Permit (SUP) allowing Residential Infill in an Established Subdivision for the purpose of constructing a single-family home on a 0.16-acre parcel of land identified as Lot 9, Block D, Foree Addition, City of Rockwall, Rockwall County, Texas, zoned Single-Family 7 (SF-7) District, addressed as 704 Parks Avenue, and take any action necessary (1st Reading).
- **3. Z2021-010** Hold a public hearing to discuss and consider a request by Mark Klecha for the approval of an **ordinance** for a *Specific Use Permit (SUP)* superseding *Ordinance No. 20-34* and allowing an accessory building that does not conform to *S-231* [*Ordinance No. 20-34*] on a 0.2297-acre parcel of land identified as Lot 6, Block O, Hillcrest Shores Addition, City of Rockwall, Rockwall County, Texas, zoned Planned Development District 11 (PD-11) for Single-Family 10 (SF-10) District land uses, addressed as 1748 Lake Breeze Drive, and take any action necessary **(1st Reading)**.
- **4. Z2021-011** Hold a public hearing to discuss and consider a request by Kristi Bryant for the approval of an **ordinance** for a *Specific Use Permit (SUP)* for an *Accessory Building* to allow an existing greenhouse on a 0.496-acre tract of land identified as Lot 5 & 6, Block A, Highridge Estates Addition, City of Rockwall, Rockwall County, Texas, zoned Single-Family 10 (SF-10) District, addressed as 710 & 804 S. Alamo Road, and take any action necessary **(1st Reading)**.
- 5. **Z2021-013** Hold a public hearing to discuss and consider approval of an **ordinance** for a *Text Amendment* to Subsection 06.15, *Lake Ray Hubbard Takeline Overlay (TL OV) District*, of Article 05, *District Development Standards*, of the Unified Development Code (UDC) [Ordinance No. 20-02] for the purpose of clarifying the requirements for temporary structures on leased property within the takeline area (1st Reading).

XII. Action Items

If your comments are regarding an agenda item below, you are asked to wait until that particular agenda item is up for discussion, and the Mayor or Mayor Pro Tem will call you forth to the podium to hear your comments (please limit to 3 minutes or less). This allows for all public comments to be grouped with each specific agenda item for the Council to consider, and they are then easily referenced in meeting recordings.

- 1. Discuss and consider Park Board recommendation regarding naming the lighthouse at The Harbor in memory of former Rockwall Mayor, Scott Self, and take any action necessary.
- 2. A2021-001 Discuss and consider the expiration of existing 212 Development Agreements for two (2) areas contiguous with the City of Rockwall's corporate limits and being identified as: (Area 1) approximately 177.47-acres of land generally located southeast of Hanby Lane and Buffalo Way Road; and (Area 2) approximately 24.98-acres of land located along the southeast side of FM550, south of SH276; and take any action necessary.

XIII. Executive Session.

The City of Rockwall City Council will Recess into Executive Session to discuss the following matter as authorized by Chapter 551 of the Texas Government Code:

- **1.** Discussion regarding appointment of city council subcommittees, board liaisons and designation of Mayor Pro Tem, pursuant to Section, §551.074 (Personnel Matters).
- 2. Discussion regarding the 212 development agreement and the possible annexation of land in the vicinity of FM-1141 and Clem Road pursuant to Section §551.072 (Real Property) and Section §551.071 (Consultation with Attorney).
- **3.** Discussion regarding appointment of Presiding Judge, Associate Judge, and Prosecutor of the Rockwall Municipal Court, pursuant to Section, §551.074 (Personnel Matters).
- **4.** Discussion regarding Texas Coalition for Affordable Power and Gexa Energy's notice of Ancillary Services costs pursuant to Section 551.071 (Consultation with Attorney) and Section 551.086 (Competitive Matter).

XIV. Reconvene Public Meeting & Take Any Action as Result of Executive Session

XV. Adjournment

This facility is wheelchair accessible and accessible parking spaces are available. Request for accommodations or interpretive services must be made 48 hours prior to this meeting. Please contact the City Secretary's Office at (972) 771-7700 or FAX (972) 771-7727 for further information.

The City of Rockwall City Council reserves the right to adjourn into executive session at any time to discuss any of the matters listed on the agenda above, as authorized by Texas Government Code ¶ 551.071 (Consultation with Attorney) ¶ 551.072 (Deliberations about Real Property) ¶ 551.074 (Personnel Matters) and ¶ 551.087 (Economic Development)

I, Kristy Cole, City Secretary for the City of Rockwall, Texas, do hereby certify that this Agenda was posted at City Hall, in a place readily accessible to the general public at all times, on the 14th day of May, 2021 at 4:00 p.m. and remained so posted for at least 72 continuous hours preceding the scheduled time of said meeting.

Kristy Cole, City Secretary	Date Removed
or Margaret Delaney, Asst. to the City Sect.	



TO: Honorable Mayor & City Council Members

FROM: Kristy Cole, City Secretary/Assistant to the City Manager

DATE: May 12, 2021

SUBJECT: Swearing in of newly elected city council members

Rockwall Municipal Court Judge Matthew R. Scott will be present to administer the Oath of Office to newly elected Mayor, Kevin Fowler.

Rockwall County Judge Brian Williams will be present to administer the Oath of Office to newly elected Council Members Bennie Daniels, Dana Macalik and Anna Campbell.

Rockwall County Judge / Justice of the Peace Mark Russo will be present to administer the Oath of Office to newly elected Council Member Clarence Jorif.

The terms associated with the newly elected officials are as follows:

OFFICE	NAME	TERM
Mayor	Kevin Fowler	Two (2) Years – ending May 2023
Place 1	Bennie Daniels	Two (2) Years – ending May 2023
Place 3	Clarence L. Jorif	Two (2) Years – ending May 2023
Place 5	Dana K. Macalik	Two (2) Years – ending May 2023
Place 6	Anna Campbell	One (1) Year – ending May 2022



Whereas, according to the National Council for Behavioral Health,

- I in 5 U.S. adults experience mental illness each year;
- I in 20 U.S. adults experience serious mental illness each year;
- I in 6 U.S. youth aged 6-17 experience a mental health disorder each year;
- 50% of all lifetime mental illness begins by age 14, and 75% by age 24;
- Suicide is the second leading cause of death among people aged 10-34; and

Officeas, almost everyone has been touched by mental illness, either directly or through someone they care about, regardless of geography, gender, age, politics, or socioeconomic status; and

Whereas, navigating life with a mental health condition can be tough, with stigma, bullying and discrimination often posing large obstacles to early identification and effective treatment that could potentially allow impacted individuals an ability to lead full, productive lives; and

Whereas, the need for comprehensive, coordinated mental health services for children, youth, young adults, and families in our community is a critical responsibility; and

Officeas, we as a city vow to come together to help end the silence and stigma surrounding mental illness, which for far too long has made people feel isolated and alone and has caused them not to seek the help they truly need.

Mow, Therefore, I, Kevin Fowler, Mayor of the City of Rockwall, Texas, do hereby proclaim May 202 I as

MENTAL HEALTH AWARENESS MONTH

in the City of Rockwall and urge all citizens to take time to learn about mental health while displaying compassion and understanding to those who are navigating mental illness in their own, personal lives.

In Witness Whereof, I hereunto set my hand and official seal this 17th day of May, 2021.



Whereas, today's society finds more citizens involved in motorcycling on the roads of our country; and

Officeas, motorcyclists are roughly unprotected and are much more likely to be injured or killed in a crash than other vehicle drivers; and

Whereas, safety-related campaigns have helped inform riders and motorists alike of ways to reduce motorcycle related risks, injuries, and most of all fatalities, through a comprehensive approach to motorcycle safety; and

Officeas, it is the responsibility of all who put themselves behind the wheel to become aware of motorcyclists and to regard them with the same respect as any other vehicle traveling the highways of this country; and

Whereas, we urge our community to be aware of the inherent dangers involved in operating a motorcycle and for drivers to give motorcyclists the respect on the road they deserve.

Sow. Therefore, I, Kevin Fowler, Mayor of the City of Rockwall, Texas, do hereby proclaim May 2021 as:

MOTORCYCLE SAFETY & AWARENESS MONTH

In the City of Rockwall and urge all citizens to do their part to increase safety and awareness of motorcyclists in and around our community.

In Witness Whereof, I hereby affix my official hand and seal this 17th day of May, 2021.



Officeas, for nearly 90 million Americans, including many local citizens in our lakeside community, boating is a popular recreational activity, allowing families and friends time together while boating, sailing, paddling, and fishing; and

Officeas, during National Safe Boating Week, we want to bring special attention to this pastime and remind recreational boaters of a few tips to ensure that they and their loved ones are safe and responsible while exploring our nation's waterways; and

Officeas, on average, 650 people die each year in boating-related accidents in the U.S. with approximately three-fourths of these fatalities being caused by drowning; and

Officeras, modern life jackets are more comfortable, attractive, and wearable than styles of the past, and a significant number of boaters whose lives were lost annually due to drowning would be alive today had they worn a life jacket; and

Officeas, the U.S. Coast Guard Auxiliary, Flotilla 5-10, Division 5, District 8CR, which represents Lake Ray Hubbard, supports programs which result in our waterways having a safe, accident free record, providing valuable tips and information to help ensure your activities don't result in tragedy.

Mow, Therefore, I, Kevin Fowler, Mayor of the City of Rockwall, do hereby proclaim the week of May 22 – 28, 2021, as

SAFE BOATING WEEK

in the City of Rockwall and urge all residents to institute safe boating practices and "Wear It" this week and throughout the entire boating season.

In Witness Official seal this 17th day of May, 2021.



Whereas, Public works services provided in our community are an integral part of our citizens' everyday lives; and

Officient, the support of an understanding and informed citizenry is vital to the efficient operation of public works systems and programs such as water, sanitary and storm sewers, streets and alleys, as well as providing support for various City Departments; and

Officeas, the health, safety and comfort of this community greatly depends on these facilities and services; and

Officials, the quality and effectiveness of these facilities, as well as their planning, design and construction, is vitally dependent upon the efforts and skill of public works officials; and

Officeas, the efficiency of the qualified and dedicated personnel who staff public works departments is materially influenced by the people's attitude and understanding of the importance of the work they perform.

Of Mereas, National Public Works Week is a celebration of the tens of thousands of men and women in North America who provide and maintain the infrastructure and services collectively know as public works.

Sow, Therefore, I, Kevin Fowler, Mayor of the City of Rockwall, do hereby proclaim the week of May 16-22, 2021, as:

PUBLIC WORKS WEEK

in the City of Rockwall, and encourage all citizens to acquaint themselves with the issues involved in providing our public works and recognize the contributions public works officials make every day to our health, safety, comfort and quality of life.

In Witness Whereof, I hereunto affix my hand and official seal this 17th day of May, 2021.



ROCKWALL CITY COUNCIL REGULAR MEETING Monday, May 03, 2021 - 5:00 PM City Hall Council Chambers - 385 Goliad St., Rockwall, TX 75087

I. CALL PUBLIC MEETING TO ORDER

Mayor Pruitt called the public meeting to order at 5:00 p.m. Present were Mayor Jim Pruitt, Mayor Pro Tem Kevin Fowler, and Council Members Anna Campbell, Dana Macalik, John Hohenshelt, Kevin Fowler, Bennie Daniels and Trace Johannesen. Also present

II. EXECUTIVE SESSION.

THE CITY OF ROCKWALL CITY COUNCIL WILL RECESS INTO EXECUTIVE SESSION TO DISCUSS THE FOLLOWING MATTER AS AUTHORIZED BY CHAPTER 551 OF THE TEXAS GOVERNMENT CODE:

- **1.** Discussion regarding the acquisition of land in the vicinity of W. Rusk Street [SH-66] and N. Second Street pursuant to Section §551.072 (Real Property).
- 2. Discussion regarding possible sale/purchase/lease of real property in the vicinity of downtown, pursuant to Section §551.072 (Real Property) and Section §551.071 (Consultation with Attorney).
- **3.** Discussion regarding possible sale/purchase/lease of real property in the vicinity of Airport Road & John King Blvd pursuant to Section §551.072 (Real Property) and Section §551.071 (Consultation with Attorney).
- **4.** Discussion regarding agreements between the City of Rockwall and Blackland Water Supply Corporation (WSC) pursuant to Section §551.071 (Consultation with Attorney).
- **5.** Discussion regarding appointment(s) to city's Board of Adjustments (BOA), pursuant to Section 551.074 (Personnel Matters)

III. ADJOURN EXECUTIVE SESSION

Council adjourned from Executive Session at 6:00 p.m.

IV. RECONVENE PUBLIC MEETING (6:00 P.M.)

Mayor Pruitt reconvened the public meeting at 6:01 p.m.

V. INVOCATION AND PLEDGE OF ALLEGIANCE - COUNCILMEMBER HOHENSHELT

Councilmember Hohenshelt delivered the invocation and led the Pledge of Allegiance.

- VI. PROCLAMATIONS / AWARDS / RECOGNITIONS
- 1. Outstanding Unit Citation, Rockwall Fire Department Chief Cullins

Fire Chief, Kenneth Cullins, came forth and read this commendation, recognizing A Shift at Station 2 for a recent life-saving act. John Vick of Senator Bob Hall's office then came forth and presented certificates of recognition to each of the crew members as well.

2. Hometown Hero - Marilyn King

Mayor Pruitt called forth Mrs. King and her daughter. He then read and presented her with a proclamation and a small plaque recognizing her as a "Hometown Hero" for all the work she does with Seniors at the local YMCA as well as her work to promote the U.S. Constitution through the Daughters of the American Revolution. Mr. Vick of Senator Hall's office then came forth and presented Mrs. King with a certificate on behalf of the senator.

3. Police Week Proclamation

Mayor Pruitt called forth Rockwall Police Chief Max Geron. He read and presented him with the proclamation for "Police Week." Chief Geron then said a few, brief words and called forth Rockwall Police Lieutenant, Aaron McGrew, and his family to recognize him for his recent accomplishment in graduating first in his class at the Institute for Law Enforcement Administration (ILEA) (a law enforcement leadership program).

4. National Day of Prayer

Mayor Pruitt explained what National Day of Prayer is and then read this proclamation into the record. He expressed that this proclamation is the very most important one that he has given annually since he has been mayor of Rockwall.

5. Older Americans Month

Mayor Pruitt called forth Margie Verhagen, who leads the Rockwall County Meals on Wheels program, and her program coordinator, Jessica, and one of her board members, David White. He then read and presented them with a proclamation naming May as "Older Americans Month."

6. Food Allergy Awareness Week

Mayor Pruitt called forth resident Sophia Ivory and her comrades. Ms. Ivory said a few words before the mayor then read and presented them with this proclamation for Food Allergy Awareness Week.

7. Recognition of graduating Youth Advisory Council (YAC) members

Mayor Pruitt called forth three YAC students – Mary Claire Weible, Parker Yarbrough, and Evelyn Valk – recognizing them for their service and participation on the city's YAC and congratulating them on their upcoming high school graduations.

8. Recognition of outgoing Mayor, Jim Pruitt

Mayor Pro Tem Kevin Fowler came forth and read a proclamation proclaiming today as "Mayor Jim Pruitt Appreciation Day" in the City of Rockwall. Mayor Pruitt then provided lengthy comments, generally thanking each of his fellow council members and city staff members for all of their hard work over the years.

VII. OPEN FORUM

Rick Crowley, former City Manager of Rockwall 701 Cornell Drive Rockwall, TX

Mr. Crowley came forth and thanked Mayor Pruitt for his years of service to the City of Rockwall.

Meredith and Ben Fox 850 Turquoise Place Rockwall, TX

Mr. and Mrs. Fox came forth and indicated that she would like to introduce Graham DeFranco, Rockwall resident who recently appeared on the TV show, American Idol. Mrs. Fox went on indicate that she would like the city to consider allowing Graham to be the 'opening act' for one of the bands that is already booked to perform at The Harbor during one of the city's upcoming Concert by the Lake events.

VIII. TAKE ANY ACTION AS A RESULT OF EXECUTIVE SESSION

Mayor Pro Tem Fowler moved to appoint Kyle Thompson as an "alternate" on the city's Board of Adjustments. Councilmember Hohenshelt seconded the motion, which passed by a vote of 7 ayes to 0 nays.

IX. CONSENT AGENDA

- 1. Consider approval of the minutes from the April 19, 2021 regular city council meeting, and take any action necessary.
- 2. P2021-017 Consider a request by Brian Wade of Raymond L. Goodson Jr., Inc. on behalf of Jason Linscott of Rockwall Regional Hospital, LLC for the approval of a <u>Replat</u> for Lot 25, Block A, Presbyterian Hospital of Rockwall Addition being a 23.0927-acre parcel of land identified as Lot 24, Block A, Presbyterian Hospital of Rockwall Addition, City of Rockwall, Rockwall County, Texas, zoned Planned Development District 9 (PD-9) for General Retail (GR) District land uses, addressed as 3142-3150 Horizon Road [FM-3097], and take any action necessary.
- **3. P2021-018** Consider a request by Jonathan Stites of Seefried Industrial Properties on behalf of Amazon.com Services, LLC for the approval of a *Final Plat* for Lot 1-3, Block A, DDF9 Addition being a 90.68-acre tract of land identified as Tract 20 & 20-1 of the A. Hanna Survey, Abstract No. 99, City of Rockwall, Rockwall County, Texas, zoned Light Industrial (LI) District, generally located at the southwest corner of Justin Road and Industrial Boulevard, and take any action necessary.
- 4. Consider approval of the construction contract for the Turtle Cove Boulevard. and W. Yellowjacket Lane Reconstruction Project and authorize the City Manager to execute a construction contract with Quality Excavation, LLC in the amount of \$1,128,090.00 to be funded by 2018 Street Bonds, and take any action necessary.
- 5. Consider approval of the contract for the construction materials testing for the Turtle Cove Boulevard. and W. Yellowjacket Lane Reconstruction Project and authorize the City Manager to execute a construction contract with Alliance Geotechnical Group in the amount of \$65,105.00 to be funded by 2018 Street Bonds, and take any action necessary.

Councilmember Hohenshelt moved to approve the Consent Agenda (#1, 2, 3, 4, and 5) (minus

#4). Mayor Pruitt seconded the motion, which passed by a vote of 7 ayes to 0 nays.

X. APPOINTMENT ITEMS

1. Appointment with Chris Knox of the Rockwall County Sheriff's Posse to hear a request for street closures on Fri. night, Nov. 5, 2021 thru Sat. afternoon, Nov. 6 on E. Kaufman St. and N. San Jacinto St. associated with the organization's annual "Roundup" event, and take any action necessary.

Mr. Knox came forth and spoke briefly about his event and request. Mayor Pruitt then moved to approve the street closures for this event, as requested. Mayor Pro Tem Fowler seconded the motion, which passed by a vote of 7 ayes to 0 nays.

2. Appointment with Rockwall Youth Advisory Council (YAC) to hear year-end program report, and take any action necessary.

YAC Members, Mary Claire Weible and Peyton Nielsen, came forth and briefed Council on the various activities in which YAC was involved over the course of the school year.

XI. ACTION ITEMS

 Consider an ordinance amending Chapter 22, Miscellaneous Offenses, of the Municipal Code of Ordinances to adopt changes that would address regulatory actions for improvements and storage on unleased land within the takeline, and take any action necessary. (2nd reading)

Councilmember Johannesen moved to approve the ordinance. Councilmember Macalik seconded the motion. The ordinance caption was read as follows:

CITY OF ROCKWALL ORDINANCE NO. 21-18

AN ORDINANCE OF THE CITY COUNCIL OF THE CITY OF ROCKWALL, TEXAS, AMENDING THE CODE OF ORDINANCES OF THE CITY OF ROCKWALL, AS HERETOFORE AMENDED, BY AMENDING CHAPTER 22, MISCELLANEOUS OFFENSES, FOR THE PURPOSE OF INCORPORATING A NEW ARTICLE THAT PROVIDES REGULATIONS AND ENFORCEMENT FOR THE UNLAWFUL USE OF UNLEASED LAND WITHIN THE LAKE RAY HUBBARD TAKELINE; PROVIDING FOR A PENALTY OF FINE NOT TO EXCEED THE SUM OF FIVE HUNDRED DOLLARS (\$500.00) FOR EACH OFFENSE; PROVIDING FOR A SEVERABILITY CLAUSE; PROVIDING FOR A REPEALER CLAUSE; PROVIDING FOR AN EFFECTIVE DATE.

The motion passed by a vote of 5 in favor with 2 abstentions (Pruitt and Fowler).

2. Discuss and consider holding concerts for local reality show contestants at The Harbor, and take any action necessary.

Council generally indicated that they are in agreement with having Graham DeFranco perform before an upcoming band takes the stage at an upcoming Concert by the Lake this season. Staff will coordinate these efforts.

XII. CITY MANAGER'S REPORT, DEPARTMENTAL REPORTS AND RELATED DISCUSSIONS PERTAINING TO CURRENT CITY ACTIVITIES, UPCOMING MEETINGS, FUTURE LEGISLATIVE ACTIVITIES, AND OTHER RELATED MATTERS.

- 1. Building Inspections Monthly Report March 2021
- 2. Fire Department Monthly Report March 2021
- 3. Parks & Recreation Department Monthly Report March 2021
- 4. Police Department Monthly Report March 2021
- 5. Sales Tax Historical Comparison
- **6.** Water Consumption Historical Statistics

Interim City Manager, Mary Smith, indicated that staff is available to answer questions Council may have concerning monthly reports that have been provided in the meeting packet. No discussion took place.

XIII. EXECUTIVE SESSION.

THE CITY OF ROCKWALL CITY COUNCIL WILL RECESS INTO EXECUTIVE SESSION TO DISCUSS THE FOLLOWING MATTER AS AUTHORIZED BY CHAPTER 551 OF THE TEXAS GOVERNMENT CODE:

- **1.** Discussion regarding the acquisition of land in the vicinity of W. Rusk Street [SH-66] and N. Second Street pursuant to Section §551.072 (Real Property).
- **2.** Discussion regarding possible sale/purchase/lease of real property in the vicinity of downtown, pursuant to Section §551.072 (Real Property) and Section §551.071 (Consultation with Attorney).
- **3.** Discussion regarding possible sale/purchase/lease of real property in the vicinity of Airport Road & John King Blvd pursuant to Section §551.072 (Real Property) and Section §551.071 (Consultation with Attorney).
- **4.** Discussion regarding agreements between the City of Rockwall and Blackland Water Supply Corporation (WSC) pursuant to Section §551.071 (Consultation with Attorney).
- **5.** Discussion regarding appointment(s) to city's Board of Adjustments (BOA), pursuant to Section 551.074 (Personnel Matters)

XIV. RECONVENE PUBLIC MEETING & TAKE ANY ACTION AS RESULT OF EXECUTIVE SESSION

Council did not reconvene in Executive Session following the close of the public meeting agenda.

XV. ADJOURNMENT

Mayor Pruitt adjourned the meeting at 7:15 p.m.

PASSED AND APPROVED BY THE CITY COUNCIL OF THE CITY OF ROCKWALL, TEXAS, THIS $\underline{17}^{th}$ DAY OF MAY, $\underline{2021}$.

<u>MAY</u> , <u>2021</u> .	
	KEVIN FOWLER, MAYOR
ATTEST:	
KRISTY COLE, CITY SECRETARY	



ROCKWALL CITY COUNCIL SPECIAL MEETING Monday, May 10, 2021 - 6:00 PM City Hall Council Chambers - 385 Goliad St., Rockwall, TX 75087

I. CALL PUBLIC MEETING TO ORDER

Mayor Pruitt called the meeting to order at 6:00 p.m. Present were Mayor Jim Pruitt, Mayor Pro Tem Kevin Fowler, and Council Members Dana Macalik, Bennie Daniels and Trace Johannesen. Also present were Interim City Manager, Mary Smith and Assistant City Manager, Joey Boyd. Councilmembers Anna Campbell and John Hohenshelt were not present at the meeting.

II. OPEN FORUM

Mayor Pruitt explained how Open Forum is conducted, asking if anyone would like to come forth and speak at this time. There being no one indicating such, he then closed Open Forum.

III. ACTION ITEMS

1 Discuss and consider approval of a resolution canvassing the returns of the May 1, 2021 General Election, and taken any action necessary.

City Secretary, Kristy Cole briefly addressed the Council and read the following "TOTAL" vote tallies for each candidate into the public record pertaining to the May 1, 2021 General Election:

MAYOR City of Rockwall

Vote For 1

тоти	NL /	Absentee Earl	y Voting E	lection Day
Kevin Fowler	3,478	21	2,301	1,156

COUNCIL PLACE-1 City of Rockwall

Vote For 1

то	TAL Ab	sentee Earl	y Voting El	ection Day
Bennie Daniels	3,288	21	2,174	1,093

COUNCIL PLACE-3 City of Rockwall

Vote For 1

	TOTAL	Absentee	Early Voting	Election Day
Priscylla Bento	590	9	424	157
Jerry Welch	567	4	375	188
Clarence L. Jorif	1,417	8	929	480
Dennis Lewis	950	1	635	314
Ron Smith	167	0	97	70

COUNCIL PLACE-5 City of Rockwall

Vote For 1

	TAL Ab	sentee Earl		ection Day
Dana K. Macalik	3,257	21	2,164	1,072

COUNCIL PLACE 6 City of Rockwall

Vote For 1

тот <i>л</i>	AL Absen	tee Early		ection Day
Anna Campbell	3,163	18	2,091	1,054

Ms. Cole indicated that, per City Charter, candidates receiving a 'plurality' of votes cast are declared the victors in contested races. Mayor Pro Tem Fowler moved to approve Resolution 21-07. Mayor Pruitt seconded the motion, which passed by a vote of five in favor with 2 being absent (Campbell and Hohenshelt). Mayor Pruitt handed out "Certificates of Election" to each declared winner and announced that the newly elected council members will be sworn into office at the May 17 regular city council meeting.

IV. ADJOURNMENT

Pruitt adjourned the meeting at 6:11 p.m.

PASSED AND APPROVED BY THE CITY COUNCIL OF THE CITY OF ROCKWALL, TEXAS, THIS 17th DAY OF MAY, 2021.

ATTEST:	KEVIN FOWLER, MAYOR
KRISTY COLE, CITY SECRETARY	



MEMORANDUM

TO:

City Council

FROM:

Joey Boyd, Assistant City Manager

DATE:

May 12, 2021

SUBJECT:

Oncor Electric Delivery Cost Recovery Factor Denial Resolution

The City is an electric utility customer of Oncor Electric Delivery Company LLC ("Oncor" or "Company"). The Oncor Cities Steering Committee ("OCSC") is a coalition of similarly situated cities served by Oncor that have joined together to efficiently and cost effectively review and respond to electric issues affecting rates charged in Oncor's service area in matters before the Public Utility Commission ("PUC" or "Commission") and the courts.

On April 8, 2021, Oncor Electric Delivery Company LLC ("Oncor" or "Company") filed an Application for Approval to Amend its Distribution Cost Recovery Factor ("DCRF") to Increase Distribution Rates with each of the cities in their service area. In the filing, the Company asserts that it is seeking an increase in total distribution revenue requirement by approximately \$97,826,277.

The resolution authorizes the City to join with the Steering Committee of Cities Served by Oncor ("OCSC") to evaluate the filing, determine whether the filing complies with law, and if lawful, to determine what further strategy, including settlement, to pursue.

Purpose of the Resolution:

The purpose of the Resolution is to deny the DCRF application proposed by Oncor.

Explanation of "Be It Resolved" Paragraphs:

- 1. This section authorizes the City to participate with OCSC as a party in the Company's DCRF filing, PUC Docket No. 51996.
- 2. This section authorizes the hiring of Lloyd Gosselink and consultants to review the filing, negotiate with the Company, and make recommendations to the City regarding reasonable rates. Additionally, it authorizes OCSC to direct any necessary

administrative proceedings or court litigation associated with an appeal of this application filed with the PUC.

- 3. This paragraph finds that the Company's application is unreasonable and should be denied.
 - 4. This section states that the Company's current rates shall not be changed.
- 5. The Company will reimburse Cities for their reasonable rate case expenses. Legal counsel and consultants approved by OCSC will submit monthly invoices that will be forwarded to Oncor for reimbursement.
- 6. This section recites that the Resolution was passed at a meeting that was open to the public and that the consideration of the Resolution was properly noticed.
- 7. This section provides that Oncor and counsel for OCSC will be notified of the City's action by sending a copy of the approved and signed Resolution to counsel.

CITY OF ROCKWALL

RESOLUTION NO. 21-07

A RESOLUTION OF THE CITY COUNCIL OF THE CITY OF ROCKWALL, TEXAS FINDING THAT ONCOR ELECTRIC DELIVERY COMPANY LLC'S APPLICATION FOR APPROVAL TO AMEND ITS DISTRIBUTION COST RECOVERY FACTOR TO INCREASE DISTRIBUTION RATES WITHIN THE CITY SHOULD BE DENIED: AUTHORIZING PARTICIPATION WITH AUTHORIZING THE HIRING OF LEGAL COUNSEL AND CONSULTING SERVICES; FINDING THAT THE CITY'S REASONABLE RATE CASE EXPENSES SHALL BE REIMBURSED BY THE COMPANY: FINDING THAT THE MEETING AT WHICH THIS RESOLUTION IS PASSED IS OPEN TO THE PUBLIC AS REQUIRED BY LAW: REQUIRING NOTICE OF THIS RESOLUTION TO THE COMPANY AND LEGAL COUNSEL; PROVIDING AN **EFFECTIVE DATE.**

WHEREAS, the City of Rockwall, Texas ("City") is an electric utility customer of Oncor Electric Delivery Company LLC ("Oncor" or "Company") with an interest in the rates and charges of Oncor; and

WHEREAS, the Steering Committee of Cities Served by Oncor ("OCSC") is a coalition of similarly situated cities served by Oncor that have joined together to efficiently and cost effectively review and respond to electric issues affecting rates charged in Oncor's service area in matters before the Public Utility Commission ("Commission") and the courts; and

WHEREAS, on or about April 8, 2021, Oncor filed with the Commission an Application for Approval to Amend its Distribution Cost Recovery Factor ("DCRF"), Commission Docket No. 51996, seeking to increase its total distribution revenue requirement by approximately \$97,826,277; and

WHEREAS, the City of Rockwall will cooperate with OCSC in coordinating their review of Oncor's DCRF filing with designated attorneys and consultants, prepare a common response, negotiate with the Company, and direct any necessary litigation, to resolve issues in the Company's filing; and

WHEREAS, all electric utility customers residing in the City will be impacted by this ratemaking proceeding if Oncor's Application is granted; and

WHEREAS, working with the OCSC to review the rates charged by Oncor allows members to accomplish more collectively than each city could do acting alone; and

WHEREAS, OCSC's members and attorneys recommend that members who have retained original jurisdiction over electric utility rates deny Oncor's DCRF.

NOW, THEREFORE, BE IT RESOLVED BY THE CITY COUNCIL OF THE CITY OF ROCKWALL, TEXAS:

SECTION 1. That the City is authorized to participate with OCSC in Commission Docket No. 51996.

<u>SECTION 2</u>. That, subject to the right to terminate employment at any time, the City of Rockwall hereby authorizes the hiring of the law firm of Lloyd Gosselink Rochelle & Townsend, P.C. and consultants to negotiate with the Company, make recommendations to the City regarding reasonable rates, and to direct any necessary administrative proceedings or court litigation associated with an appeal Oncor's DCRF application.

SECTION 3. That the rates proposed by Oncor to be recovered through its DCRF charged to customers located within the City limits should be denied.

SECTION 4. That the Company should continue to charge its existing rates to customers within the City.

<u>SECTION 5</u>. That the City's reasonable rate case expenses shall be reimbursed in full by Oncor within 30 days of the adoption of this Resolution, and within 30 days of presenting monthly bills to Oncor thereafter.

SECTION 6. That it is hereby officially found and determined that the meeting at which this Resolution is passed is open to the public as required by law and the public notice of the time, place, and purpose of said meeting was given as required.

<u>SECTION 7</u>. That a copy of this Resolution shall be sent to J. Michael Sherburne, Vice President – Regulatory, Oncor Electric Delivery Company LLC, 1616 Woodall Rodgers Freeway, Dallas, Texas 75202; to Tab R. Urbantke, Hunton Andrews Kurth LLP, 1445 Ross Avenue, Suite 3700, Dallas, Texas 7520; and to Thomas Brocato, General Counsel to OCSC, at Lloyd Gosselink Rochelle & Townsend, P.C., P.O. Box 1725, Austin, TX 78767-1725, or tbrocato@lglawfirm.com.

SECTION 8. That this resolution shall be in full force and effect from and after its passage, and it is accordingly so resolved.

PASSED AND APPROVED BY THE CITY COUNCIL OF THE CITY OF ROCKWALL, TEXAS THIS 15th day of MARCH, 2021.

TEXAS THIS <u>15th</u> day of <u>MARCH</u> , <u>2021.</u>		
	Kevin Fowler, Mayor	
ATTEST:		
Kristy Cole, City Secretary		



MEMORANDUM

TO: Mary Smith, Interim City Manager

CC: Honorable Mayor and City Council

FROM: Lea Ann Ewing, Purchasing Agent

DATE: May 17, 2021

SUBJECT: BID AWARD FOR THE INSTALLATION OF A PICKLEBALL COURT AND

PARKING LOT AT THE PARK AT HICKORY RIDGE

Attachments

Summary/Background Information

Approved at the April 5th City Council meeting was the location of the newest pickleball court and parking lot to be built at The Park at Hickory Ridge and the additional funding required for this new amenity. The total cost of the new court and parking lot is \$456,678.61 funded out of the Recreation Development Fund.

Following are trade and specialty item bids received for the new amenity:

- Surface/Nets by Master Systems Court (sole source) \$19,445
- Canopy by PlayWell Group (Buy Board purchasing coop contract) \$94,209.76
- Concrete court, drive, parking lot and sidewalk by Urban Infraconstruction (City of Rockwall Concrete pavement contract) \$187,482.85
- Lights by Musco and Nema 3 Electric (Buy Board purchasing coop contract) \$127,124
- Fence TBD estimated cost \$11,067
- Wind Slats by Pioneer Athletics (Buy Board purchasing coop contract) \$2,350
- Contingency \$15,000

As a member and participant in the Buy Board cooperative program, the City has met all formal bidding requirements pertaining to the purchase and install of the canopy, electric service, and lights.

Action Needed

For Council consideration is this Pickle Ball Court and Parking Lot construction project bid award to the above listed vendors for the respective dollar amounts and authorize the Interim City Manager to execute purchase orders and/or contracts for this project.



MEMORANDUM

TO: Mary Smith, Interim City Manager

CC: Honorable Mayor and City Council

FROM: Lea Ann Ewing, Purchasing Agent

DATE: May 17, 2021

SUBJECT: BID AWARD TO REPLACE TWO POLICE PURSUIT VEHICLES

Attachments

Summary/Background Information

Recently a 2012 model Police Patrol Tahoe and a 2015 Patrol Charger were involved in separate vehicle accidents. TML has examined these wrecked vehicles and declared both totaled. TML has paid the City \$8,488 for the Tahoe as settlement. We are waiting on the atfault driver's insurance to make a settlement offer on the Charger. Staff would like to replace both vehicles with new 2021 model pursuit Tahoe's including new equipment (safety lights, siren, graphics, push bumper, mounts and wiring for computer, audio/video system, radar and radio, prisoner seat, cage, window guards, storage vault, speakers, console and switch boxes). Total cost is \$118,800 less any current and future settlement offers.

A new 2021 model pursuit Tahoe meeting specifications will be available for purchase mid-June from Caldwell Country Chevrolet through the Buy Board purchasing cooperative contract #601-19. New equipment for these 2021 model Tahoe's would be purchased from Pursuit Safety using the City of Allen cooperative contract. As a member and participant in these cooperative programs, the City has met all formal bidding requirements pertaining to the purchase of these two new vehicles. Including the TML settlement there are not adequate funds in the Patrol vehicle budget to cover the cost of replacing the both totaled vehicles and equipment. Funding recommended is General Fund Reserves.

Action Needed

For Council consideration are the purchase of the two new Tahoe's \$74,800 and equipment \$44,000 out of General Fund Reserves less any settlement offers, the bid award to Caldwell Country Chevrolet and Pursuit Safety respectively, and authorizing the Interim City Manager to execute purchase orders.



MEMORANDUM

TO: Mary Smith, Interim City Manager

CC: Honorable Mayor and City Council

FROM: Amy Williams, P.E., Director of Public Works/City Engineer

DATE: May 17, 2021

SUBJECT: CONSTRUCTION CONTRACT FOR THE RIDGE ROAD WEST

RECONSTRUCTION PROJECT

Attachments
Location Map
Letter and Bid Tabulation

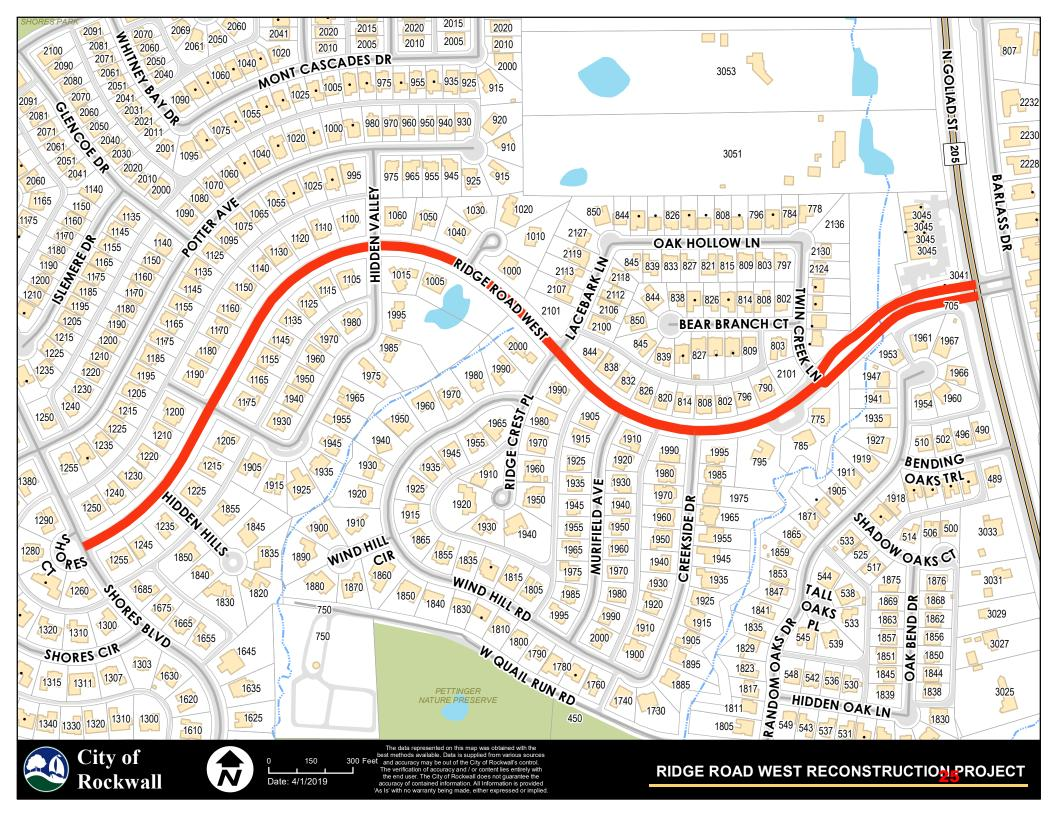
Summary/Background Information

The *Ridge Road West Reconstruction Project* is one of the roadway reconstruction projects in the 2018 Street Bond Program. The project, approximately 4,100 feet in length, will consist of roadway, sidewalk, and storm drainage improvements.

The City hired Dannenbaum Engineering Company – Dallas LLC to provide the engineering design and specifications for *Ridge Road West Reconstruction Project* Staff received eight (8) bids for these construction projects through the bidding process which opened up on April 28, 2021. The low bidder was DDM Construction Corporation with a bid of \$3,354,900.00. The engineering consultants have verified the references for DDM Construction Corporation and provided a letter of recommendation.

Staff requests the City Council consider approving the construction contract for the *Ridge Road West Reconstruction Project*, and authorize the Interim City Manager to execute a contract with DDM Construction Corporation in an amount of \$3,354,900.00. If approved, this will be paid for out of the *2018 Street Bond* funds.

Action Needed





3030 LBJ Freeway, Dallas, Texas 75234

To: Jeremy White, P.E.

CC:

From: Danny Everett, P.E.

Date: 5/6/2021

Re: Ridge Road West Bid Recommendation of Award

Mr. White,

The city of Rockwall Ridge Road West Paving Improvements projects bid opening was held in the City Council chambers on April 28, 2021. The project consisted of the reconstruction of Ridge Road West from Shores Blvd. to North Goliad St. (SH 205). The project had two alternates in the bid and will be evaluated by City staff.

Eight qualified bidders submitted bids for the project as outlined in the attached summary of bids. The Engineers Cost Estimate was \$3,553,362.93. The verified low base bid of \$3,096,086.00 was received from DDM Construction Corporation. DDM Construction Corporation was also the verified low bidder on alternate 1 and alternate 2 at \$3,235,487.00 and \$3,354,900.00 respectively.

DEC has verified references on DDM Construction Corporation and found them to be qualified to perform the work for the Ridge Road West Paving Improvements project. DEC therefore recommends the award of the contract to DDM Construction Corporation. Should you have any comments or questions regarding this recommendation please feel free to contact me. DEC looks forward to continuing to work with the City of Rockwall on the construction phase portion of this project.

Sincerely,

Danny Everett, P.E.

Daniano. Em, P.E.

DEC PROJECT NO. 5159-01 BID NO. TR2018-003 CITY OF ROCKWALL

BID OPENING DATE: APRIL 28, 2021

CHECKED BY: DANNY EVERETT, P.E.

	CHECKED BY: DANNY EVERETT, P.E.			BIDDER 1		BIDDER 2 BIDD		DDER 3	ВІ	DDER 4	В	IDDER 5	BIDDER 6		BIDDER 7		BIDDER 8						
								XIT Paving & Construction, Inc.		Ed Bell Construction Company		McMahon Contracting L.P.		Pavecon Public Works, LP		Tiseo Paving Co.		DDM Construction Corp.		Quality Excavation		Reliable Paving, Inc.	
Item No.	Item Description	Quantity	Unit	Unit Price	Item Cost	Unit Price	Item Cost	Unit Price	Item Cost	Unit Price	Item Cost	Unit Price	Item Cost	Unit Price	Item Cost	Unit Price	Item Cost	Unit Price	Item Cost				
BASE BID	- Schedule A - Demolition/Preparation/Controls																						
1	Mobilization (5% MAX)	1	LS	\$155,000.00	\$155,000.00	\$108,000.00	\$108,000.00	\$140,420.00	\$140,420.00	\$120,000.00	\$120,000.00	\$136,250.00	\$136,250.00	\$150,000.00	\$150,000.00	\$260,000.00	\$260,000.00	\$65,000.00	\$65,000.00				
2	Traffic Control Plan, Barricades, Signs & Related Devices	1	LS	\$250,000.00	\$250,000.00	\$300,000.00	\$300,000.00	\$106,225.28	\$106,225.28	\$302,428.66	\$302,428.66	\$35,500.00	\$35,500.00	\$170,000.00	\$170,000.00	\$197,881.00	\$197,881.00	\$425,000.00	\$425,000.00				
3	Project Sign	2	EA	\$550.00	\$1,100.00	\$400.00	\$800.00	\$478.43	\$956.86	\$505.44	\$1,010.88	\$550.00	\$1,100.00	\$500.00	\$1,000.00	\$700.00	\$1,400.00	\$550.00	\$1,100.00				
4	Prepraing ROW (including shrub removal)	1	LS	\$95000.00	\$95,000.00	\$200000.00	\$200,000.00	\$123258.54	\$123,258.54	\$85787.21	\$85,787.21	\$219000.00	\$219,000.00	\$20000.00	\$20,000.00	\$50000.00	\$50,000.00	\$100000.00	\$100,000.00				
5	Storm Water Pollution Prevention Plan & Erosion Control	1	LS	\$25000.00	\$25,000.00		\$40,000.00	\$25494.13	\$25,494.13	\$19770.66		\$22000.00					\$15,000.00		\$32,000.00				
6	Sawcut, Remove and dispose of Concrete Pavement (inc. curb) Driveway, Alley	20,199	SY	\$11.00	\$222,189.00	\$9.25	\$186,840.75	\$7.99	\$161,390.01	\$9.48	\$191,486.52	\$7.35	\$148,462.65	\$8.00	\$161,592.00	\$10.00	\$201,990.00	\$10.00	\$201,990.00				
7	Sawcut, Remove and dispose of Concrete Sidewalk Including HC Ramps	1,333	SY	\$9.00	\$11,997.00	\$15.00	\$19,995.00	\$7.88	\$10,504.04	\$10.62		\$8.55					\$14,663.00		\$19,995.00				
8	Remove Concrete Pavers and Slab (Sidewalks or	57	SY	\$20.00	\$1,140.00	\$25.00	\$1,425.00	\$12.65	\$721.05	\$10.42	·	\$18.00	\$1,026.00	*	\$1,140.00		\$741.00		\$513.00				
9	Removing Existing Fence	38	LF	\$15.00	\$570.00	\$40.00	\$1,520.00	\$17.70	\$672.60	\$21.74		\$28.00	\$1,064.00				\$646.00	\$38.00	\$1,444.00				
10	Remove, Furnish and Reinstall Mailboxes (Post Stlye)	10	EA	\$200.00	\$2,000.00	\$250.00	\$2,500.00	\$206.50	\$2,065.00	\$233.70		\$300.00	\$3,000.00				\$2,000.00		\$3,150.00				
11	Remove , Finish and Reinstall Mailboxes (Brick or Stone Style)	32	EA	\$1000.00	\$32,000.00	\$1600.00	\$51,200.00	\$1693.30	\$54,185.60	\$1711.96	\$54,782.72	\$1600.00	\$51,200.00	\$1600.00	\$51,200.00	\$1500.00	\$48,000.00	\$1200.00	\$38,400.00				
12	Remove and Dispose of Trees (10" or Smaller)	10	EA	\$320.00	\$3,200.00	\$500.00	\$5,000.00	\$545.25	\$5,452.50	\$320.65	\$3,206.50	\$495.00	\$4,950.00	\$400.00	\$4,000.00	\$350.00	\$3,500.00	\$500.00	\$5,000.00				
13	Remove and Dispose of Trees (11" to 19")	1	EA	\$880.00	\$880.00	\$1000.00	\$1,000.00	\$1234.78	\$1,234.78	\$864.13	\$864.13	\$1300.00	\$1,300.00	\$1000.00	\$1,000.00	\$945.00	\$945.00	\$1100.00	\$1,100.00				
14	Unclassified Street Excavation	5,934	CY	\$22.00	\$130,548.00	\$15.00	\$89,010.00	\$23.41	\$138,914.94	\$27.77	\$164,787.18	\$19.15	\$113,636.10	\$23.00	\$136,482.00	\$22.00	\$130,548.00	\$38.00	\$225,492.00				
15	Embankment (TY C)	174	CY	\$30.00	\$5,220.00	\$10.00	\$1,740.00	\$58.40	\$10,161.60	\$81.23	\$14,134.02	\$45.00	\$7,830.00	\$28.00	\$4,872.00	\$42.00	\$7,308.00	\$31.00	\$5,394.00				
TOTAL	BASE BID -Schedule A- Demolition/Preparation/Controls	TOTAL:			\$935,844.00		\$1,009,030.75		\$781,656.93		\$976,172.00		\$757,715.90		\$746,935.00		\$934,622.00		\$1,125,578.00				
BASE BID	- Schedule B - Paving				·	·							·				·		<u>.</u>				
16	Small Sign Assembly	18	EA	\$400.00	\$7,200.00	\$500.00	\$9,000.00	\$531.00	\$9,558.00	\$489.13	\$8,804.34	\$500.00	\$9,000.00	\$450.00	\$8,100.00		\$7,560.00	\$1450.00	\$26,100.00				
17	6" Thick Lime Stabilized Subgrade (40#/SY)	21,504	SY	\$5.00	\$107,520.00	\$2.50	\$53,760.00	\$4.17	\$89,671.68	\$6.50	\$139,776.00	\$5.00	\$107,520.00	\$5.00	\$107,520.00		\$161,280.00	\$7.00	\$150,528.00				
18	Lime for Subgrade Stabilization	516	TONS	\$200.00	\$103,200.00	\$190.00	\$98,040.00	\$189.98	\$98,029.68	\$185.20	\$95,563.20	\$198.00	\$102,168.00	\$220.00	\$113,520.00		\$105,264.00	\$200.00	\$103,200.00				
19	8" Thick Reinf. Concrete Pavement (Inc. curb)	20,677	SY	\$62.00	\$1,281,974.00	\$67.00	\$1,385,359.00	\$57.60	\$1,190,995.20	\$69.47	\$1,436,431.19	\$61.20	\$1,265,432.40	\$54.00	\$1,116,558.00		\$1,468,067.00	\$72.00	\$1,488,744.00				
20	6" Thick Reinf. Concrete Driveway Reinforced Concrete Sidewalk (4" Thick)	500 4,367	SY SY	\$70.00 \$58.00	\$35,000.00 \$253,286.00	\$100.00 \$75.00	\$50,000.00 \$327,525.00	\$63.49 \$64.29	\$31,745.00 \$280,754.43	\$76.09 \$57.23	\$38,045.00 \$249,923.41	\$54.95 \$47.55	\$27,475.00 \$207,650.85	\$76.00 \$59.00	\$38,000.00 \$257,653.00	\$74.00 \$50.00	\$37,000.00 \$218,350.00	\$95.00 \$60.00	\$47,500.00 \$262,020.00				
21	Reinforced Concrete Sidewalk with Retaining Wall	56	SY	\$300.00	\$16,800.00	\$250.00	\$14,000.00	\$135.70	\$7,599.20	\$125.00		\$22.60					\$4,704.00		\$6,328.00				
23	Barrier Free Ramp - Directional Curb Ramp	28	EA	\$1500.00	\$42,000.00	\$3000.00	\$84,000.00	\$2478.00	\$69,384.00	\$2282.61	\$63,913.08	\$1980.00	\$55,440.00	\$1550.00	\$43,400.00	\$1770.00	\$49,560.00	\$2700.00	\$75,600.00				
24	Furnish and Install Wrought Iron Fence	203	LF	\$95.00	\$19,285.00	\$100.00	\$20,300.00	\$101.19	\$20,541.57	\$118.48	\$24,051.44	\$50.00	\$10,150.00	\$98.00	\$19,894.00	\$100.00	\$20,300.00	\$136.00	\$27,608.00				
25	Concrete Mowstrip	30	SF	\$40.00	\$1,200.00	\$50.00	\$1,500.00	\$35.40	\$1,062.00	\$32.61	\$978.30	\$55.00	\$1,650.00	\$45.00	\$1,350.00	\$33.00	\$990.00	\$97.00	\$2,910.00				
26	Sidewalk w/ Retaining Wall (Fill)	173	SF	\$167.00	\$28,891.00	\$250.00	\$43,250.00	\$35.40	\$6,124.20	\$32.61	\$5,641.53	\$15.00	\$2,595.00	\$300.00	\$51,900.00	\$310.00	\$53,630.00	\$97.00	\$16,781.00				
27	Standard Concrete Pavement Leadwalk inc. Stairs (3" to 5" Match Existing)	75	SY	\$95.00	\$7,125.00	\$90.00	\$6,750.00	\$106.20	\$7,965.00	\$97.83	\$7,337.25	\$101.00	\$7,575.00	\$92.00	\$6,900.00	\$78.00	\$5,850.00		\$15,375.00				
28	Special Finish Leadwalk Pavement (3" to 5" Match Existing)	2	SY	\$250.00	\$500.00	·	\$1,500.00	\$141.60	\$283.20	\$130.44	·	\$134.00		·	·		\$912.00		\$2,600.00				
29	Special Finish Driveways (4" to 6" Match Existing)	26	SY	\$95.00	\$2,470.00		\$9,750.00	\$141.60	\$3,681.60	\$130.43		\$134.00					\$3,432.00		\$2,340.00				
30	Block Sod (match existing sod type)	3,430	SY	\$10.00	\$34,300.00	\$6.00	\$20,580.00	\$6.89	\$23,632.70	\$7.12		\$12.65	\$43,389.50				\$41,160.00	\$7.00	\$24,010.00				
31	Relocate Bollards	4	EA	\$500.00	\$2,000.00	\$500.00	\$2,000.00	\$118.00	\$472.00	\$1195.65		\$2200.00	\$8,800.00	\$400.00	\$1,600.00	1	\$8,000.00		\$1,200.00				
32	Reflective Pavement Marking TY I (W) 12" (SLD)(100MIL)	80	LF	\$11.00	\$880.00		\$640.00	\$11.80	\$944.00	\$10.87		\$11.00	·		·		\$880.00	·	\$2,000.00				
33	Reflective Pavement Marking TY I (W) 24" (SLD)(100MIL)	24	LF	\$35.00	\$840.00	·	\$360.00	\$35.40	\$849.60	\$32.61		\$33.00	·				\$888.00	·					
TOTAL	BASE BID - Schedule B - Paving	TOTAL:			\$1,944,471.00		\$2,128,314.00		\$1,843,293.06		\$2,111,973.24		\$1,855,535.35		\$1,803,942.00		\$2,187,827.00		\$2,256,044.00				

DEC PROJECT NO. 5159-01
BID NO. TR2018-003
CITY OF ROCKWALL
BID OPENING DATE: APRIL 28, 2021
CHECKED BY: DANNY EVERETT, P.E.

·				BIDI	DER 1	BI	DDER 2	BII	DDER 3	ВІ	DDER 4	В	IDDER 5	ВІ	DDER 6	BID	DDER 7	ВІГ	DDER 8		
						XIT Paving & Co	XIT Paving & Construction, Inc.		Ed Bell Construction Company		McMahon Contracting L.P.		Pavecon Public Works, LP		Tiseo Paving Co.		DDM Construction Corp.		Excavation	Reliable	Paving, Inc.
Item No.	Item Description	Quantity	Unit	Unit Price	Item Cost	Unit Price	Item Cost	Unit Price	Item Cost	Unit Price	Item Cost	Unit Price	Item Cost	Unit Price	Item Cost	Unit Price	Item Cost	Unit Price	Item Cost		
BASE BIE	- Schedule A - Demolition/Preparation/Controls																				
Item No.	Item Description	Quantity	Unit	Unit Price	Item Cost	Unit Price	Item Cost	Unit Price	Item Cost	Unit Price	Item Cost	Unit Price	Item Cost	Unit Price	Item Cost	Unit Price	Item Cost	Unit Price	Item Cost		
BASE BID) - Schedule C - Water																				
34	Adjust Existing Water Valve	11	EA	\$360.00	\$3,960.00	\$800.00	\$8,800.00	\$381.83	\$4,200.13	\$810.00	\$8,910.00	\$315.00	\$3,465.00	\$500.00	\$5,500.00	\$357.00	\$3,927.00	\$380.00	\$4,180.00		
35	Relocate Water Meters and can to behind proposed sidewalk	31	EA	\$445.00	\$13,795.00	\$900.00	\$27,900.00	\$418.94	\$12,987.14	\$864.00	\$26,784.00	\$660.00	\$20,460.00	\$800.00	\$24,800.00	\$992.00	\$30,752.00	\$475.00	\$14,725.00		
36	Relocate Fire Hydrant	2	EA	\$3300.00	\$6,600.00	\$2000.00	\$4,000.00	\$832.67	\$1,665.34	\$1728.00	\$3,456.00	\$4300.00	\$8,600.00	\$1200.00	\$2,400.00	\$2560.00	\$5,120.00	\$3600.00	\$7,200.00		
37	Furnish and Install Fire Hydrant and valve with tapping sleeve	5	EA	\$8300.00	\$41,500.00	\$8500.00	\$42,500.00	\$5444.17	\$27,220.85	\$8542.80	\$42,714.00	\$9300.00	\$46,500.00	\$7000.00	\$35,000.00	\$9330.00	\$46,650.00	\$9000.00	\$45,000.00		
38	6-inch water line relocation around proposed storm inlets and pipe	1	EA	\$7200.00	\$7,200.00	\$7000.00	\$7,000.00	\$2276.10	\$2,276.10	\$7020.00	\$7,020.00	\$9000.00	\$9,000.00	\$4400.00	\$4,400.00	\$6180.00	\$6,180.00	\$7700.00	\$7,700.00		
39	8-inch water line relocation around proposed storm inlets and pipe	3	EA	\$7600.00	\$22,800.00	\$8000.00	\$24,000.00	\$2528.54	\$7,585.62	\$8100.00	\$24,300.00	\$6160.00	\$18,480.00	\$5300.00	\$15,900.00	\$9100.00	\$27,300.00	\$8200.00	\$24,600.00		
TOTAL	BASE BID - Schedule C - Water	TOTAL:			\$95,855.00		\$114,200.00		\$55,935.18		\$113,184.00		\$106,505.00		\$88,000.00		\$119,929.00		\$103,405.00		
				•						•	•		•	•	•						
Item No.	Item Description	Quantity	Unit	Unit Price	Item Cost	Unit Price	Item Cost	Unit Price	Item Cost	Unit Price	Item Cost	Unit Price	Item Cost	Unit Price	Item Cost	Unit Price	Item Cost	Unit Price	Item Cost		
BASE BID) - Schedule D- Wastewater																				
40	Adjust Exist Sanitary Sewer Manhole	8	EA	\$1600.00	\$12,800.00	\$900.00	\$7,200.00	\$447.92	\$3,583.36	\$918.00	\$7,344.00	\$2100.00	\$16,800.00	\$600.00	\$4,800.00	\$3550.00	\$28,400.00	\$1800.00	\$14,400.00		
41	Adjust Sanitary Sewer Cleanout	6	EA	\$1100.00	\$6,600.00	\$400.00	\$2,400.00	\$448.02	\$2,688.12	\$394.20	\$2,365.20	\$900.00	\$5,400.00	\$400.00	\$2,400.00	\$2020.00	\$12,120.00	\$1200.00	\$7,200.00		
TOTAL	BASE BID - Schedule D- Wastewater	TOTAL:			\$19,400.00		\$9,600.00		\$6,271.48		\$9,709.20		\$22,200.00		\$7,200.00	<u>ار</u>	\$40,520.00	, ,	\$21,600.00		

DEC PROJECT NO. 5159-01 BID NO. TR2018-003

CITY OF ROCKWALL

BID OPENING DATE: APRIL 28, 2021

CHECKED BY: DANNY EVERETT, P.E.

CHECKED BY: DANNY EVERETT, P.E.			BIDDER 1		BIDDER 2		BIDDER 3		BIDDER 4		BIDDER 5		BIDDER 6		BIDDER 7		BIDDER 8		
			XIT Paving & Construction, Inc.		Ed Bell Construction Company		McMahon Contracting L.P.		Pavecon Public Works, LP		Tiseo Paving Co.		DDM Construction Corp.		Quality Excavation		Reliable Paving, Inc.		
Item No.	Quantity	Unit	Unit Price	Item Cost	Unit Price	Item Cost	Unit Price	Item Cost	Unit Price	Item Cost	Unit Price	Item Cost	Unit Price	Item Cost	Unit Price	Item Cost	Unit Price	Item Cost	
BASE BID - Schedule A - Demolition/Preparation/Controls																			
Item No.	Quantity	Unit	Unit Price	Item Cost	Unit Price	Item Cost	Unit Price	Item Cost	Unit Price	Item Cost	Unit Price	Item Cost	Unit Price	Item Cost	Unit Price	Item Cost	Unit Price	Item Cost	
BASE BID - Schedule E-Drainage																			
Furnish and Install 18" RCP (CL III) including embedment	314	LF	\$211.00	\$66,254.00	\$82.00	\$25,748.00	\$70.00	\$21,980.00	\$88.56	\$27,807.84	\$116.60	\$36,612.40	\$100.00	\$31,400.00	\$125.00	\$39,250.00	\$225.00	\$70,650.0	
Furnish and Install 24" RCP (CL III) including embedment	109	LF	\$250.00	\$27,250.00	\$164.00	\$17,876.00	\$95.89	\$10,452.01	\$135.00	\$14,715.00	\$145.20	\$15,826.80	\$115.00	\$12,535.00	\$130.00	\$14,170.00	\$270.00	\$29,430.0	
44 Furnish and Install Storm Water Manhole 5x5	3	EA	\$6400.00	\$19,200.00	\$7500.00	\$22,500.00	\$6844.00	\$20,532.00	\$7560.00	\$22,680.00	\$7810.00	\$23,430.00	\$5800.00	\$17,400.00	\$7380.00	\$22,140.00	\$11000.00	\$33,000.0	
45 Furnish and Install Standard Curb Inlet (10')	11	EA	\$5300.00	\$58,300.00	\$6000.00	\$66,000.00	\$5664.00	\$62,304.00	\$5940.00	\$65,340.00	\$8140.00	\$89,540.00	\$5800.00	\$63,800.00	\$6310.00	\$69,410.00	\$6900.00	\$75,900.0	
46 Furnish and Install Standard Curb Inlet (15')	1	EA	\$7200.00	\$7,200.00	\$8000.00	\$8,000.00	\$7670.00	\$7,670.00	\$8100.00	\$8,100.00	\$10500.00	\$10,500.00	\$8500.00	\$8,500.00	\$7945.00	\$7,945.00	\$9300.00	\$9,300.0	
47 Furnish and Install Standard Curb Inlet (20')	3	EA	\$9000.00	\$27,000.00	\$11500.00	\$34,500.00	\$9558.00	\$28,674.00	\$11340.00	\$34,020.00	\$11800.00	\$35,400.00	\$8700.00	\$26,100.00	\$8500.00	\$25,500.00	\$11000.00	\$33,000.0	
48 4 IN PVC Underdrain Pipe Inc Embedment	59	LF	\$96.00	\$5,664.00	\$85.00	\$5,015.00	\$88.99	\$5,250.41	\$86.40	\$5,097.60	\$47.50	\$2,802.50	\$50.00	\$2,950.00	\$31.00	\$1,829.00	\$100.00	\$5,900.0	
49 6 IN PVC Underdrain Pipe Inc Embedment	8	LF	\$83.00	\$664.00	\$90.00	\$720.00	\$133.52	\$1,068.16	\$91.80	\$734.40	\$70.00	\$560.00	\$68.00	\$544.00	\$66.00	\$528.00		\$720.0	
50 6IN PERFORATED PVC Underdrain Pipe (ASTM F758) Inc Embedment	737	LF	\$69.00	\$50,853.00	\$105.00	\$77,385.00	\$65.83	\$48,516.71	\$103.68	\$76,412.16	\$51.80	\$38,176.60	\$40.00	\$29,480.00	\$37.00	\$27,269.00	\$75.00	\$55,275.0	
51 Clean Existing Culverts and Storm Pipe	1	LS	\$6100.00	\$6,100.00	\$10000.00	\$10,000.00	\$17102.22	\$17,102.22	\$9180.00	\$9,180.00	\$22000.00	\$22,000.00	\$3400.00	\$3,400.00	\$5900.00	\$5,900.00	\$6500.00	\$6,500.0	
52 CL B CONC (MISC) CONC Encasement	13	CY	\$330.00	\$4,290.00	\$400.00	\$5,200.00	\$240.05	\$3,120.65	\$324.00	\$4,212.00	\$175.00	\$2,275.00	\$300.00	\$3,900.00	\$258.00	\$3,354.00	\$350.00	\$4,550.0	
TOTAL: BASE BID - Schedule E-Drainage	TOTAL:			\$272,775.00		\$272,944.00		\$226,670.16		\$268,299.00		\$277,123.30		\$200,009.00)	\$217,295.00		\$324,225.0	
		L																	
Item No. Item Description	Quantity	Unit	Unit Price	Item Cost	Unit Price	Item Cost	Unit Price	Item Cost	Unit Price	Item Cost	Unit Price	Item Cost	Unit Price	Item Cost	Unit Price	Item Cost	Unit Price	Item Cost	
BASE BID - Schedule F-Contingency																			
Construction Contingency (See ** Note on Bid Summary Sheet)	1	LS	\$250000.00	\$250,000.00	\$250000.00	\$250,000.00	\$250000.00	\$250,000.00	\$250000.00	\$250,000.00	\$250000.00	\$250,000.00	\$250000.00	\$250,000.00	\$250000.00	\$250,000.00	\$250000.00	\$250,000.0	
TOTAL BASE BID - Schedule F-Contingency	TOTAL:			\$250,000.00		\$250,000.00		\$250,000.00		\$250,000.00		\$250,000.00		\$250,000.00)	\$250,000.00)	\$250,000.0	
	1																		
ltem No. Item Description	Quantity	Unit	Unit Price	Item Cost	Unit Price	Item Cost	Unit Price	Item Cost	Unit Price	Item Cost	Unit Price	Item Cost	Unit Price	Item Cost	Unit Price	Item Cost	Unit Price	Item Cost	
BASE BID - ALTERNATE #1 BID			4	4		4		4	4		4		4	4			4	4	
54 6" Thick Flex Base (Compact in Place)	21,504	SY	\$19.00	\$408,576.00	\$10.00	\$215,040.00	\$11.26	\$242,135.04	\$20.28	\$436,101.12	\$16.00	\$344,064.00	\$12.00	\$258,048.00	\$19.80	\$425,779.20		\$322,560.0	
55 Additional Unclassified Street Excavation	3,591	CY	\$22.00	\$79,002.00	\$15.00	\$53,865.00	\$23.40	\$84,029.40	\$27.77	\$99,722.07	\$19.15	\$68,767.65		\$82,593.00	\$22.75	\$81,695.25	\$37.00	\$132,867.0	
56 6" Lime Treated Subgrade	-21,504	SY	\$5.00	-\$107,520.00	\$2.50	-\$53,760.00	\$4.17	-\$89,671.68	\$6.50	-\$139,776.00	\$5.00	-\$107,520.00		-\$107,520.00	· ·	-\$161,280.00		-\$150,528.0	
57 Hydrated Lime TOTAL: BASE BID - ALTERNATE #1 BID	-426	TONS	\$200.00	-\$85,200.00 \$294,858.00	\$190.00	-\$80,940.00 \$134,205.00	\$189.98	-\$80,931.48 \$155,561.28	\$185.20	-\$78,895.20 \$317,151.99	\$198.00	-\$84,348.00 \$220,963.65		-\$93,720.00 \$139,401.0 0		-\$86,904.00 \$259,290.4 5		-\$85,200.0 \$219,699.0	
TOTAL: BASE BID - ALTERNATE #1 BID		1		3234,838.00		\$134,203.00		\$133,301.28		3317,131.33		3220,303.03		\$139,401.00		3233,230.43		3213,033.0	
Item No.	Quantity	Unit	Unit Price	Item Cost	Unit Price	Item Cost	Unit Price	Item Cost	Unit Price	Item Cost	Unit Price	Item Cost	Unit Price	Item Cost	Unit Price	Item Cost	Unit Price	Item Cost	
BASE BID - ALTERNATE #2 BID																			
59 10" Thick Flex Base (Compact in Place)	21,504	SY	\$28.00	\$602,112.00	\$17.50	\$376,320.00	\$17.20	\$369,868.80	\$26.49	\$569,640.96	\$18.50	\$397,824.00	\$15.00	\$322,560.00	\$24.65	\$530,073.60	\$24.00	\$516,096.0	
60 Additional Unclassified Street Excavation	5,978	CY	\$22.00	\$131,516.00	\$15.00	\$89,670.00	\$23.40	\$139,885.20	\$27.77	\$166,009.06	\$19.15	\$114,478.70	\$23.00	\$137,494.00	\$22.75	\$135,999.50	\$37.00	\$221,186.0	
61 6" Lime Treated Subgrade	-21,504	SY	\$5.00	-\$107,520.00	\$2.50	-\$53,760.00	\$4.17	-\$89,671.68	\$6.50	-\$139,776.00	\$5.00	-\$107,520.00	\$5.00	-\$107,520.00	\$7.50	-\$161,280.00	\$7.00	-\$150,528.0	
62 Hydrated Lime	-426	TONS	\$200.00	-\$85,200.00	\$190.00	-\$80,940.00	\$189.98	-\$80,931.48	\$185.20	-\$78,895.20	\$198.00	-\$84,348.00	\$220.00	-\$93,720.00	\$204.00	-\$86,904.00	\$200.00	-\$85,200.0	
TOTAL: BASE BID - ALTERNATE #2 BID				\$540,908.00		\$331,290.00		\$339,150.84		\$516,978.82		\$320,434.70		\$258,814.00		\$417,889.10		\$501,554.0	
	•		XIT Paving & Co	Construction, Inc. Ed Bell Construction Company		McMahon Contracting L.P.		Pavecon Public Works, LP		Tiseo Paving Co.		DDM Construction Corp.		Quality Excavation		Reliable Paving, Inc.			
BASE BID -Schedule A- Demolition/Preparation/Controls	1	LS		\$ 935,844.00		\$ 1,009,030.75		\$ 781,656.93		\$ 976,172.00		\$ 757,715.90		\$ 746,935.00		\$ 934,622.00		\$ 1,125,578.00	
BASE BID - Schedule B - Paving	1	LS		\$ 1,944,471.00		\$ 2,128,314.00		\$ 1,843,293.06		\$ 2,111,973.24		\$ 1,855,535.35		\$ 1,803,942.00		\$ 2,187,827.00		\$ 2,256,044.00	
BASE BID - Schedule C - Water	1	LS		\$ 95,855.00		\$ 114,200.00		\$ 55,935.18		\$ 113,184.00		\$ 106,505.00		\$ 88,000.00		\$ 119,929.00		\$ 103,405.00	

DEC PROJECT NO. 5159-01 BID NO. TR2018-003 CITY OF ROCKWALL

BID OPENING DATE: APRIL 28, 2021 CHECKED BY: DANNY EVERETT, P.E.

	CHECKED BY. DANNY EVERETT, F.E.																				
				BII	BIDDER 1		BII	BIDDER 2		BIDDER 3		BIDDER 4		BIDDER 5		BIDDER 6		BIDDER 7		BIDDER 8	
				XIT Paving & Construction, Inc.			Ed Bell Construction Company		any	McMahon Contracting L.P.		Pavecon Public Works, LP		Tiseo Paving Co.		DDM Construction Corp.		Quality Excavation		Reliable Paving, Inc.	
Item No	Item Description	Quantity	Unit	Unit Price	Item C	Cost	Unit Price	Item Cost		Unit Price	Item Cost	Unit Price	Item Cost	Unit Price	Item Cost	Unit Price	Item Cost	Unit Price	Item Cost	Unit Price	Item Cost
BASE BID - Schedule A - Demolition/Preparation/Controls																					
	BASE BID - Schedule D- Wastewater	1	LS		\$ 1	19,400.00		\$ 9,60	0.00		\$ 6,271.48		\$ 9,709.20		\$ 22,200.00		\$ 7,200.00		\$ 40,520.00		\$ 21,600.00
	BASE BID - Schedule E-Drainage	1	LS		\$ 27	72,775.00		\$ 272,94	14.00		\$ 226,670.16		\$ 268,299.00		\$ 277,123.30		\$ 200,009.00		\$ 217,295.00		\$ 324,225.00
	BASE BID - Schedule F-Contingency	1	LS		\$ 25	50,000.00		\$ 250,00	00.00		\$ 250,000.00		\$ 250,000.00		\$ 250,000.00		\$ 250,000.00		\$ 250,000.00		\$ 250,000.00
TOTAL BASE BID			*	\$3,51	18,345.00		\$3,784,0	88.75		\$3,163,826.81		\$3,729,337.44		\$3,269,079.55		\$3,096,086.00	,	\$3,750,193.00	,	\$4,080,852.00	
	BASE BID - ALTERNATE #1 BID	1	LS		\$ 29	94,858.00		\$ 134,20	5.00		\$ 155,561.28		\$ 317,151.99		\$ 220,963.65		\$ 139,401.00		\$ 259,290.45		\$ 219,699.00
TOTAL BASE BID + ALERNATE #1 BID				\$3,81	13,203.00		\$3,918,2	93.75		\$3,319,388.09		\$4,046,489.43		\$3,490,043.20		\$3,235,487.00	j	\$4,009,483.45		\$4,300,551.00	
	BASE BID - ALTERNATE #2 BID	1	LS		\$ 54	10,908.00		\$ 331,29	00.00		\$ 339,150.84		\$ 516,978.82		\$ 320,434.70		\$ 258,814.00		\$ 417,889.10		\$ 501,554.00
TOTAL BASE BID + ALERNATE #2 BID				\$4,05	59,253.00		\$4,115,3	78.75		\$3,502,977.65		\$4,246,316.26		\$3,589,514.25		\$3,354,900.00	j l	\$4,168,082.10		\$4,582,406.00	
	Total Mobilization				\$155,000.0	00		\$108,000.00		9	\$140,420.00		\$120,000.00		\$136,250.00		\$150,000.00		\$260,000.00		\$65,000.00
Mobilization as a Percentage			4.4%		2.9%			4.4%		3.2%		4.2%		4.8%		6.9%		1.6%			



MEMORANDUM

TO: Mary Smith, Interim City Manager

CC: Honorable Mayor and City Council

FROM: Amy Williams, P.E., Director of Public Works/City Engineer

DATE: May 17, 2021

SUBJECT: CONSTRUCTION MATERIALS TESTING FOR THE RIDGE ROAD WEST

RECONSTRUCTION PROJECT

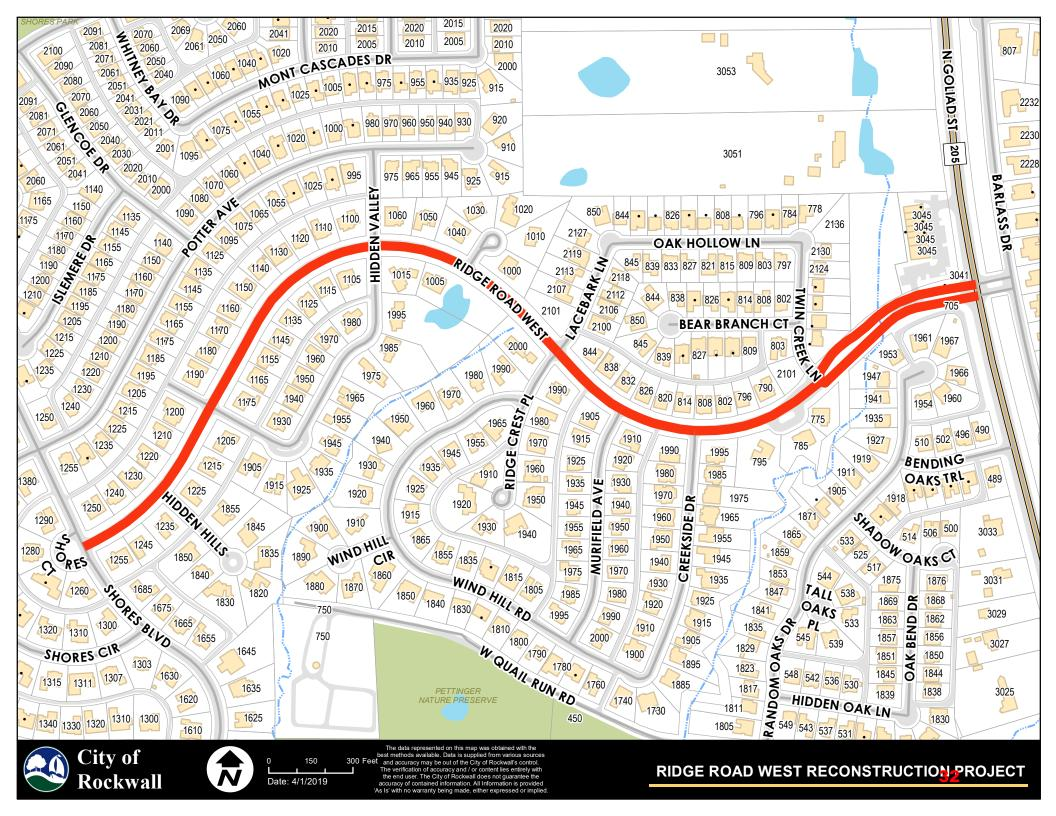
Attachments
Location Map
Contract

Summary/Background Information

City's Engineering Standards of Design and Construction Manual requires that construction material testing occur on all projects constructed by the City. Proper material testing ensures that City projects are constructed with materials that meet the City's standards, and which have the potential to reduce future maintenance and operational expenses after the construction is complete.

Staff requests that the City Council consider approving the construction materials testing contract for *Ridge Road West Reconstruction Project* and authorize the Interim City Manager to execute a contract with ESC Southwest, LLP in the amount of \$62,590.00. If approved, this will be paid out of the *2018 Street Bond Funds*.

Action Needed







ECS Southwest, LLP

ESTIMATED COST PROPOSAL FOR CONSTRUCTION MATERIALS ENGINEERING & TESTING SERVICES

Ridge Road West

Rockwall, Texas

ECS Proposal Number 19:10826-CP

ECS Southwest, LLP 3033 Kellway Drive, Suite 110 Carrollton, TX 75006 P: 972-392-3222

May 6, 2021



TX Registered Engineering Firm F-8461

May 6, 2021

Jeremy M. White, P.E., CFM Civil Engineer Public Works - Engineering Division City of Rockwall 385 S. Goliad Rockwall, TX 75087

ECS Proposal No. 19:10826-CP

Reference: **Proposal for Construction Materials Engineering and Testing Services**

> **Ridge Road West** Rockwall, Texas

Dear Mr. White:

We are pleased to submit our unit fee proposal for Construction Materials Engineering and Testing (CMT) Services for this project. Based upon our extensive experience with local construction means and methods, quality assurance, quality control, and building construction in multiple markets in Texas, we can offer an unparalleled combination of service and value to your project. We have been providing CMT services along with geotechnical engineering and environmental services in the Dallas / Fort Worth metroplex since 2000.

Our staff of professional engineers and certified technicians will provide responsive and professional services to your project team. In addition, our paperless field reporting system will transmit to you and the project team our Project Principal reviewed testing and inspection reports within 24 to 48 hours of when our actual observation / testing services are performed.

Our local North Texas operation benefits from having nationally accredited in-house geotechnical and construction materials testing laboratories. Our concrete laboratory performs compressive strength testing of concrete and masonry materials. Our soils laboratory performs soil tests including Proctors (moisture/density relationship) tests, Classifications, and California Bearing Ratios among others.

If you have any questions or comments regarding our proposal, please do not hesitate to contact us. We thank you for the opportunity to submit our proposal and look forward to the possibility of helping you on this project.

Respectfully,

ECS Southwest, LLP

Nima Latifi, Ph.D., PMP

Materials Testing Department Manager

NLatifil@ecslimited.com

Vincent Elizarde, P.E. **Principal Engineer**

VElizarde@ecslimited.com

PROJECT INFORMATION / OVERVIEW

Based upon previous project experience and the expected project work the proposed construction will consist of the following generalized components as they pertain to our construction materials engineering and testing services:

Project Location: Ridge Road West. Rockwall, TX

Project Description: 21,000 SY of pavement, 4500 SY of sidewalk, 900 LF of storm sewer improvements. The project also includes driveway, lead walk and alley approach replacement

- Below-grade utility improvement excavation backfill.
- Utility structure concrete sampling and testing.
- Driveway and Roadway Pavement subgrade soil proof rolling and/or testing (as needed).
- Roadway Pavement Lime-stabilized subgrade observation, sampling, and testing
- Driveway and Roadway Pavement concrete sampling and testing.
- Sidewalk subgrade compaction and testing.
- Sidewalk concrete sampling and testing.

SCOPE OF SERVICES

Our construction materials engineering and testing services scope is limited to our providing periodic testing and/or observations for the construction of the above-noted structures and features of this project. We anticipate that the project general contractor or their city representative (inspector) will be scheduling our services on an on-call, asneeded basis.

Unless otherwise directed by the client, items such as *service cancellations while our staff is in transit to the project site or once at the project site, onsite delays and standby time, and failed tests* are not factored into our scope.

We agree to provide an engineering technician(s) or an engineer, as scheduled (see above), to perform our construction materials observation, sampling, and testing services as noted in the following sections. To most effectively service the client and facilitate the construction process and schedule, we request that our services be scheduled a minimum 24-hours in advance. We anticipate the following services for this project:

Earthwork

Perform as-scheduled earthwork (soils) observation, sampling, and testing services including:

- 1. Obtain (pick up) soil samples and perform laboratory soil tests generally including moisture/density relationship (Standard Proctor) tests, soil classification tests (Atterberg Limits and percent finer than the no. 200 sieve) for each requested soil-type. Additional soil testing may be required depending on project-specific requirements.
- 2. Observe proof-rolling of prepared subgrade areas.
- 3. Observe placement and compaction of backfill materials (as scheduled).
- 4. Observe mixing and compaction of pavement base lime-stabilized soils.
- 5. Perform in-place moisture/density tests on placed and compacted soils and prepared subgrades.
- 6. As-requested, periodically observe excavation operations to document removal of unsuitable materials including but not limited to deleterious materials, trash, debris, frozen soil, or stones.

35**EC**S

ECS Southwest, LLP • 3033 Kellway Drive, Suite 110, Carrollton, TX 75006 • T: 972-396-3222

Proposal No: 19:10826-CP

Reinforcing Steel & Cast-In-Place Concrete Structures

Perform as-scheduled observation, sampling, and testing services for concrete placement events including:

- 1. Observe reinforcing steel layout for size, spacing, cleanliness, length, splices, and positioning if requested.
- 2. Observe concrete placement, contractor procedures, and limited initial curing only during the scheduled sampling and testing period. Continued observation of concrete placement outside the scheduled sampling and testing period is not expected and will not be performed unless specifically scheduled by the City of Dallas.
- 3. Perform concrete field tests and associated measurements including slump, air content, unit weight, and ambient air & concrete temperature. Sample placed concrete materials.
- 4. Pick up concrete sample cylinders the following workday and transport them to the ECS concrete laboratory for processing, moisture curing, and subsequent compressive strength testing. Appropriate onsite storage areas (curing boxes, shades, etc) for initial sample curing and any other field curing of concrete samples shall be provided by the contractor.

Project Administration, Clerical, & Dispatching

Project Administrators / Clerical Staff will work on the projects as follows:

- 1. Perform Field Services Dispatching
- 2. Process Field Reports and Laboratory Test Result Reports.
- 3. Perform additional administrative duties to aid in project execution.

Project Management

Project Managers and Principal Engineers will manage the projects as follows:

- 1. Attend the Pre-Construction meeting (if held).
- 2. Coordinate field and lab services with the project general contractor and dispatch our field staff as scheduled.
- 3. Process, finalize, and distribute all field and laboratory reports.
- 4. Manage our project operation and services delivery as well as provide general material engineering consultation.

Our field staff or project professionals will provide documentation of events in the field and notify the project general contractor and the client (as needed) upon recognition of deficiencies.

ADDITIONAL SERVICES

The following services are not included in the Scope of Services and will be considered as *Additional Services*, if and when they are required, requested, or occur:

- 1. Construction materials observation, sampling, or testing for non-structural components.
- Additional construction material samples for laboratory testing including early test samples or additional sample
 sets beyond the frequency required in the project documents. This includes observation of concrete placement
 outside of the scheduled sampling and testing period.
- 3. Services cancellation in transit or at the project site, including all associated staff time and vehicle charges.
- 4. Onsite delays and standby time.
- 5. Failed Tests, including all associated time, materials, and vehicle charges.
- 6. Field (on site) curing facilities and/or storage for the cementitious samples.
- 7. Attendance at construction meetings throughout the duration of the construction process.
- 8. Any additional services not specifically included in the above Scope of Services for this project.

The additional services noted above are not factored into our scope and estimated fees provided with this proposal. Unless defined specifically, all additional services will be invoiced at their standard rates (subject to overtime modification, where applicable) shown on the following fee schedule.

36<mark>ECS</mark>

ESTIMATED FEES

Based on the general scope of work indicated above and our take-off quantities, presumed construction procedures, phasing, and schedule, we anticipate our construction materials engineering and testing fees as shown on the following "Estimated Fees & Total Cost" table.

The number of hours and level of effort that we based our proposal on should be considered approximate since it is not based upon a published construction schedule or provided material quantities. In addition, our actual number of hours and tests for this project will ultimately be determined by as-constructed magnitudes and frequencies of installation events as well as the proportion of concurrent events requiring our CMT services. If a construction schedule or material quantities become available, we can review them against our assumptions and be more definitive in our scope and estimated costs.

The rates applied to this project and utilized in our fee estimation are provided on the following "Standard Fee Schedule" table. Additions or deletions to our scope of work (estimated quantities) will be adjusted based on the established unit prices provided in this proposal for this project.

GENERAL ASSUMPTIONS

Based on the general project information and our scope of services outlined above, the general assumptions utilized in the preparation of our estimated fees are listed below:

- 1. All material sample pickups and transport to our Laboratory are separate trips, independent of scheduled services.
- Utility trench excavation backfilling will be completed at a rate of 50-100 linear feet / day.
- 3. All reinforcing steel observation will be performed by the City of Rockwall inspector.
- 4. Pavement base (lime-stabilized onsite soils) will be mixed and compacted, and density tests will be performed on separate trips from the subsequent concrete placement events.
- 5. Roadway pavement concrete placement events will generally consist of 100-300 linear feet of pavement per event for a total of 40 placement events. Approximately 500 cubic yards (or less) of concrete are expected per placement event and therefore, one sample set of cylinders will be cast per event.
- 6. Sidewalk concrete and ramps will be constructed in **40 placement events**. Less than 100 cubic yards of concrete is expected per placement event.



ECS Southwest, LLP • 3033 Kellway Drive, Suite 110, Carrollton, TX 75006 • T: 972-396-3222

Proposal No: 19:10826-CP

ESTIMATED FEES & TOTAL COST

		Est.				Est.
	escription	Quantity	Unit	Jnit Price		Total
<u>UTILITIES</u>	, , , , , , , , , , , , , , , , , , ,	CO 1		40.00	<u> </u>	2 400 00
Engineering Technician (D		60 h			\$	2,400.00
Engineering Technician (C	•	36 h			\$	1,440.00
Concrete Cylinders (5 cyl/	100 cy)	45 €			\$	540.00
Nuclear Gauge		30 (•		\$	1,500.00
Cylinder Pick up		18 6			\$	1,080.00
Vehicle Trip Charge		72 €		50.00	\$	3,600.00
		TOTAL UTII	LITIES		\$	10,560.00
PAVEMENTS		400 1			_	
Engineering Technician (S	_	120 h			\$	4,800.00
Moisture/Density Relation	-	4 6			\$	540.00
Atterberg Limits & 200 Sie	ve	4 6	7		\$	440.00
Nuclear Gauge		40 €			\$	2,000.00
Lime Series		2 6			\$	500.00
Lime Gradations		56 €	т		\$	840.00
Engineering Technician (C	oncrete)	240 h			\$	9,600.00
Engineering Tech OT		40 h			\$	2,400.00
Concrete Cylinders (5 cyl/	100 cy)	250 €	ea \$		\$	3,000.00
Cylinder Pick Up		40 €	ea \$	60.00	\$	2,400.00
Vehicle Trip Charge		81 e	ea \$	50.00	\$	4,050.00
		TOTAL PAVEM	ENTS		\$	30,570.00
SIDEWALKS & MISCELLANEOUS						
Engineering Technician (C	oncrete)	150 h	nr \$	40.00	\$	6,000.00
Nuclear Gauge		30 €	ea \$	50.00	\$	1,500.00
Concrete Cylinders (5 cyl/	pour/day)	150 €	ea \$	12.00	\$	1,800.00
Cylinder Pick Up		36 6	ea \$	60.00	\$	2,160.00
Vehicle Trip Charge		36 6	ea \$	50.00	\$	1,800.00
	TOTAL SIDEWALE	S & MISCELLAN	EOUS		\$	13,260.00
ENGINEERING/MANAGEMENT						
Project Manager/Report R	eview	50 h	nr \$	110.00	\$	5,500.00
Principal Engineer		15 h	nr \$	180.00	\$	2,700.00
	TOTAL ENGINEE	RING/MANAGEN	JENT		\$	8,200.00
	ESTIMATED TOTAL CO	ST			\$	62,590.00



STANDARD FEE SCHEDULE

Description of Services	Notes		Unit Rate
Field Services			
Engineering Technician		\$	40.00 / hour
Nuclear Gauge Fee		\$	50.00 / day
 Core Drilling (Crew) 		\$	100.00 / hour
 Core Drilling (Equip. & Matls) 		\$	10.00 / each
Project Management & Engineering Services			
 Administrator / Clerical / Dispatch 		\$	50.00 / hour
 Project Manager 		\$	110.00 / hour
Project Principal		\$ \$ \$	180.00 / hour
 Concrete Mix Design Review 		\$	300.00 / each
Certification Letter		\$	350.00 / each
Laboratory Services			
St. Proctor (Moist./Dens. Rel.)	ASTM D-698	\$	135.00 / each
 Mod. Proctor (Moist./Dens. Rel.) 	ASTM D-1557	\$	160.00 / each
 Atterberg Limits Tests & Washed Sieve (- #200 Sieve) 	ASTM D-4318	\$	110.00 / each
• Lime Series	ASTM D-6276	\$	250.00 / each
 Lime Gradations 	ASTM D-6913	\$	15.00 / each
 Free-Swell Test 	ASTM D-4546	\$	110.00 / each
Conc. Cylinders (Comp. Str.)	ASTM C-39	\$	12.00 / each
• Conc. Cores (Comp. Str.)	ASTM C-39	\$	20.00 / each
Mobilization & Transportation			
 Core Drilling (Mobilization) 		\$	350.00 / each
Material Sample Pickup		\$	60.00 / trip
Vehicle Charge		\$	50.00 / trip
Additional Services (If Required)			
Mileage (If Applicable)		\$	0.70 / mile
 Retest of Failed Field Density Tests 		\$	35.00 / each

General Notes

- 1. There will be <u>no minimum charge</u> for services rendered on this project; billing will be based on specific unit rates reflecting only the actual time spent and tests performed on this project.
- 2. Hourly unit rates are based on a normal 8 hour work day, Monday through Friday (non-holidays), between normal business hours of 07:00 to 17:00. Hourly rates outside normal hours (excluding travel time), and on Saturday, Sunday, and Holidays, will be invoiced at a rate of 1.5 times the normal hourly rate indicated above.
- 3. Vehicle charges account for a round trip originating from our local office to the project site.



ECS Southwest, LLP • 3033 Kellway Drive, Suite 110, Carrollton, TX 75006 • T: 972-396-3222 Proposal No: 19:10826-CP

APPENDICES

REPORTING
BILLING
PROPOSAL ACCEPTANCE
COMPANY OVERVIEW
TERMS AND CONDITIONS



REPORTING

Daily field reports and laboratory test reports will be distributed via electronic mail (email) as part of our service to the distribution list determined by the client for this project. We will not distribute reports to any parties without permission from the client. *Our reporting systems are fully computerized, we are able to submit both field and laboratory results within 24-48 hours of when our actual observation / testing services are performed.* Report distribution by facsimile can be performed if specifically requested.

Where deficiencies in procedures or materials are recognized in the field or the laboratory, the general contractor will be notified as soon as possible. Electronic copies of reports can be forwarded via email to additional parties designated by the client, at no extra charge, as part of our service.

BILLING

Invoices will be issued on a monthly basis and will provide a breakdown of billing units grouped by the dates services were provided at project sites, unless modified by request of the client. Our invoices are are normally processed on or around the 10th of each month and represent costs incurred during the previous calendar month. Our invoices will also display a monthly cumulative summary showing the project budget, previous invoice amount, current invoice amount, and remaining budget. This monthly summary will serve as a means of monitoring job expenses as they relate to job progress. We request that payment be rendered within 30 days of receipt of the invoice. ECS reserves the right to assess a finance charge of 1.5% per month on the outstanding balance over 30 days. ECS also reserves the right to withhold final certifications until outstanding balances have been paid in full.

All services provided for this project will be billed in accordance with the unit rate schedule. It is our belief that all required services have been included in our unit price list. Should supplemental services be deemed necessary at a later date, they would be invoiced at the rate noted on the fee schedule in effect at that time, unless otherwise agreed upon in advance. All unit prices listed herein shall remain as stated throughout the project.

Unless otherwise directed by the client, items such as service cancellations while our staff is in transit to the project site or once at the project site, onsite delays and standby time, and failed tests are not factored into our scope of services. Technician and project management time and vehicle charges as well as each failed test will be invoiced as additional (out of scope) services. Additional services noted are not factored into our scope and estimated fees provided with this proposal and will be invoiced as separate (out of scope) services. Unless defined specifically, all additional services will be invoiced at their standard rates (subject to overtime, where applicable) shown on the schedule of fees for this proposal.

PROPOSAL ACCEPTANCE

Attached to this letter, and an integral part of our proposal, are our "Terms and Conditions of Service". These conditions represent the current recommendations of the Geoprofessional Business Association, the Consulting Engineers' Council, and the Geo-Institute of the American Society of Civil Engineers.

Our insurance carrier requires that we receive a signed proposal acceptance form (following page) prior to initiation of work and release of any work product. This letter is the agreement for our services and your authorization for ECS to proceed with our defined scope of services. Your acceptance of this proposal is indicated by signing and returning the enclosed "Proposal Acceptance Form" to us.

We are pleased to have the opportunity to offer our services and look forward to working with you on this project.

41ECS

PROPOSAL ACCEPTANCE FORM

ECS Proposal No.: 19:10826-CP ECS Proposal Date: March 12, 2021 Project Name: Ridge Road West Location: Rockwall, Texas Scope of Work: Construction Materials Engineering & Testing Services Estimated Fees (Annual): \$62,590.00 ECS Principal Signature: Client Signature: May 6, 2021 Date: Please complete this page and return one copy of this proposal to ECS to indicate acceptance of this proposal and to initiate work on the above-referenced project. The Client's signature above also indicates that he/she has read or has had the opportunity to read the accompanying Terms and Conditions of Service and agrees to be bound by such Terms and Conditions of Service. **BILLING INFORMATION** (Please Print or Type) Name of Client: Name of Contact Person: Telephone No. of Contact Person: Party Responsible for Payment: Company Name: Person/Title Department: Billing Address: Telephone Number: Client Project/Account Number: **Special Conditions for Invoice:** Submittal and Approval:

ECS offers a full array of services to assist you with all phases of your project, including but not limited to:

□ Building Envelope, Roofing, and □ Phase I. II and III Environmental Site ☐ Third Party Mechanical, Electrical, Waterproofing Inspection and Assessments Plumbing Inspections Services Consultation □ Archaeological Assessments ☐ Geotechnical Engineering Services □ Pre- and Post-Construction □ Wetlands Delineations □ Construction Materials Testing **Condition Assessments** ☐ Asbestos/Lead Paint Services □ Septic/Drainfield Design Services □ Specialty Materials and □ Indoor Air Quality Mold Services □ LEED[®] Consulting Services Forensics Testing

Please indicate any of the services you are interested in and a member of the ECS team will contact you to discuss how we can be of service to your project.



COMPANY BACKGROUND AND HISTORY

ECS is a diverse consulting firm specializing in Geotechnical Engineering, Construction Materials Engineering and Testing, Environmental Services, and Facilities Engineering. Our firm was founded in 1987 and employs a staff of nearly 1,500 people including registered professional engineers and geologists, certified laboratory technicians and construction inspectors, field engineers, computer specialists, and support personnel. ECS operates 50 offices and continues to grow in the Midwest, Southwest, and Eastern states. Our firm is ranked on the Engineer News Record (ENR) Top 5 Geotechnical firms and top 100 pure design firms.

ECS Southwest, LLP, our local subsidiary operation with 6 offices throughout Texas and Oklahoma, offers a wide range of consulting services. Our services are divided into four major function groups described below:

Geotechnical Engineering Group performs subsurface explorations with emphasis on foundation systems for buildings of all types, drainage system designs and other ground water solutions, retaining structures, problem soil sites, slope stability evaluations, and deep foundation designs. Understanding that most cost overruns occur during construction, this is our best opportunity to provide value as well as up-front quality control.

Construction Materials Engineering and Testing Group provides full-scale testing and inspection services on numerous projects with scopes of work reflecting our ability to follow projects from earthwork phases through roofing construction, including:



Illume Park – Dallas, TX

- Full Service Construction Inspection
- Excavation Monitoring
- Foundation Installation, Observation & Testing
- Field & Laboratory Testing of Concrete, Steel, Masonry, Soil, and Fireproofing
- Floor Flatness Surveys
- Non-Destructive Concrete & Steel Testing
- Concrete Core Drilling & Testing

Environmental Services Group performs Phase I and Phase II Environmental Site Assessments, Site Characterization Studies, Risk Assessments and Remediation Assessment and Design, Wetlands Studies and Delineations, Wetlands Mitigation, and Asbestos and Lead Based Paint Surveys. The Environmental Services group oversees remedial activity to insure compliance with federal, state, and local regulations and guidelines as well as site specific environmental management plans.

Facilities Engineering Group performs property condition assessments, pre-construction and post construction condition surveys, building investigations, garage rehabilitation schemes, asphalt and concrete pavement evaluations, water infiltration evaluations, asbestos and lead-based paint consulting, materials testing and evaluation, non-destructive and selective destructive evaluation of structures, full-scale load testing, and general investigative engineering services associated with the built environment.

Our ECS Service Groups function as a team to deliver on multi-faceted projects thereby providing our clients a single consultant through the life of the project. Our commitment to client responsiveness and a combination of our technical excellence and practical experience has us able to deliver high quality deliverables in an expeditious fashion thereby facilitating the design and construction schedules.



VALUE ENGINEERING

An important part of the consulting engineer's role on a project team is value engineering. At ECS, we constantly strive to provide the most economical design without sacrificing quality or compromising safety. Each project and location presents different challenges and the opportunity for different solutions. ECS provides value engineering within all our major service groups. Brief examples include:

- Increasing bearing capacity to reduce the size and cost of foundation systems.
- Changing deep foundation systems (such as caissons or piles) to conventional shallow spread footing systems.
- Appropriately applying Modified and Standard Proctor values to the earthwork process, especially during massgrading. This allows the contractor to achieve sufficient results with less time and effort, and ultimately reduces the cost of the work without changing the engineering properties.
- Utilizing technological advances in geosynthetics to provide economical solutions to stabilize subgrades during mass grading for slabs and pavements.
- Recommending the use of segmental block retaining walls instead of conventional concrete retaining walls to reduce costs.
- Accurately analyzing slab or pavement subgrades to reduce over design.
- Utilizing technologically advanced and more cost effective methods of the treatment of contaminated soils and ground water.
- Providing expeditious transmission of field observation and testing documentation during construction to reduce the magnitude of corrections or change orders.

ECS is often asked to review and revise recommendations performed by other firms. This is done by fully utilizing the engineering properties of the subsurface conditions. ECS thoroughly understands the capabilities of the subsurface conditions having performed extensive field and laboratory testing on the major soil and rock types within our local North Texas geologic area. In many cases ECS' fee is "paid for" by providing more project-pertinent and site-specific recommendations that result in overall time and cost savings for the project.



One Uptown - Dallas, TX

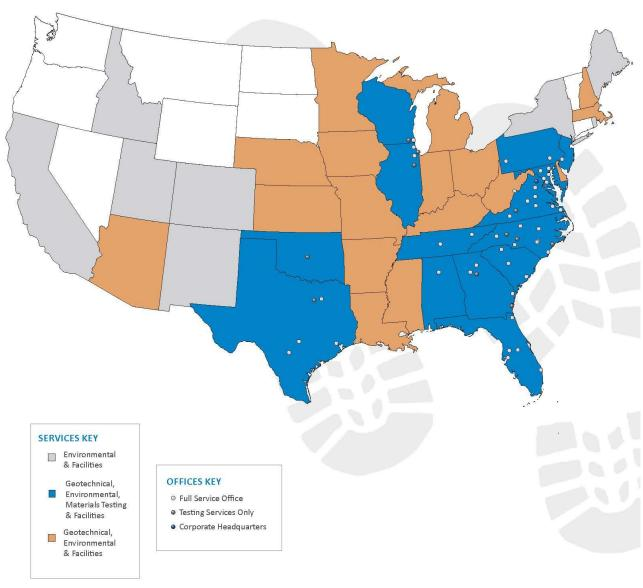


The Jordan Apartments - Dallas, TX



WHEREVER YOUR PROJECT TAKES YOU, ECS ALWAYS HAS...

boots on the ground.



Materials Testing Service Area is approximately a 75-mile radius around each office.





CONSTRUCTION MATERIALS ENGINEERING & TESTING SERVICES

ECS approaches providing materials engineering and testing services based on the requirements set forth by the local jurisdictions and project specifications. In addition, ECS has served on numerous projects requiring Special Inspections and we are thoroughly familiar with the International Building Code (IBC) inspection requirements. Our staff have served as Special Inspections Engineer of Record on hundreds of projects in areas of the country where IBC has been implemented.

Services

Our CMT services include all those common to the Texas and Oklahoma region including observation, sampling, testing, and engineering for: earthwork, foundation installation, reinforcing steel, cast-in-place concrete, structural masonry, post-tensioned concrete, structural steel, fireproofing, etc. In addition, ECS has local capabilities to perform specialty testing including ultrasound, infrared, ground penetrating radar, magnetic particle, concrete / asphalt coring capabilities, and floor flatness surveys.

Technician Certifications

In order to meet the project requirements for CMT services, ECS has developed in house training programs that produce certified technicians at all levels. Our proposed technicians all hold related certifications. In addition, we have access to certified technicians through our other regional offices. Common technician certifications include:

- International Code Council (ICC)
- American Concrete Institute (ACI)
- Washington Area Council of Engineering Laboratories, Inc (WACEL)
- American Welding Society Certified Welding Inspector (AWS)
- Floor Flatness (in-house certification)
- Exterior Insulation and Finish Systems (EIFS)





Laboratory Qualifications

ECS operates engineering laboratories at most of its locations. Our concrete laboratory handles all testing for compression testing of concrete, masonry, and cores. The soil laboratory provides testing of soil including Proctor tests, classifications, and CBR among others. Accreditations and inspections currently held by ECS Labs include:



- U.S. Army Corps of Engineers (USACE)
- Washington Area Council of Engineering Laboratories (WACEL)
- AASHTO Material Reference Laboratory (AMRL) Proficiency Sampling
- National Institutes of Science & Technology (NIST)
- National Ready Mix Concrete Association (NRMCA) Proficiency Testing

Delivery

ECS proposes to assign technicians qualified for the required services. A Project Manager based in the Carrollton, TX office will supervise our field and laboratory staff, attend meetings and correspond with the project team, review field and laboratory reports, provide engineering consulting as necessary and to prepare final certifications. In addition, a Principal Engineer of ECS will be assigned to the project to provide additional technical review and support. All technical reports will be submitted with signatures of both the Project Manager and Principal Engineer.



ECS Southwest, LLP · 3033 Kellway Drive, Suite 110, Carrollton, TX 75006 · T: 972-396-3222

Proposal No: 19:10826-CP

TERMS AND CONDITIONS OF SERVICE

The professional services (the "Services") to be provided by ECS Southwest, LLP ["ECS"] pursuant to the Proposal shall be provided in accordance with these Terms and Conditions of Service ("Terms"), including any addenda as may be incorporated or referenced in writing shall form the Agreement between ECS and Client.

- 1.0 <u>INDEPENDENT CONSULTANT STATUS</u> ECS shall serve as an independent professional consultant to CLIENT for Service on the Project, identified above, and shall have control over, and responsibility for, the means and methods for providing the Services identified in the Proposal, including the retention of Subcontractors and Subconsultants
- 2.0 SCOPE OF SERVICES It is understood that the fees, reimbursable expenses and time schedule defined in the Proposal are based on information provided by CLIENT and/or CLIENT'S contractors and consultants. CLIENT acknowledges that if this information is not current, is incomplete or inaccurate, if conditions are discovered that could not be reasonably foreseen, or if CLIENT orders additional services, the scope of services will change, even while the Services are in progress.

3.0 STANDARD OF CARE

- 3.1 In fulfilling its obligations and responsibilities enumerated in the Proposal, ECS shall be expected to comply with and its performance evaluated in light of the standard of care expected of professionals in the industry performing similar services on projects of like size and complexity at that time in the region (the "Standard of Care"). Nothing contained in the Proposal, the agreed-upon scope of Services, these Terms and Conditions of Service or any ECS report, opinion, plan or other document prepared by ECS shall constitute a warranty or guaranty of any nature whatsoever.
- 3.2 CLIENT understands and agrees that ECS will rely on the facts learned from data gathered during performance of Services as well as those facts provided by the CLIENT. CLIENT acknowledges that such data collection is limited to specific areas that are sampled, bored, tested, observed and/or evaluated. Consequently, CLIENT waives any and all claims based upon erroneous facts provided by the CLIENT, facts subsequently learned or regarding conditions in areas not specifically sampled, bored, tested, observed or evaluated by ECS.
- 3.3 If a situation arises that causes ECS to believe compliance with CLIENT'S directives would be contrary to sound engineering practices, would violate applicable laws, regulations or codes, or will expose ECS to legal claims or charges, ECS shall so advise CLIENT. If ECS' professional judgment is rejected, ECS shall have the right to terminate its Services in accordance with the provisions of Section 25.0, below.
- 3.4 If CLIENT decides to disregard ECS' recommendations with respect to complying with applicable Laws or Regulations, ECS shall determine if applicable law requires ECS to notify the appropriate public officials. CLIENT agrees that such determinations are ECS' sole right to make.

4.0 CLIENT DISCLOSURES

- 4.1 Where the Scope of Services requires ECS to penetrate a Site surface, CLIENT shall furnish and/or shall direct CLIENT'S consultant(s) or agent(s) to furnish ECS information identifying the type and location of utility lines and other man-made objects known, suspected, or assumed to be located beneath or behind the Site's surface. ECS shall be entitled to rely on such information for completeness and accuracy without further investigation, analysis, or evaluation.
- 4.2 "Hazardous Materials" shall include but not be limited to any substance that poses or may pose a present or potential hazard to human health or the environment whether contained in a product, material, by-product, waste, or sample, and whether it exists in a solid, liquid, semi-solid or gaseous form. CLIENT shall notify ECS of any known, assumed, or suspected regulated, contaminated, or other similar Hazardous Materials that may exist at the Site prior to ECS mobilizing to the Site.
- 4.3 If any Hazardous Materials are discovered, or are reasonably suspected by ECS after its Services begin, ECS shall be entitled to amend the scope of Services and adjust its fees to reflect the additional work or personal protective equipment and/or safety precautions required by the existence of such Hazardous Materials.
- 5.0 <u>INFORMATION PROVIDED BY OTHERS</u> CLIENT waives, releases and discharges ECS from and against any claim for damage, injury or loss allegedly arising out of or in connection with errors, omissions, or inaccuracies in documents and other information in any form provided to ECS by CLIENT or CLIENT's agents, contractors, or consultants, including such information that becomes incorporated into ECS documents.
- 6.0 CONCEALED RISKS CLIENT acknowledges that special risks are inherent in sampling, testing and/or evaluating concealed conditions that are hidden from view and/or neither readably apparent nor easily accessible, e.g., subsurface conditions, conditions behind a wall, beneath a floor, or above a ceiling. Such circumstances require that certain assumptions be made regarding existing conditions, which may not be verifiable without expending additional sums of money or destroying otherwise adequate or serviceable portions of a building or component thereof. Accordingly, ECS shall not be responsible for the verification of such conditions unless verification can be made by simple visual observation. Client agrees to bear any and all costs, losses, damages and expenses (including, but not limited to, the cost of ECS' Additional Services) in any way arising from or in connection with the existence or discovery of such concealed or unknown conditions.

7.0 RIGHT OF ENTRY/DAMAGE RESULTING FROM SERVICES

7.1 CLIENT warrants that it possesses the authority to grant ECS right of entry to the Site for the performance of Services. CLIENT hereby grants ECS and its subcontractors and/or agents, the right to enter from time to time onto the property in order for ECS to perform its Services. CLIENT agrees to indemnify and hold ECS

- harmless from any claims arising from allegations that ECS trespassed or lacked authority to access the Site.
- 7.2 CLIENT warrants that it possesses all necessary permits, licenses and/or utility clearances for the Services to be provided by ECS except where ECS' Proposal explicitly states that ECS will obtain such permits, licenses, and/or utility clearances.
- 7.3 ECS will take reasonable precautions to limit damage to the Site and its improvements during the performance of its Services. CLIENT understands that the use of exploration, boring, sampling, or testing equipment may cause minor, but common, damage to the Site. The correction and restoration of such common damage is CLIENT'S responsibility unless specifically included in ECS' Proposal.
- 7.4 CLIENT agrees that it will not bring any claims for liability or for injury or loss against ECS arising from (i) procedures associated with the exploration, sampling or testing activities at the Site, (ii) discovery of Hazardous Materials or suspected Hazardous Materials, or (iii) ECS' findings, conclusions, opinions, recommendations, plans, and/or specifications related to discovery of contamination.

8.0 <u>UNDERGROUND UTILITIES</u>

- 8.1 ECS shall exercise the Standard of Care in evaluating client-furnished information as well as information readily and customarily available from public utility locating services (the "Underground Utility Information") in its effort to identify underground utilities. The extent of such evaluations shall be at ECS' sole discretion.
- 8.2 CLIENT recognizes that the Underground Utility Information provided to or obtained by ECS may contain errors or be incomplete. CLIENT understands that ECS may be unable to identify the locations of all subsurface utility lines and man-made features.
- 8.3 CLIENT waives, releases, and discharges ECS from and against any claim for damage, injury or loss allegedly arising from or related to subterranean structures (pipes, tanks, cables, or other utilities, etc.) which are not called to ECS' attention in writing by CLIENT, not correctly shown on the Underground Utility Information and/or not properly marked or located by the utility owners, governmental or quasi-governmental locators, or private utility locating services as a result of ECS' or ECS' subcontractor's request for utility marking services made in accordance with local industry standards.

9.0 SAMPLES

- 9.1 Soil, rock, water, building materials and/or other samples and sampling by-products obtained from the Site are and remain the property of CLIENT. Unless other arrangements are requested by CLIENT and mutually agreed upon by ECS in writing, ECS will retain samples not consumed in laboratory testing for up to sixty (60) calendar days after the issuance of any document containing data obtained from such samples. Samples consumed by laboratory testing procedures will not be stored.
- 9.2 Unless CLIENT directs otherwise, and excluding those issues covered in Section 10.0, CLIENT authorizes ECS to dispose of CLIENT'S non-hazardous samples and sampling or testing process by-products in accordance with applicable laws and regulations.

10.0 ENVIRONMENTAL RISKS

- 10.1 When Hazardous Materials are known, assumed, suspected to exist, or discovered at the Site, ECS will endeavor to protect its employees and address public health, safety, and environmental issues in accordance with the Standard of Care. CLIENT agrees to compensate ECS for such efforts.
- 10.2 When Hazardous Materials are known, assumed, or suspected to exist, or discovered at the Site, ECS and/or ECS' subcontractors will exercise the Standard of Care in containerizing and labeling such Hazardous Materials in accordance with applicable laws and regulations, and will leave the containers on Site. CLIENT is responsible for the retrieval, removal, transport and disposal of such contaminated samples, and sampling process byproducts in accordance with applicable law and regulation.
- 10.3 Unless explicitly stated in the Scope of Services, ECS will neither subcontract for nor arrange for the transport, disposal, or treatment of Hazardous Materials. At CLIENT'S written request, ECS may assist CLIENT in identifying appropriate alternatives for transport, off-site treatment, storage, or disposal of such substances, but CLIENT shall be solely responsible for the final selection of methods and firms to provide such services. CLIENT shall sign all manifests for the disposal of substances affected by contaminants and shall otherwise exercise prudence in arranging for lawful disposal.
- 10.4 In those instances where ECS is expressly retained by CLIENT to assist CLIENT in the disposal of Hazardous Materials, samples, or wastes as part of the Proposal, ECS shall do so only as CLIENT'S agent (notwithstanding any other provision of this AGREEMENT to the contrary). ECS will not assume the role of, nor be considered a generator, storer, transporter, or disposer of Hazardous Materials.
- Subsurface sampling may result in unavoidable cross-contamination of certain subsurface areas, as when a probe or excavation/boring device moves through a contaminated zone and links it to an aquifer, underground stream, pervious soil stratum, or other hydrous body not previously contaminated, or connects an uncontaminated zone with a contaminated zone. Because sampling is an essential element of the Services indicated herein, CLIENT agrees this risk cannot be eliminated. Provided such services were performed in accordance with the Standard of Care, CLIENT waives, releases and discharges ECS from and against any claim for damage, injury, or loss allegedly arising from or related to such cross-contamination.
- 10.6 CLIENT understands that a Phase I Environmental Site Assessment (ESA) is conducted solely to permit ECS to render a professional opinion about the likelihood of the site having a Recognized Environmental Condition on, in, beneath, or near the Site at the time the Services are conducted. No matter how thorough a Phase I ESA

study may be, findings derived from its conduct are highly limited and ECS cannot know or state for an absolute fact that the Site is unaffected or adversely affected by one or more Recognized Environmental Conditions. CLIENT represents and warrants that it understands the limitations associated with Phase I ESAs.

11.0 OWNERSHIP OF DOCUMENTS

- 11.1 ECS shall be deemed the author and owner (or licensee) of all documents, technical reports, letters, photos, boring logs, field data, field notes, laboratory test data, calculations, designs, plans, specifications, reports, or similar documents and estimates of any kind furnished by it [the "Documents of Service"] and shall retain all common law, statutory and other reserved rights, including copyrights. CLIENT shall have a limited, non-exclusive license to use copies of the Documents of Service provided to it in connection with the Project for which the Documents of Service are provided until the completion of the Project.
- 11.2 ECS' Services are performed and Documents of Service are provided for the CLIENT'S sole use. CLIENT understands and agrees that any use of the Documents of Service by anyone other than the CLIENT, it's licensed consultants and its contractors is not permitted. CLIENT further agrees to indemnify and hold ECS harmless for any errors, omissions or damage resulting from its contractors' use of ECS' Documents of Service.
- 11.3 CLIENT agrees to not use ECS' Documents of Service for the Project if the Project is subsequently modified in scope, structure or purpose without ECS' prior written consent. Any reuse without ECS' written consent shall be at CLIENT'S sole risk and without liability to ECS or to ECS' subcontractor(s). CLIENT agrees to indemnify and hold ECS harmless for any errors, omissions or damage resulting from its use of ECS' Documents of Service after any modification in scope, structure or purpose.
- 11.4 CLIENT agrees to not make any modification to the Documents of Service without the prior written authorization of ECS. To the fullest extent permitted by law, CLIENT agrees to indemnify, defend, and hold ECS harmless from any damage, loss, claim, liability or cost (including reasonable attorneys' fees and defense costs) arising out of or in connection with any unauthorized modification of the Documents of Service by CLIENT or any person or entity that acquires or obtains the Documents of Service from or through CLIENT. CLIENT represents and warrants that the Documents of Service shall be used only as submitted by ECS.

12.0 SAFETY

- 12.1 Unless expressly agreed to in writing in its Proposal, CLIENT agrees that ECS shall have no responsibility whatsoever for any aspect of site safety other than for its own employees. Nothing herein shall be construed to relieve CLIENT and/or its contractors, consultants or other parties from their responsibility for site safety. CLIENT also represents and warrants that the General Contractor is solely responsible for Project site safety and that ECS personnel may rely on the safety measures provided by the General Contractor.
- 12.2 In the event ECS assumes in writing limited responsibility for specified safety issues, the acceptance of such responsibilities does not and shall not be deemed an acceptance of responsibility for any other non-specified safety issues, including, but not limited to those relating to excavating, trenching, shoring, drilling, backfilling, blasting, or other construction activities.

13.0 CONSTRUCTION TESTING AND REMEDIATION SERVICES

- 13.1 CLIENT understands that construction testing and observation services are provided in an effort to reduce, but cannot eliminate, the risk of problems arising during or after construction or remediation. CLIENT agrees that the provision of such Services does not create a warranty or guarantee of any type.
- 13.2 Monitoring and/or testing services provided by ECS shall not in any way relieve the CLIENT'S contractor(s) from their responsibilities and obligations for the quality or completeness of construction as well as their obligation to comply with applicable laws, codes, and regulations.
- 13.3 ECS has no responsibility whatsoever for the means, methods, techniques, sequencing or procedures of construction selected, for safety precautions and programs incidental to work or services provided by any contractor or other consultant. ECS does not and shall not have or accept authority to supervise, direct, control, or stop the work of any contractor or consultant or any of their subcontractors or subconsultants.
- ECS strongly recommends that CLIENT retain ECS to provide construction monitoring and testing services on a full time basis to lower the risk of defective or incomplete Work being installed by CLIENT'S contractor(s). If CLIENT elects to retain ECS on a part time basis for any aspect of construction monitoring and/or testing, CLIENT accepts the risks that a lower level of construction quality may occur and that defective or incomplete work may result and not be detected by ECS' part time monitoring and testing. Unless the CLIENT can show that the error or omission is contained in ECS' reports, CLIENT waives, releases and discharges ECS from and against any other claims for errors, omissions, damages, injuries, or loss alleged to arise from defective or incomplete work that was monitored or tested by ECS on a part time basis. Except as set forth in the preceding sentence, CLIENT agrees to indemnify and hold ECS harmless from all damages, costs, and attorneys' fees, for any claims alleging errors, omissions, damage, injury or loss allegedly resulting from Work that was monitored or tested by ECS on a part time basis.
- CERTIFICATIONS CLIENT may request, or governing jurisdictions may require, ECS to provide a "certification" regarding the Services provided by ECS. Any "certification" required of ECS by the CLIENT or jurisdiction(s) having authority over some or all aspects of the Project shall consist of ECS' inferences and professional opinions based on the limited sampling, observations, tests, and/or analyses performed by ECS at discrete locations and times. Such "certifications" shall constitute ECS' professional opinion of a condition's existence, but ECS does not guarantee that such condition exists, nor does it relieve other parties of the responsibilities or obligations such parties have with respect to the possible existence of such a condition. CLIENT agrees it cannot make the resolution of any dispute with ECS or payment of any amount due to ECS contingent upon ECS signing any such "certification."

15.0 BILLINGS AND PAYMENTS

- 15.1 Billings will be based on the unit rates, plus travel costs, and other reimbursable expenses as stated in the Professional Fees section of the Proposal. Any Estimate of Professional Fees stated in these Terms shall not be considered as a not-to-exceed or lump sum amount unless otherwise explicitly stated. CLIENT understands and agrees that even if ECS agrees to a lump sum or not-to-exceed amount, that amount shall be limited to number of hours, visits, trips, tests, borings, or samples stated in the Proposal.
- 15.2 CLIENT agrees that all Professional Fees and other unit rates shall be adjusted annually to account for inflation based on the most recent 12-month average of the Consumer Price Index (CPI-U) for all items as established by www.bls.gov when the CPI-U exceeds an annual rate of 2.0%.
- 15.3 Should ECS identify a Changed Condition(s), ECS shall notify the CLIENT of the Changed Condition(s). ECS and CLIENT shall promptly and in good faith negotiate an amendment to the Scope of Services, Professional Fees, and time schedule.
- 15.4 CLIENT recognizes that time is of the essence with respect to payment of ECS' invoices, and that timely payment is a material consideration for this agreement. All payment shall be in U.S. funds drawn upon U.S. banks and in accordance with the rates and charges set forth in the Professional Fees. Invoices are due and payable upon receipt.
- 15.5 If CLIENT disputes all or part of an invoice, CLIENT shall provide ECS with written notice stating in detail the facts of the dispute within fifteen (15) calendar days of the invoice. CLIENT agrees to pay the undisputed amount of such invoice promptly.
- 15.6 ECS reserves the right to charge CLIENT an additional charge of one-and-one-half (1.5) percent (or the maximum percentage allowed by Law, whichever is lower) of the invoiced amount per month for any payment received by ECS more than thirty (30) calendar days from the date of the invoice, excepting any portion of the invoiced amount in dispute. All payments will be applied to accrued interest first and then to the unpaid principal amount. Payment of invoices shall not be subject to unilateral discounting or set-offs by CLIENT.
- 5.7 CLIENT agrees that its obligation to pay for the Services is not contingent upon CLIENT'S ability to obtain financing, zoning, approval of governmental or regulatory agencies, permits, final adjudication of a lawsuit, CLIENT'S successful completion of the Project, settlement of a real estate transaction, receipt of payment from CLIENT'S client, or any other event unrelated to ECS provision of Services. Retainage shall not be withheld from any payment, nor shall any deduction be made from any invoice on account of penalty, liquidated damages, or other sums incurred by CLIENT. It is agreed that all costs and legal fees including actual attorney's fees, and expenses incurred by ECS in obtaining payment under this Agreement, in perfecting or obtaining a lien, recovery under a bond, collecting any delinquent amounts due, or executing judgments, shall be reimbursed by CLIENT.
- 15.8 Unless CLIENT has provided notice to ECS in accordance with Section 16.0 of these Terms, payment of any invoice by the CLIENT shall mean that the CLIENT is satisfied with ECS' Services and is not aware of any defects in those Services.

16.0 DEFECTS IN SERVICE

- 6.1 CLIENT, its personnel, its consultants, and its contractors shall promptly inform ECS during active work on any project of any actual or suspected defects in the Services so to permit ECS to take such prompt, effective remedial measures that in ECS' opinion will reduce or eliminate the consequences of any such defective Services. The correction of defects attributable to ECS' failure to perform in accordance with the Standard of Care shall be provided at no cost to CLIENT. However, ECS shall not be responsible for the correction of any deficiency attributable to CLIENT-furnished information, the errors, omissions, defective materials, or improper installation of materials by CLIENT's personnel, consultants or contractors, or work not observed by ECS. CLIENT shall compensate ECS for the costs of correcting such defects.
- 16.2 Modifications to reports, documents and plans required as a result of jurisdictional reviews or CLIENT requests shall not be considered to be defects. CLIENT shall compensate ECS for the provision of such Services.
- 17.0 <u>INSURANCE</u> ECS represents that it and its subcontractors and subconsultants maintain Workers Compensation insurance, and that ECS is covered by general liability, automobile and professional liability insurance policies in coverage amounts it deems reasonable and adequate. ECS shall furnish certificates of insurance upon request. The CLIENT is responsible for requesting specific inclusions or limits of coverage that are not present in ECS insurance package. The cost of such inclusions or coverage increases, if available, will be at the expense of the CLIENT.

18.0 <u>LIMITATION OF LIABILITY</u>

- CLIENT agrees to allocate certain risks associated with the Project by limiting ECS' total liability to CLIENT arising from ECS' professional liability, i.e. professional acts, errors, or omissions and for any and all causes including negligence, strict liability, breach of contract, or breach of warranty, injuries, damages, claims, losses, expenses, or claim expenses (including reasonable attorney's fees) relating to professional services provided under this agreement to the fullest extent permitted by law. The allocation is as follows.
 - 18.1.1 If the proposed fees are \$10,000 or less, ECS' total aggregate liability to CLIENT shall not exceed \$20,000, or the total fee received for the services rendered, whichever is greater.
 - 18.1.2 If the proposed fees are in excess of \$10,000, ECS' total aggregate liability to CLIENT shall not exceed \$40,000, or the total fee for the services rendered, whichever is greater.
- 3.2 CLIENT agrees that ECS shall not be responsible for any injury, loss or damage of any nature, including bodily injury and property damage, arising directly or indirectly, in whole or in part, from acts or omissions by the CLIENT, its employees, agents, staff, consultants, contractors, or subcontractors to the extent such injury, damage, or loss is caused by acts or omissions of CLIENT, its employees, agents, staff, consultants, contractors, subcontractors or person/entities for whom CLIENT is legally liable.

18.3 CLIENT agrees that ECS' liability for all non-professional liability arising out of this agreement or the services provided as a result of the Proposal be limited to \$500,000.

19.0 INDEMNIFICATION

- 19.1 Subject Section 18.0, ECS agrees to hold harmless and indemnify CLIENT from and against damages arising from ECS' negligent performance of its Services, but only to the extent that such damages are found to be caused by ECS' negligent acts, errors or omissions, (specifically excluding any damages caused by any third party or by the CLIENT.)
- 19.2 To the fullest extent permitted by Law, CLIENT agrees to indemnify, and hold ECS harmless from and against any and all liability, claims, damages, demands, fines, penalties, costs and expenditures (including reasonable attorneys' fees and costs of litigation defense and/or settlement) ["Damages"] caused in whole or in part by the negligent acts, errors, or omissions of the CLIENT or CLIENT'S employees, agents, staff, contractors, subcontractors, consultants, and clients, provided such Damages are attributable to: (a) the bodily injury, personal injury, sickness, disease and/or death of any person; (b) the injury to or loss of value to tangible personal property; or (c) a breach of these Terms. The foregoing indemnification shall not apply to the extent such Damage is found to be caused by the sole negligence, errors, omissions or willful misconduct of ECS.
- 19.3 It is specifically understood and agreed that in no case shall ECS be required to pay an amount of Damages disproportional to ECS' culpability. If CLIENT is a homeowner, homeowners' association, condominium owner, condominium owner's association, or similar residential owner, ECS recommends that client retain legal counsel before entering into this AGREEMENT to explain CLIENT'S rights and obligations hereunder, and the limitations, and restrictions imposed by this AGREEMENT. CLIENT agrees that failure of CLIENT to retain such counsel shall be a knowing waiver of legal counsel and shall not be allowed on grounds of avoiding any provision of this AGREEMENT.
- 19.4 If CLIENT is a residential builder or residential developer, CLIENT shall indemnify and hold harmless ECS against any and all claims or demands due to injury or loss initiated by one or more homeowners, unit-owners, or their homeowner's association, cooperative board, or similar governing entity against CLIENT which results in ECS being brought into the dispute.
- 19.5 In no event shall the duty to indemnify and hold another party harmless under this Section 19.0 include the duty to defend.

20.0 CONSEQUENTIAL DAMAGES

- 20.1 CLIENT shall not be liable to ECS and ECS shall not be liable to CLIENT for any consequential damages incurred by either due to the fault of the other or their employees, consultants, agents, contractors or subcontractors, regardless of the nature of the fault or whether such liability arises in breach of contract or warranty, tort, statute, or any other cause of action. Consequential damages include, but are not limited to, loss of use and loss of profit.
- 20.2 ECS shall not be liable to CLIENT, or any entity engaged directly or indirectly by CLIENT, for any liquidated damages due to any fault, or failure to act, in part or in total by ECS, its employees, agents, or subcontractors.

21.0 SOURCES OF RECOVERY

- 21.1 All claims for damages related to the Services provided under this agreement shall be made against the ECS entity contracting with the CLIENT for the Services, and no other person or entity. CLIENT agrees that it shall not name any affiliated entity including parent, peer, or subsidiary entity or any individual officer, director, or employee of ECS, specifically including its professional engineers and geologists.
- 21.2 In the event of any dispute or claim between CLIENT and ECS arising out of in connection with the Project and/or the Services, CLIENT and ECS agree that they will look solely to each other for the satisfaction of any such dispute or claim. Moreover, notwithstanding anything to the contrary contained in any other provision herein, CLIENT and ECS' agree that their respective shareholders, principals, partners, members, agents, directors, officers, employees, and/or owners shall have no liability whatsoever arising out of or in connection with the Project and/or Services provided hereunder. In the event CLIENT brings a claim against an affiliated entity, parent entity, subsidiary entity, or individual officer, director or employee in contravention of this Section 21, CLIENT agrees to hold ECS harmless from and against all damages, costs, awards, or fees (including attorneys' fees) attributable to such act.
- 22.0 THIRD PARTY CLAIMS EXCLUSION CLIENT and ECS agree that the Services are performed solely for the benefit of the CLIENT and are not intended by either CLIENT or ECS to benefit any other person or entity. To the extent that any other person or entity is benefited by the Services, such benefit is purely incidental and such other person or entity shall not be deemed a third party beneficiary to the AGREEMENT. No third-party shall have the right to rely on ECS' opinions rendered in connection with ECS' Services without written consent from both CLIENT and ECS, which shall include, at a minimum, the third-party's agreement to be bound to the same Terms and Conditions contained herein and third-party's agreement that ECS' Scope of Services performed is adequate.

23.0 DISPUTE RESOLUTION

23.1 In the event any claims, disputes, and other matters in question arising out of or relating to these Terms or breach thereof (collectively referred to as "Disputes"), the parties shall promptly attempt to resolve all such Disputes through executive negotiation between senior representatives of both parties familiar with the Project. The parties shall arrange a mutually convenient time for the senior representative of each party to meet. Such meeting shall occur within fifteen (15) days of either party's written request for executive negotiation or as otherwise mutually agreed. Should this meeting fail to result in a mutually agreeable plan for resolution of the Dispute, CLIENT and ECS agree that either party may bring litigation.

- 23.2 CLIENT shall make no claim (whether directly or in the form of a third-party claim) against ECS unless CLIENT shall have first provided ECS with a written certification executed by an independent engineer licensed in the jurisdiction in which the Project is located, reasonably specifying each and every act or omission which the certifier contends constitutes a violation of the Standard of Care. Such certificate shall be a precondition to the institution of any judicial proceeding and shall be provided to ECS thirty (30) days prior to the institution of such judicial proceedings.
- 23.3 Litigation shall be instituted in a court of competent jurisdiction in the county or district in which ECS' office contracting with the CLIENT is located. The parties agree that the law applicable to these Terms and the Services provided pursuant to the Proposal shall be the laws of the Commonwealth of Virginia, but excluding its choice of law rules. Unless otherwise mutually agreed to in writing by both parties, CLIENT waives the right to remove any litigation action to any other jurisdiction. Both parties agree to waive any demand for a trial by jury.

24.0 CURING A BREACH

- 4.1 A party that believes the other has materially breached these Terms shall issue a written cure notice identifying its alleged grounds for termination. Both parties shall promptly and in good faith attempt to identify a cure for the alleged breach or present facts showing the absence of such breach. If a cure can be agreed to or the matter otherwise resolved within thirty (30) calendar days from the date of the termination notice, the parties shall commit their understandings to writing and termination shall not occur.
- 24.2 Either party may waive any right provided by these Terms in curing an actual or alleged breach; however, such waiver shall not affect future application of such provision or any other provision.

25.0 TERMINATION

- 25.1 CLIENT or ECS may terminate this agreement for breach or these terms, non-payment, or a failure to cooperate. In the event of termination, the effecting party shall so notify the other party in writing and termination shall become effective fourteen (14) calendar days after receipt of the termination notice.
- 25.2 Irrespective of which party shall effect termination, or the cause therefore, ECS shall promptly render to CLIENT a final invoice and CLIENT shall immediately compensate ECS for Services rendered and costs incurred including those Services associated with termination itself, including without limitation, demobilizing, modifying schedules, and reassigning personnel.
- 26.0 TIME BAR TO LEGAL ACTION Unless prohibited by law, and notwithstanding any Statute that may provide additional protection, CLIENT and ECS agree that a lawsuit by either party alleging a breach of this agreement, violation of the Standard of Care, non-payment of invoices, or arising out of the Services provided hereunder, must be initiated in a court of competent jurisdiction no more than two (2) years from the time the party knew, or should have known, of the facts and conditions giving rise to its claim, and shall under no circumstances shall such lawsuit be initiated more than three (3) years from the date of substantial completion of ECS' Services.
- 27.0 <u>ASSIGNMENT</u> CLIENT and ECS respectively bind themselves, their successors, assigns, heirs, and legal representatives to the other party and the successors, assigns, heirs and legal representatives of such other party with respect to all covenants of these Terms. Neither CLIENT nor ECS shall assign these Terms, any rights thereunder, or any cause of action arising therefrom, in whole or in part, without the written consent of the other. Any purported assignment or transfer, except as permitted above, shall be deemed null, void and invalid, the purported assignee shall acquire no rights as a result of the purported assignment or transfer and the non-assigning party shall not recognize any such purported assignment or transfer.
- 28.0 <u>SEVERABILITY</u> Any provision of these Terms later held to violate any law, statute, or regulation, shall be deemed void, and all remaining provisions shall continue in full force and effect. CLIENT and ECS shall endeavor to quickly replace a voided provision with a valid substitute that expresses the intent of the issues covered by the original provision.
- 29.0 <u>SURVIVAL</u> All obligations arising prior to the termination of the agreement represented by these Terms and all provisions allocating responsibility or liability between the CLIENT and ECS shall survive the substantial completion of Services and the termination of the agreement.

30.0 <u>TITLES; ENTIRE AGREEMENT</u>

- 30.1 The titles used herein are for general reference only and are not part of the Terms and Conditions.
- 30.2 These Terms and Conditions of Service together with the Proposal, including all exhibits, appendixes, and other documents appended to it, constitute the entire agreement between CLIENT and ECS. CLIENT acknowledges that all prior understandings and negotiations are superseded by this agreement.
- 30.3 CLIENT and ECS agree that subsequent modifications to the agreement represented by these shall not be binding unless made in writing and signed by authorized representatives of both parties.
- 30.4 All preprinted terms and conditions on CLIENT'S purchase order, Work Authorization, or other service acknowledgement forms, are inapplicable and superseded by these Terms and Conditions of Service.
- 30.5 CLIENT's execution of a Work Authorization, the submission of a start work authorization (oral or written) or issuance of a purchase order constitutes CLIENT's acceptance of this Proposal and its agreement to be fully bound the foregoing Terms. If CLIENT fails to provide ECS with a signed copy of these Terms or the attached Work Authorization, CLIENT agrees that by authorizing and accepting the services of ECS, it will be fully bound by these Terms as if they had been signed by CLIENT.

END OF TERMS AND CONDITIONS OF SERVICE



MEMORANDUM

TO: Mary Smith, Interim City Manager

CC: Honorable Mayor and City Council

FROM: Amy Williams, P.E., Director of Public Works/City Engineer

DATE: May 17, 2021

SUBJECT: SH 276 UTILITY RELOCATION PROJECT

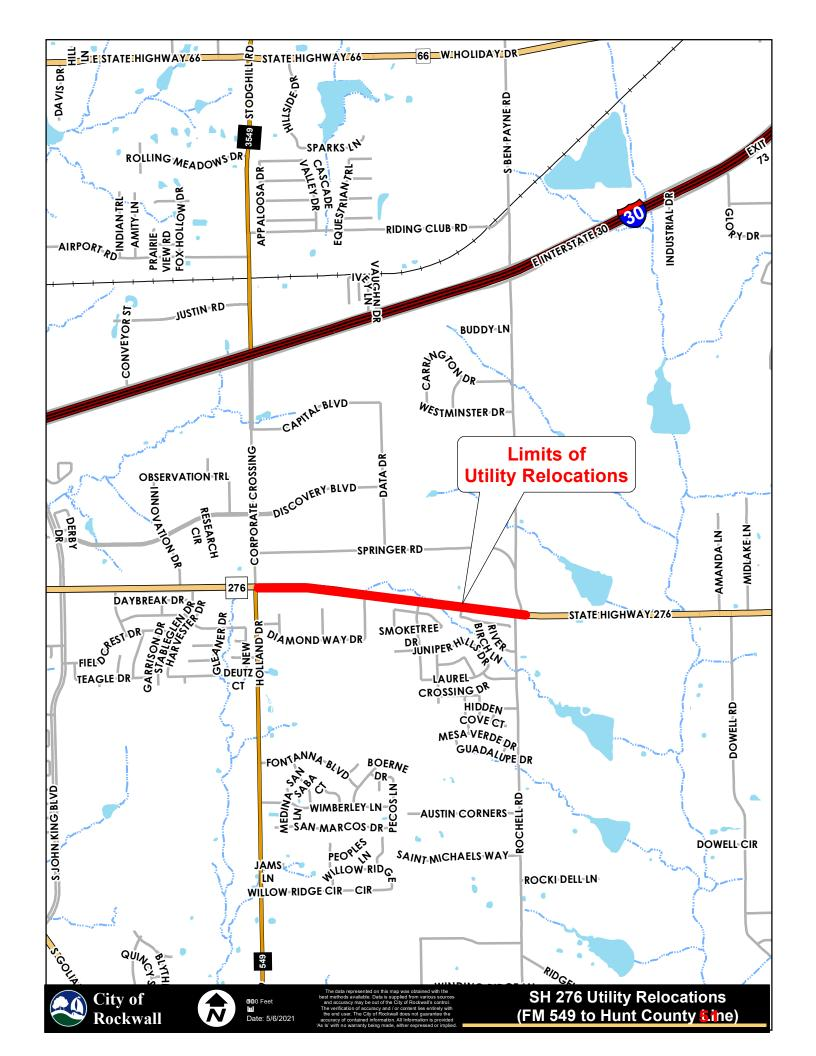
Attachments Location Map Contract

Summary/Background Information

The Texas Department of Transportation (TXDOT) is designing the expansion of SH 276 from FM 549/Corporate Crossing east to the Hunt County Line. Before construction begins on SH 276, the City will need to relocate any existing City maintained water and wastewater lines that will be in conflict with the proposed construction. There is an existing 16-inch water line, 8-inch gravity sanitary sewer and two sanitary sewer force mains that are in the SH 276 corridor that will be in conflict at various locations along the roadway widening.

Staff requested a proposal from Birkhoff, Hendricks and Carter, L.L.P. to provide the engineering design, construction plans and specifications for this relocation project. The contract proposal for these water and sanitary sewer utility relocates is \$251,020.00. Staff requests that the City Council consider approving the professional engineering services contract for Birkhoff, Hendricks and Carter, L.L.P., to perform the engineering design services and specifications in an amount not to exceed \$251,020.00. If approved, this will be paid out of the *Water/Sewer Fund*.

Action Needed



STATE OF TEXAS



PROFESSIONAL ENGINEERING SERVICES CONTRACT

This Agreement is made and entered into in Rockwall County, Texas, between City of Rockwall, Texas ("CITY"), a municipal corporation and political subdivision of the State of Texas, acting by and through its City Manager and Birkhoff, Hendricks and Carter, L.L.P., ("ENGINEER"), located at 11910 Greenville Avenue, Suite 600, Dallas, Texas, Engineers duly licensed and practicing under the laws of the State of Texas.

WHEREAS, CITY desires to engage Engineer as an independent contractor to render certain technical and professional services necessary for performing:

PROFESSIONAL ENGINEERING SERVICES for the S.H. 276 Utility Relocations project.

NOW, THEREFORE, for and in consideration of the mutual covenants and agreements contained herein, the Parties hereby agree as follows:

1. Scope of Work

Engineer agrees to perform professional engineering services as specifically defined in this Contract as Attachment "A" and as authorized by CITY. Specifically, Engineer shall perform Professional services as requested by CITY and defined in Attachment "A".

The Parties by mutual agreement through contract amendments may provide for additional technical and professional services to be performed under the basic general terms and conditions of this Contract. CITY reserves the right to enter into another agreement with other engineering firms to provide the same or similar professional services during the term of this Contract for different projects.

2. <u>Compensation & Term of Agreement</u>

Cost for such services will be an amount not to exceed Two Hundred Fifty-One Thousand Twenty dollars (\$251,020.00) and billed in accordance with the payment schedule provided in Attachment "B". Engineer is not authorized to perform any work beyond the limited not to exceed amount without authorized written approval by CITY.

The term of this Agreement shall commence upon execution of this agreement and follow the schedule described in Attachment "C". In the event of termination, Engineer will assist the CITY in arranging a smooth transition process. However, Engineer's obligation to provide services to the CITY will cease upon the effective date of termination, unless otherwise agreed in writing.

3. Method of Payment

CITY shall pay Engineer its fees based on the presentation by Engineer to CITY of a correct monthly statement for all the amounts earned under the Contract together with reasonable supporting documentation verifying the accuracy of the fees and expenses. CITY shall then pay Engineer its fee within thirty (30) days after presentation of the accurate monthly statement by Engineer to CITY. CITY is a State sales and use tax exempt political subdivision of the State of Texas. All records supporting payment shall be kept in the offices of Engineer for a period of not less than three (3) years and shall be made available to CITY for inspection, audit or copying upon reasonable request.

4. Engineer's Standard of Care

Engineer shall provide its services under this Contract with the same degree of care, skill and diligence as is ordinarily provided by a professional Engineer under similar circumstances for a similar project. Engineer represents that it has the capability, experience, available personnel, and means required to perform the services contemplated by this Contract. Services will be performed using personnel and equipment qualified and/or suitable to perform the work requested by the CITY. CITY retains the right to report to Engineer any unsatisfactory performance of Engineer personnel for appropriate corrective action. Engineer shall comply with applicable federal, state, and local laws in connection with any work performed hereunder.

Engineer will seek written CITY approval to accept any contract or perform any services for any person, entity, or business working on this project. CITY may waive this potential conflict, but such waiver is at CITY's sole discretion and its decision shall be final.

5. Ownership of Documents

As part of the total compensation which CITY has agreed to pay Engineer for the professional services to be rendered under this Contract, Engineer agrees that hard copies of all finished and unfinished documents, data, studies, surveys, drawings, specifications, field notes, maps, models, photographs, preliminary reports, reports, bid packet/construction contract documents/advertisement for bids incorporating any CITY standard provisions provided by Engineer, will remain the property of the CITY. Engineer will furnish CITY with paper and electronic copies, to the extent they are available, of all of the foregoing to facilitate coordination, however, ownership of the underlying work product shall remain the intellectual property of the Engineer. Engineer shall have the right to use such work products for Engineer's purposes. However, such documents are not intended to be suitable for reuse by CITY or others on extension of the Project or on any other project. Any reuse without the express written consent of the Engineer will be at reuser's sole risk and without liability or legal exposure to the Engineer, and CITY to the extent allowed by law, shall hold harmless the Engineer from all claims, damages, losses, expenses, and costs, including attorneys' fees arising out of or resulting from the reuse of said documents without the Engineer's consent. The granting of such consent will entitle the Engineer to further compensation at rates to be agreed upon by CITY and the Engineer. The above notwithstanding, Engineer shall retain all rights in its standard drawing details, designs, specifications, databases, computer software and any other proprietary and intellectual property information provided pursuant to this Contract, whether or not such proprietary information was modified during the course of providing the services.

6. Insurance

A. Engineer agrees to maintain Worker's Compensation and Employer's Liability Insurance to cover all of its own personnel engaged in performing services for CITY under this Contract in at least the following amounts:

Workmen's Compensation – Statutory Employer's Liability – \$100,000 Bodily Injury by Disease - \$500,000 (policy limits) Bodily Injury by Disease - \$100,000 (each employee)

B. Engineer also agrees to maintain Commercial General Liability, Business Automobile Liability, and Umbrella Liability Insurance covering claims against Engineer for damages resulting from bodily injury, death or property damages from accidents arising in the course of work performed under this Contract in not less than the following amounts:

\$2,000,000 General aggregate limit

\$1,000,000 each occurrence sub-limit for all bodily injury or property damage incurred all in one occurrence

\$1,000,000 each occurrence sub-limit for Personal Injury and Advertising

- C. Engineer shall add CITY, its City Council members and employees, as additional insureds on all required insurance policies, except worker's compensation, employer's liability and errors and omissions insurance. The Commercial General Liability Policy and Umbrella Liability Policy shall be of an "occurrence" type policy.
- D. Engineer shall furnish CITY with an Insurance Certificate on the date this Contract is executed and accepted by CITY, which confirms that all above required insurance policies are in full force and effect.
- E. Engineer agrees to maintain errors and omissions professional liability insurance in the amount of not less than one million dollars (\$1,000,000) annual aggregate, on a claims made basis, as long as reasonably available under standard policies.

7. INDEMNIFICATION

ENGINEER SHALL INDEMNIFY AND SAVE HARMLESS THE CITY AND ITS CITY COUNCIL MEMBERS AND EMPLOYEES FROM SUITS, ACTIONS, LOSSES, DAMAGES, CLAIMS, OR LIABILITY, INCLUDING WITHOUT LIMITING THE GENERALITY OF THE FOREGOING, ALL EXPENSES OF LITIGATION, COURT COSTS, AND REASONABLE ATTORNEY'S FEES FOR INJURY OR DEATH TO ANY PERSON, OR INJURY TO ANY PROPERTY, RECEIVED OR SUSTAINED BY ANY PERSON OR PERSONS OR PROPERTY, TO THE EXTENT CAUSED BY THE NEGLIGENT ACTS OF ENGINEER OR ITS AGENTS OR EMPLOYEES, IN THE EXECUTION OF PERFORMANCE OF THIS CONTRACT.

ENGINEER'S TOTAL LIABILITY TO CITY FOR ANY LOSS OR DAMAGES FROM CLAIMS ARISING OUT OF, OR IN CONNECTION WITH, THIS CONTRACT FROM ANY CAUSE INCLUDING ENGINEER'S STRICT LIABILITY, BREACH OF CONTRACT, OR PROFESSIONAL NEGLIGENCE, ERRORS AND OMISSIONS SHALL-NOT EXCEED ONE MILLION DOLLARS (\$1,000,000). NEITHER PARTY TO THIS AGREEMENT SHALL BE LIABLE TO THE OTHER PARTY OR ANY THIRD PARTY CLAIMING THROUGH THE OTHER RESPECTIVE PARTY, FOR ANY SPECIAL, INCIDENTAL, INDIRECT, PUNITIVE, LIQUIDATED, DELAY OR CONSEQUENTIAL DAMAGES OF ANY KIND INCLUDING BUT NOT LIMITED TO LOST PROFITS OR USE OF PROPERTY, FACILITIES OR RESOURCES, THAT MAY RESULT FROM THIS AGREEMENT, OR OUT OF ANY GOODS OR SERVICES FURNISHED HEREUNDER.

8. Addresses for Notices and Communications

CITY
Amy Williams, P.E.
Director of Public Works/City Engineer
City of Rockwall
385 S. Goliad Street
Rockwall, Texas 75087

ENGINEER
Derek B. Chaney, P.E., R.P.L.S.
Partner
Birkhoff, Hendricks & Carter, L.L.P.
11910 Greenville Ave., #600
Dallas, Texas 75243

All notices and communications under this Contract shall be mailed or delivered to **CITY** and **Engineer** at the above addresses.

9. Successors and Assigns

CITY and Engineer each binds itself and its successors, executors, administrators and assigns to the other parties of this Contract and to the successors, executors, administrators and assigns of such other parties, in respect to all covenants of this Contract. Except as noted in the first part of this Paragraph, neither CITY nor Engineer shall assign, sublet or transfer its interest in this Contract without the written consent of the other. Nothing herein shall be construed as creating any personal liability on the part of any officer, council member, employee or agent of any public body which is a party hereto.

10. Termination for Convenience of the Parties

Engineer and CITY may terminate this Contract for their convenience at any time by giving at least thirty (30) days notice in writing to each other. If the Contract is terminated by CITY and/or Engineer as provided herein, Engineer will be paid for the Work provided and expenses incurred up to the termination date, if such final compensation is approved by CITY, in its sole discretion. If this Contract is terminated due to the fault of Engineer, Paragraph 10 hereof, relative to Termination for Cause, shall apply.

11. Changes

CITY may, from time to time, request changes in the Scope of Work of Engineer to be performed hereunder. Such changes, including any increase or decrease in the amount of Engineer's compensation, or time for performance, which are mutually agreed upon by and between CITY and Engineer, shall be incorporated in written amendments to this Contract. Any subsequent contract amendments shall be executed by the City Manager or other authorized representative as designated by the City Manager or City Council.

Any alterations, additions or deletions to the terms of this Contract, including the scope of work, shall be by amendment **in writing** executed by both CITY and Engineer.

13. Reports and Information

Engineer, at such times and in such forms as **CITY** may reasonably require, and as specified in the Scope of Work or in additional Contract Amendments shall furnish **CITY** periodic reports pertaining to the Work or services undertaken pursuant to this Contract, the cost and obligations incurred, or to be incurred in connection therewith, and any other matter covered by this Contract.

14. Entire Agreement

This Contract and its Attachments and any future Contract Amendments constitute the entire agreement, and supersede all prior agreements and understandings between the parties concerning the subject matter of this Contract.

15. Waiver

The failure on the part of either party herein at any time to require the performance by the other party, of any portion of this Contract, shall not be deemed a waiver of, or in any way affect that party's rights to enforce such provision, or any other provision. Any waiver by any party herein of any provision hereof, shall not be taken or held to be a waiver of any other provision hereof, or any other breach hereof.

16. Severability

The invalidity or unenforceability of any provision of this Contract shall not affect the validity or enforceability of any other provision of this Contract.

17. Survival

Any and all representations, conditions and warranties made by Engineer under this Contract are of the essence of this Contract and shall survive the execution, delivery and termination of it.

18. Governing Powers and Law

Both Parties agree and understand that the City does not waive or surrender any of its governmental powers by execution of this Agreement. To that end, the parties further understand that this agreement shall not be considered a contract for goods or services under Texas Local Government Code, Section 271.151 and Contractor waives any right or entitlement granted said provisions. This Contract is governed by the laws of the State of Texas and all obligations of the parties under this Contract are performable in Rockwall County, Texas.

19. Attorney's Fees

If it is necessary for either Party herein to file a cause of action at law or in equity against the other Party due to: (a) a breach of this Contract by the other Party and/or (b) any intentional and/or negligent act or omission by the other Party arising out of this Contract, the non-breaching or non-negligent Party shall be entitled to reasonable attorney's fees and costs, and any necessary disbursements, in addition to any other relief to which it is legally entitled.

20. State or Federal Laws

This Contract is subject to all applicable federal and state laws, statutes, codes, and any applicable permits, ordinances, rules, orders and regulations of any local, state or federal government authority having or asserting jurisdiction, but nothing contained herein shall be construed as a waiver of any right to question or contest any such law, ordinance, order, rule or regulation in any forum having jurisdiction.

EXECUTED in triplicate original	s on this 6th day of May 2021.	
	BIRKHOFF, HENDRICKS & CARTER, L.I A Texas Limited Liability Partnership TPBE Firm No. 526 TBPLS Firm No. 100318-00	L.P.
	By: Name: Derek B. Chaney, P.E., R.P.L.S. Title: Partner	
EXECUTED in triplicate originals	s on this day of	_ 2021.
ATTEST:	City of Rockwall, Texas	
	Mary Smith Interim City Manager	

ATTACHMENT "A"

Scope of Services

S.H. 276 Utility Relocations (from F.M. 549 to Rochelle Road)

Project Description:

The City of Rockwall (City) desires to engage the services of Birkhoff, Hendricks and Carter (Consultant) to conduct an engineering evaluation of utility conflicts and provide the necessary engineering design, bidding and construction administration services in connection with the S.H. 276 Utility Relocations project.

The Consultant proposes to evaluate the potential and expected conflicts between the City's existing water and sanitary sewer utilities along, within and crossing S.H. 276 as required to accommodate the improvements associated with the widening of S.H. 276 from a 2-lane to a 4-lane highway as proposed by the Texas Department of Transportation (TxDOT). The scope of work herein considers the section of the TxDOT S.H. 276 improvements from F.M. 549 to Rochelle Road.

A conceptual evaluation of utility conflicts has been completed by the Consultant to identify the limits of major linear utility relocations. The scope of the engineering evaluation of utility conflicts proposes to refine the conceptual utility relocations and identify additional conflicts and any recommended relocations resulting from existing utility crossings of proposed roadway, storm drainage pipes and structures, bridge improvements. The improvements to S.H. 276 proposed by TxDOT are shown by the following documents provided by the City.

• 100% Plans for Utility Relocations, prepared by PGAL, dated July 16, 2020

The location map below identifies the project limits and the proposed conceptual utility relocations.



BASIC SERVICES

1. Utility Conflict Evaluation

- 1.1. Project Management
- 1.1.1. Conduct project kickoff meeting with Consultant's Project Manager and City Staff.
- 1.1.2. Prepare and send Project Status Update (PSU) to City's Project Manager on monthly basis. PSU will summarize work completed in previous period, work in progress and/or anticipated to be completed in next period, actions or information needed from City, and a Project schedule update. PSU will be attached to the monthly invoice.
- 1.1.3. Prepare and submit project schedule to City staff.

1.2. Utility Conflict Evaluation

- 1.2.1. Review the TxDOT 100% Plans for Utility Relocations for the S.H. 276 Improvements, from F.M. 549 to Rochelle Road and compare with the known locations of the City's existing water and sanitary sewer lines. Review to include comparison of elevations of known existing utilities with those of proposed storm drainage pipes and structures, roadways, and bridge and bridge support structures (e.g., piers).
- 1.2.2. Consultant will coordinate with TxDOT and their engineering consultant, PGAL, to obtain topographic survey, SUE data, R.O.W. maps, and most current engineering design plans (all in digital CAD format).
- 1.2.3. Review construction record drawings, and other pertinent information related to proposed project provided by the City.
- 1.2.4. Review City master plans, design standards, specifications, and construction details that may impact the design. Review of documents will include, but not limited to, the following:
 - (a) City of Rockwall Wastewater Master Plan
 - (b) City of Rockwall Water Master Plan
 - (c) City of Rockwall Standards of Design and Construction
- 1.2.5. Develop roll plot showing the existing right-of-way (ROW), proposed ROW, proposed TxDOT improvements (based on TxDOT provided Electronic Plans), property lines, known easements, and known water and sanitary sewer utilities, in the vicinity of the affected utility corridor.
- 1.2.6. Review the most current update to the City of Rockwall Water and Wastewater System Master Plans and associated hydraulic models (maintained by the Consultant) to evaluate potential for combining existing parallel utilities, or oversizing of utilities to accommodate the buildout design requirements
- 1.2.7. Develop a proposed preliminary utility relocation plan for the City's existing water and sanitary sewer lines in accordance with the TxDOT Utility Accommodation Policy. Establish preliminary alignments for proposed relocations using the City's ArcGIS database of utilities, available construction record drawings, and digital files provided by TxDOT. If necessary, coordinate SUE/Potholing at key crossings to be performed by the Consultant's sub-contractor.
- 1.2.8. Identify potential land rights needed based on preliminary plan for proposed utility relocations.
- 1.2.9. Formulate a preliminary engineer's opinion of probable cost for the project based on the preliminary utility relocation plan, including the cost of this evaluation, land rights and the acquisition fees, legal fees, field surveying, geotechnical evaluation, subsurface utility exploration, construction inspection services, and professional engineering fees.

- 1.2.10. Develop a project schedule including design phase, land rights acquisition (by City), bidding phase and construction phase elements.
- 1.2.11. Prepare a letter report summarizing findings and recommendations developed during the evaluation and submit to the City for review.
- 1.2.12. Conduct a meeting with City Staff to review and present findings from the evaluation.
- 1.2.13. Address any comments from City's review of letter report and submit revised letter report to the City.
- 1.2.14. If necessary, assist the City with preparation of the TxDOT Utility Agreement, including the necessary forms and supporting exhibits.
- 1.2.15. If necessary, attend one meeting with the City and TxDOT.

2. Final Design Phase

- 2.1. Project Management
 - 2.1.1. Conduct progress meetings at 60% and 90% completion to monitor the development of the project regarding project status, coordination issues and discuss City review comments of the plans.
 - 2.1.2. Prepare and send PSU to City's Project Manager on monthly basis via progress report attached to monthly invoices. PSU will summarize work completed in previous period, work in progress and/or anticipated to be completed in next period, actions or information needed from City, and a project schedule update.
 - 2.1.3. Conduct up to two (2) project site visits.

2.2. Submittals

- 2.2.1. Submit 60% and 90% progress submittals to the City for review and comment. The following will be required for each submittal:
 - (a) Construction Plans
 - i. Two (2) Full Size copies 22-inch x 34-inch
 - ii. Two (2) Half Size copies 11-inch x 17-inch
 - iii. Electronic PDF copy
 - iv. Electronic PDF copy- Scanned City comments previous submittal
 - (b) Engineer's Opinion of Probable Construction Cost
 - i. Two (2) Copies and electronic PDF copy
 - (c) 90% only Project Specifications and Bidding Documents
 - i. Two (2) Copies and electronic PDF copy

2.3. Construction Plans

- (a) Each plan sheet in the construction plans set will conform to the Engineering Drawing Requirements set forth in the City of Rockwall's Standards of Design and Construction.
- (b) Plan sheets will include additional documentation, notation, and clarification required by the City's Project Manager.
- (c) Each stage of the construction plan review process will address City comments from previous submittals.
- (d) Following is a table of the required construction plan sheets and at which submittals they are required.

Plan Sheets	60%	90%
Cover Sheet w/ Location Map and Sheet Index	X	X
Legend Sheet	X	X
General Notes Sheet	X	X
Horizontal/Vertical Coordinate Control Sheet (1"=40' scale)	X	X
Temporary Water Bypass Plan (no greater than 1"=100'scale)		X
Temporary Sewage Bypass Plan (no greater than 1"=100'scale)		X
Erosion Control Plans (1"=40' scale)		X
Water Line Plan/Profiles (1"=20"H, 1'=5"V scale)	X	X
Sanitary Sewer Plan/Profiles (1"=20'H, 1'=5'V scale)	X	X
Restoration Plan (1"=40' scale)		X
Construction Sequencing & Access Plan (no greater than 1"=100'scale)		X
Construction Details		X

- (e) Prepare plan-profile sheets for the proposed water and sanitary sewer relocations at a scale of not less than 1"= 40' on 11"x17" sheet size.
- (f) Locate new fire hydrants, main line isolation valves and branch line (lateral) isolation valves at same locations as existing and new locations if requested by the City.
- (g) Show approximate horizontal and vertical location of utility crossings along the proposed alignment from record drawings and field surveys of manholes.
- (h) Identify existing water meters and services lines to be transferred to proposed water lines.
- (i) Develop and prepare temporary water bypass plan and requirements for providing temporary water feed to the Timbercreek Subdivision. Bypass plan will be shown at a scale of not less than 1"=100" on 11"x17" sheet size.
- (j) Develop and prepare temporary sewage bypass plan and requirements for bypassing of force main flows during construction. Provide conceptual layout of proposed bypass plan, including determination of bypass flow amounts, suction, and discharge locations. Bypass plan will be shown at a scale of not less than 1"=100' on 11"x17" sheet size.
- (k) Identify existing sanitary sewer cleanouts and service laterals to be transferred to proposed sanitary sewer.
- (1) Review FEMA flood plain mapping to determine approximate elevation of 100-year floodplain along the route. If necessary, design improvements to raise existing manhole rim elevations above flood plain elevation.
- (m) Design connections of proposed water and sanitary sewer lines to the existing water distribution and wastewater collection systems.
- (n) Prepare construction sequencing and access plans.
- (o) Prepare erosion control plans.
- (p) Prepare restoration plan to identify required replacement limits of pavement, sidewalk, driveway, irrigation, and revegetation.
- (q) Select applicable City standard construction details and incorporate into the plans. Prepare additional details as required.
- (r) Complete QA/QC review of the 60%, 90% and 100% plans.

2.3 Franchise Utility Coordination

- (a) Obtain list of franchise utility contacts from the City. (60%)
- (b) Provide electronic PDF set of preliminary construction plans adequate for franchise utility relocation via email to each franchise utility for their review.

- Request each franchise utility to mark up the plans to show the size, type and location of their existing and proposed utilities. (60%)
- (c) If required, attend up to two (2) franchise utility coordination meetings hosted by the City.
- (d) Notify the City if franchise utility relocations are required. (90%)
- (e) Conduct coordination with the franchise utilities if any relocations are required. (90%)
- 2.4 Specifications/Construction Contracts (90%)

Prepare general notes, specifications, and bidding documents in accordance with City of Rockwall requirements. Identify and prepare special specifications and/or special provisions applicable to the project. Prepare proposal and bid schedule of applicable items.

- 2.4.1 Contract documents will include the following:
 - (a) City of Rockwall standard construction contract forms
 - (b) Notice to bidders
 - (c) Special instructions to bidders
 - (d) Bid Schedule (Bid-Tab) Electronic for Bidding
 - (e) Standard construction contract
 - (f) Performance bond
 - (g) Payment bond
 - (h) Maintenance bond
 - (i) Certificate of insurance
 - (i) General conditions
 - (k) Special conditions
 - (1) Technical specifications
 - (m) Bid Item Descriptions
 - (n) Permits for work as may be required from the TxDOT
- 2.6 Engineer's Opinion of Probable Construction Cost (60%, 90% and 100%)
 Generate tabulation of proposed quantities of work and formulate an engineer's opinion of probable construction cost based on historic bidding data of similar projects.
- 2.5 Consultant to coordinate with TxDOT on items related to the project crossing or being adjacent to the TxDOT right-of-way. If necessary, provide one construction plan submittal at 60% completion and assist City with permit submittals as required to achieve acceptance of proposed improvements.

3. Bidding Phase

- 3.1 Furnish the City with one 11-inch x 17-inch set of final construction plans, and one set of final Bidding Documents and Specifications for use during the bidding phase. Documents shall also be provided to the City in electronic PDF format.
- 3.2 City will be responsible for advertisement of the project in the Local Paper.
- 3.3 Consultant will upload plans and specifications to the project bidding distribution site CivCast.
- 3.4 Respond to contractor questions and provide design clarifications in Addenda format.
- 3.5 Attendance at the pre-bid meeting, if requested by the City.
- 3.6 The Consultant will prepare addenda to answer questions of the plans and specifications. The Consultant will provide the City with sealed, signed and dated addenda. The Consultant will upload the addenda to CivCast. All addenda will be posted a minimum of 24-hours before the bid opening.

- 3.7 The Consultant will respond to questions submitted from potential bidders and provided by the City to the Consultant a minimum of 72-hours before the bid opening.
- 3.8 Attendance at Bid Opening.
- 3.9 Complete tabulation of bids; checking for mathematical errors and unbalanced bids. Original bid documents to be returned to the City after tabulation.
- 3.10 Provide bid tabulation, in PDF format, to City via email and to Contractors who submitted bids via CivCast.
- 3.11 Obtain experience record and references from the apparent lowest bidder. Check references of apparent low bidder. Formulate opinion from information received and provide a letter of recommendation to the City for award of a construction contract.
- 3.12 Return Bid Bonds to bidders after award of contract.

4. Construction Phase

- 4.1 Conform construction plans and project specifications to addendums.
- 4.2 Pre-Construction Meeting: Prepare for and attend the Pre-Construction Meeting prior to commencement of Work at the Site. Consultant to provide the following quantities of plans and specifications for distribution at the Pre-Construction Meeting.
 - a) Half-size plans (11-inch x 17-inch) plans (15 Total)
 - 7 City (File, Engr. Dept. PM, Inspector, Sub-Inspector, Water, Wastewater, Streets/Drainage)
 - 4 Franchise Utility Company Reps. (AT&T, Atmos, TXU/ONCOR, Charter)
 - 3 Contractor/Sub-contractors
 - 1 Geotech/Materials Testing Lab
 - b) Full-size plans (24-inch x 36-inch) plans (5 Total)
 - 2 City (File and Inspector)
 - 3 Contractor/Subcontractors
 - c) Specification Books (7 Total)
 - 3 City (Engr. PM, Inspector, Sub Inspector)
 - 3 Contractor/Subcontractors
 - 1 Geotech/Materials Testing Lab
 - d) Plan Set "Approved for Construction" on CD.
- 4.3 Attend on-site construction observation meetings to observe progress, clarify design concepts and/or assist with solutions needed to overcome obstacles in construction (as applicable to scope of work) or to study and evaluate possible practical alternative solutions. Three (3) site visits are included in the budget.
- 4.4 When requested by the City, provide a memo of the site visit observations to the City.
- 4.5 Clarifications and Interpretations. Issue clarifications and interpretations of the Contract documents to City as appropriate. Field Orders authorizing variations from the requirements of the Contract Documents will be made by City from clarifications and interpretations made by the Consultant.
- 4.6 Shop Drawings and Samples. Review and take appropriate action in respect to Shop Drawings and Samples and other data which Contractor is required to Submit. Review of shop drawings will be completed by review of electronic PDF files provided by the Contractor. Consultant review and appropriate action will not extend to means, methods, techniques, equipment choice and usage, sequences, schedules, or procedures of construction or to related safety precautions and programs. Such appropriate action of the Consultant is limited to the following:
 - (a) No exceptions taken,

- (b) Revise and resubmit,
- (c) Make corrections noted, and
- (d) Rejected.
- 4.7 Substitutes and "or-equal". Evaluate and determine the acceptability of substitute or "or-equal" materials and equipment proposed by Contractor in accordance with the Contract documents, but subject to the provisions of applicable standards of state or local government entities. "Or-equal" acceptance by the Consultant will only be provided if the Consultant has experience with the substitution.
- 4.8 Limitation of Responsibilities. The Consultant shall not be responsible for the acts or omissions of any Contractor, or of any of their subcontractors, suppliers, or of any other individual or entity performing or furnishing the Work.
- 4.9 Construction Walk Through. Consultant shall be present at the City's construction walk through and will prepare a "punch/checklist" for the contractor to use to achieve final project acceptance.

ADDITIONAL SERVICES

The following scope items defined as additional services are those anticipated to be necessary to facilitate design of the project. These services will be performed on an as-need basis, and invoiced based on effort and expenses incurred.

5. Design Surveys

- 5.1 Consultant will prepare and send a "Request for Right of Entry for Surveying" and "Start of Engineering Design Notice" documents to property owners immediately adjacent to the proposed project route via regular U.S. Postal Service. Templates for documents and information for property owners will be provided by the City.
- 5.2 Conduct Property Research using Rockwall County records
 - 5.2.1 Obtain plat information from County records or as provided by the City.
 - 5.2.2 Gather existing right-of-way (ROW) and easement information from Rockwall County records, and other records provided by the City.
- 5.3 Consultant will submit request to Texas 811 for location of franchise utilities.
- 5.4 Consultant shall submit request for location of City Utilities by calling City Service Center at 972-771-7730.
- 5.5 Topographic and Design Survey
 - 5.5.1 Establish horizontal control points and temporary vertical control benchmarks in the vicinity of the proposed improvements.
 - 5.5.2 Perform field survey to identify and tie the horizontal and vertical location of relevant topographic elements. The field survey shall include, but is not limited to the following:
 - (a) Property boundary corner monumentation (that can be located)
 - (b) Sanitary sewer manholes (including flow line measure-down)
 - (c) Pavement, driveways, curbs, sidewalks, barrier free ramps, and signs.
 - (d) Storm sewer inlets, culverts, manholes, junction boxes and headwalls (including culvert sizes and flow line elevations)
 - (e) Top of bank, toe of bank and flow line of drainage channels/tributary.
 - (f) Utility vaults, water valves, water meters, wastewater cleanouts, sprinkler heads, utility poles, utility markers, and City and franchise utilities and markings
 - (g) Trees, including species and caliper (2-inch caliper and larger)

- (h) Landscape features, including planters, shrubs, rocks and borders
- (i) Buildings and permanent structures
- (j) Retaining walls, fences and screening walls (including material type)
- 5.6 Perform up to one site visit for the purposes of reviewing the results of field survey and determining the need for additional surveys.

6. Easement Document Preparation

- 6.1 Prepare easement documents (metes and bounds description and graphic exhibits) for proposed utility relocations or temporary construction easements if required by the project. A budget for preparation of fourteen (14) easement documents is included.
- 6.2 Consultant shall provide a Title Report or Title Info Letter for each property requiring a permanent easement. This report will be needed to verify ownership and any encumbrances (e.g., deeds of trust, unpaid tax liens, mechanic's liens, etc.) on the property that might affect the landowner's rights to grant the proposed easement to the City. A budget is included to provide title reports for fourteen (14) parcels. The City Attorney will draft the front-end language of easement documents. The easement will be filed by the City at the County before approval.
- 6.3 Individual parcel easement documents shall be prepared on 8.5-inch x 11-inch paper size, and both an electronic PDF copy and two (2) set of originals sealed, dated, and signed by a Registered Professional Land Surveyor shall be provided to the City.
 - 6.3.1 Graphic exhibits shall contain the following:
 - (a) Parcel number
 - (b) Area required
 - (c) Area remaining
 - (d) Legal description
 - (e) Current owner
 - (f) Any existing platted easements or easements filed by separate instrument including easements provided by utility companies.
 - (g) All physical features
 - 6.3.2 Metes and bounds descriptions of the easement parcel will be prepared and provided on a separate sheet from the graphic exhibit, and each type of easement shall be described separately.
- 6.4 The Consultant shall provide easement documents to the City and/or their assigned Land Rights Acquisition Agent.

7. Subsurface Utility Exploration (SUE) – Level A (Performed with a Sub-contractor)

7.1 If the project requirements dictate, SUE Quality Level A will be performed to identify the horizontal location and depth of the existing utilities. A budget for six (6) SUE locates is included.

EXPECTED CONTRACTING SERVICE FOR SUE LOCATES:

Axis Construction, LP 1331 Maxwell Road Haslet, TX 76052

8. Construction Record Drawing Preparation

8.1. Consultant shall prepare project "Record Drawings" based on information provided by the Contractor, and/or City as to the actual field placement of the work, including any changes or deletions. All documented field changes and revisions provided shall be shown and noted in the revision block. Revisions shall be drawn using accepted drafting standards and shall be clear and legible. Line work

and notes related to work deleted or changed shall be omitted from the Record Drawing. Record drawings shall be sealed, dated and signed by the Engineer of Record in accordance with the Texas Board of Professional Engineers Policy Advisory Opinion Regarding Record Drawings.

- 8.2. Consultant shall provide the following deliverables:
 - (a) Electronic copy of the record drawings shall be submitted on CD/DVD or flash drive in the following formats.
 - i. AutoCAD (.dwg) format
 - ii. Portable Document File (PDF) 400 dpi (min) (22-inch x 34-inch paper size)
 - (b) If applicable, an electronic copy of geotechnical reports, survey data, photographs, and exhibits used for the project, in .PDF or jpg format.
 - (c) Electronic copy of project specifications in Microsoft Word (.doc) and PDF format.

ATTACHMENT "B"

Payment Schedule

Compensation for Basic Services in Tasks 1-4 shall be on a lump sum basis. The tabulation below establishes the not to exceed amount for each category of contract service:

	<u>Task</u>	<u>Fee</u>
	BASIC SERVICES	
1.	Utility Conflict Evaluation	\$ 35,500.00
2.	Final Design Phase	\$ 93,100.00
3.	Bidding Phase	\$ 5,900.00
4.	Construction Administration Phase	\$ 13,300.00
	Basic Services Subtotal:	\$ 147,800.00
Con	npensation for additional services under Tasks 5-8 shall be on an hourly basis of sa	lary cost times
	ultiplier of 2.45 for time expended on the task. Field survey crew shall be based or	
	; inclusive of all equipment rentals and software licensing; plus, mileage charge at	the IRS
estal	plished rate. Expenses shall be at invoice cost times a multiplier of 1.15.	
	ADDITIONAL SERVICES	
5.	Design Surveys	\$ 17,900.00
6.	Easement Document Preparation	\$ 52,500.00
7.	Subsurface Utility Exploration (SUE)	\$ 7,300.00
8.	Construction Record Drawing Preparation	\$ 2,700.00
	Additional Services Subtotal*	\$ 80,400.00
	ENGINEERING SERVICES CONTINGENCY**(To be 10% of Services)	\$ 20,820.00
	**(This service is a miscellaneous amount to be used at the discretion of the City for	
	additional Services outside of the scope of the contract. This item will be controlled	
	by the City and will only be used if the City chooses. The Engineer has no right or	
	guarantee to the use of this Contingency) Project Total*	\$ 251,020.00
	1 Toject Total	\$ 431,040.00

Fees that are Lump Sum for each task and will be invoiced monthly based upon the overall percentage of services performed.

ATTACHMENT "C"

Project Schedule

Notice to Proceed (NTP)	May 2021
Submit Draft of Utility Conflict Evaluation	July 2021
Submit Final Utility Conflict Evaluation to City	August 2021
Begin Design Phase	August 2021
Conduct Field Surveys	August 2021
Submit 60% Preliminary Plans to City for Review	November 2021
Submit 90% Preliminary Plans & Specs to City for Review	February 2022
Submit 100% Final Plans & Specifications	March 2022
Advertise Project for Bids	March 2022
Construction Contract Award	April 2022
Construction (Assumes 180 Calendar Days)	May – October 2022

ATTACHMENT "D"

Sub-Consultants

The Sub-Consultants anticipated for the work included in the scope of services for this project are as follows.

Subsurface Utility Exploration: Axis Construction, LP

1331 Maxwell Road Haslet, TX 76052 Joe Swinnea, President



MEMORANDUM

TO: Mary Smith, Interim City Manager

CC: Honorable Mayor and City Council

FROM: Amy Williams, P.E., Director of Public Works/City Engineer

DATE: May 17, 2021

SUBJECT: CONSTRUCTION CONTRACT FOR THE HEATH STREET PUMP STATION

IMPROVEMENTS PROJECT

Attachments
Location Map
Bid Tabulation
Engineer's Letter

Summary/Background Information

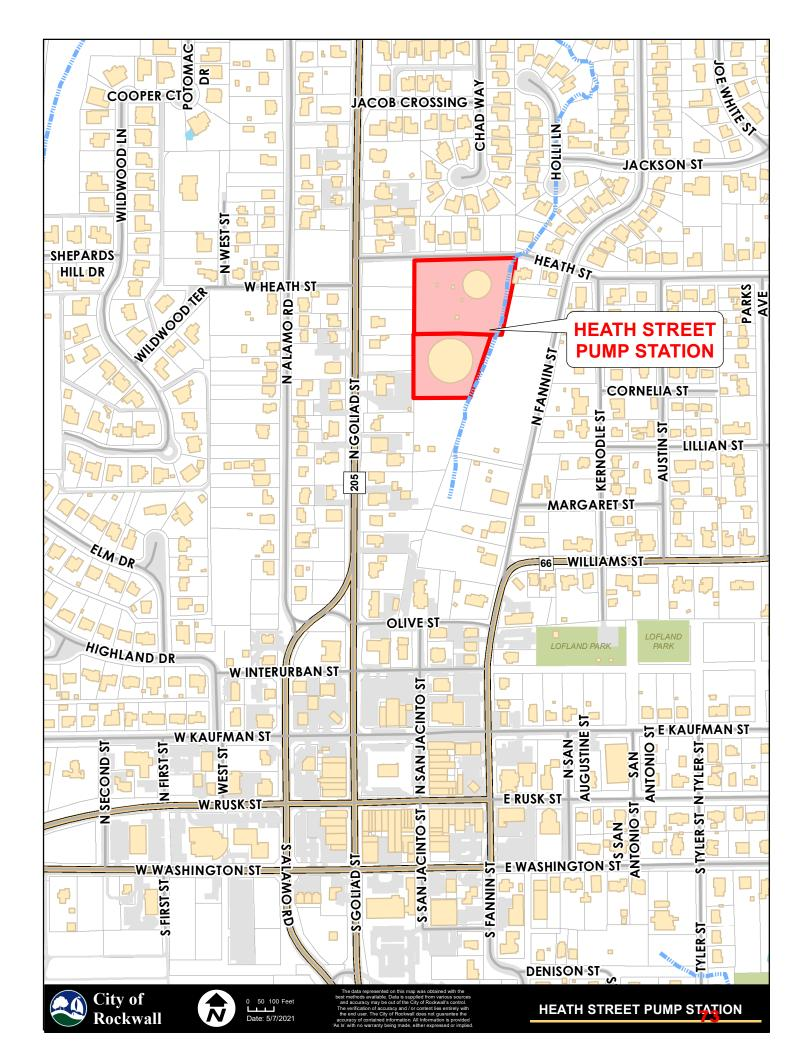
An evaluation of the Heath Street Pump Station capabilities was completed in the 2019 Water System Master Plan Update. Based on these findings, the pump station currently has six (6) existing pumps. The electrical system supporting these pumps, including the standby emergency generator, has reached the end of its useful life. Some of this equipment is located in areas that are not air-conditioned/heated which makes it susceptible to weather conditions and temperature fluctuations. This has aided in reducing performance and has shortened the life span of these systems. Currently, the existing electrical system and standby emergency generator can only support running two of the six (6) existing pumps, leaving four (4) pumps underutilized. During the recent freeze in February of this year, the Heath Street Pump Station was the only station to stop functioning due to the inclement weather. Staff should note that acquisition of replacement parts has become difficult for the Public Work Department to source.

In the *Master Plan Hydraulic Analysis*, it was determined five (5) of the six (6) pumps are needed to provide the necessary flow and pressure to the City of Rockwall's Downtown area to support peak demands and fire flows. With the proposed improvements to the Heath Street Pump Station, the City can provide sufficient pumping capacity utilizing five (5) of the six (6) pumps, even during a power outage. This will bring the pump station into compliance with TCEQ regulations for firm pumping capacity. Upgrading the Heath Street Pump Station also prolongs the need for the future Hays Pump Station until approximately 2035.

The City hired Birkhoff, Hendricks & Carter, L.L.P. to provide the engineering design and specifications for the *Heath Street Pump Station Improvements Project* Staff received five (5) bids for these construction projects through the bidding process which opened up on April 20, 2021. The low bidder was Crescent Construction, Inc. with a bid of \$2,777,000.00. The engineering consultants have verified the references for Crescent Construction, Inc. and provided a letter of recommendation.

Staff requests the City Council consider approving the construction contract for the *Heath Street Pump Station Improvements Project*, and authorize the Interim City Manager to execute a contract with Crescent Construction, Inc in an amount of \$2,777,000.00 to be paid for out of the *Water/Sewer Funds*.

Action Needed



City of Rockwall Heath Street Pump Station Site and Electrical Improvements CIP-WT2020-001

BID SUMMARY Bids Received at 2:00 p.m., Tuesday, April 20, 2021

	Contractor		al Bid Amount hedules A + B	Total Bid Amount Schedules A + B + C			
1.	Crescent Constuctors, Inc. 2560 Technology Drive Ste 400 Plano, Texas 75074 David 972-422-0014 david@crescentconstructors.com	<u>\$</u>	2,547,000.00	\$	2,777,000.00		
2.	Rey-Mar Construction 3416 Reed Street Fort Worth, Texas 76119 David Martinez 817-535-0153 david@reymarconstruction.com	\$	2,778,783.00	\$	2,983,503.00		
3.	Dake Construction 2200 Smith Barry Road Ste 150 Pantego, Texas 76013 R. Scott Lewis 817-303-7111 slewis@dakeconstruction.net	\$	2,774,158.00	\$	3,022,058.00		
4.	MELA Contracting, Inc. 430 Lakeview Road Rhome, Texas 76078 Paul Mendoza 972-347-5260 paul@melacontracting.com	<u>\$</u>	2,895,000.00	\$	3,145,000.00		
5.	Gracon Construction, Inc. P.O. Box 360039 Dallas, Texas 75336 Kenneth Graves 972-222-8583 kgraves@gracon.biz	<u>\$</u>	3,101,225.00	\$	3,491,225.00		

Project:	TABULATION OF BIDS Date: April 21, 2021 Project: City of Rockwall BIRKHOFF, HENDRICKS & CARTER, L.L.P.		Crescent Co 2560 Technolo Plano, T	BID OF Crescent Constuctors, Inc. 2560 Technology Drive Ste 400 Plano, Texas 75074		*	ruction treet s 76119	Dake Co 2200 Smith Ba Pantego, T	onstruction rry Road Ste 150 Cexas 76013	MELA Con 430 Lake Rhome, T	O OF ntracting, Inc. eview Road Texas 76078	Gracon Con P.O. Bo Dallas, Te	O OF struction, Inc. x 360039 exas 75336	
	Heath Street Pum CIP-WT2020-00		n Site and Electrical Improvements PROFESSIONAL ENGINEERS Dallas, Texas	II .	avid 22-0014	David 817-5	Martir 535-015			tt Lewis 03-7111		Mendoza 47-5260		n Graves 22-8583
				david@crescen	david@crescentconstructors.com		constr	ruction.com	slewis@daked	construction.net	paul@melace	ontracting.com	kgraves@	gracon.biz
Item	Approximate			Unit Bid		Unit Bid		i	Unit Bid		Unit Bid		Unit Bid	
No.	Quantities	Unit	Description	Price	Extension	Price	I	Extension	Price	Extension	Price	Extension	Price	Extension
			SCHEDULE A-BASE BID											
1	1	L.S.	For mobilization, Bonds, Insurance and Shop Drawings (max 5% of contract)	\$135,000.00	\$ 135,000.00	\$126,000.00	\$	126,000.00	\$75,900.00	\$ 75,900.00	\$130,000.00	\$ 130,000.00	\$143,000.00	\$ 143,000.00
			For Civil Site Demolition (Sheet 4), Including Removal and Disposal of Existing Chain Link											
2	1	L.S.	Fences, Gates, 12" and 16" Water Lines, Cutting and Plugging Existing Water Lines,	\$50,000.00	\$ 50,000.00	\$48,000.00	\$	48,000.00	\$16,700.00	\$ 16,700.00	\$50,000.00	\$ 50,000.00	\$35,000.00	\$ 35,000.00
			For Electrical Site Demolition (Sheet 19), Including Removal and Disposal of Existing Un-used											
3	1	L.S.	Electrical Concrete Pads, Electrical Building and Foundation, Generator Pad and Generator, Light	\$70,000.00	\$ 70,000.00	\$40,000.00	\$	40,000.00	\$29,000.00	\$ 29,000.00	\$40,000.00	\$ 40,000.00	\$60,000.00	\$ 60,000.00
4	,	1.0	For Furnishing all Labor Materials, Tools and Equipment for the Heath Street Pump Station	61 210 000 00	\$ 1.218.000.00	61 222 200 00		1 222 200 00	61 450 000 00	6 1 450 000 00	61.050.000.00	¢ 1.050.000.00	61 122 000 00	6 1 122 000 00
4	1	L.S.	Electrical Improvements, Including Motor Control Centers, Transformers, Automatic Transfer For Furnishing all Labor Materials, Tools and Equipment for the Heath Street Pump Station	\$1,218,000.00	\$ 1,218,000.00	\$1,323,300.00	3	1,323,300.00	\$1,450,000.00	\$ 1,450,000.00	\$1,030,000.00	\$ 1,050,000.00	\$1,123,000.00	\$ 1,123,000.00
5	1	L.S.	General Site Drainage, Grading and Utility Locates	\$25,000.00	\$ 25,000.00	\$12,000.00	\$	12,000.00	\$52,700.00	\$ 52,700.00	\$101,683.00	\$ 101,683.00	\$26,000.00	\$ 26,000.00
	1	L.D.	Furnish & Install 600 kW Standby Generator, including Sound Enclosure, Load Bank, Testing &	\$23,000.00	Ψ 25,000.00	\$12,000.00	Ψ	12,000.00	\$32,700.00	\$ 52,700.00	\$101,005.00	Ψ 101,003.00	\$20,000.00	20,000.00
6	1	L.S.	Making the Generator Fully Functional & Operational	\$200,000.00	\$ 200,000.00	\$176,000.00	\$	176,000.00	\$220,000.00	\$ 220,000.00	\$165,000.00	\$ 165,000.00	\$248,000.00	\$ 248,000.00
			For Furnishing & Placing Reinforced Concrete Electrical Room and Generator Structural								-		·	
7	95	S.Y.	Foundations and Transformer Pad (All electrical foundations including leave outs), Including	\$450.00	\$ 42,750.00	\$580.00	\$	55,100.00	\$800.00	\$ 76,000.00	\$1,750.00	\$ 166,250.00	\$1,220.00	\$ 115,900.00
			For Constructing 6" Reinforced Concrete Paving on 6" Flexible Base over Recompacted											
- 8	555	S.Y.		\$90.00	\$ 49,950.00	\$179.00	\$	99,345.00	\$100.00	\$ 55,500.00	\$55.00	\$ 30,525.00	\$153.00	\$ 84,915.00
9		0.37	For Furnishing & Placing 4" Reinforced Concrete Sidewalk on 6-in Flexible Base over a	#00.00		#240.00		15 040 00	670.00	6 521400	625.00	¢ 2210.00	#225.00	0 1405000
9	66	S.Y.	Recompacted Subgrade, Including Geotextile Fabric	\$80.00	\$ 5,280.00	\$240.00	3	15,840.00	\$79.00	\$ 5,214.00	\$35.00	\$ 2,310.00	\$225.00	\$ 14,850.00
10	20	Ea.	Furnish and Install Stationary Bollards	\$400.00	\$ 8,000.00	\$600.00	\$	12,000.00	\$365.00	\$ 7,300.00	\$300.00	\$ 6,000.00	\$1,000.00	\$ 20,000.00
11	22	L.F.	Construct Longitudinal Butt Joint at Existing Driveway and Proposed Concrete Pavement	\$45.00	\$ 990.00	\$100.00	\$	2,200.00	\$73.00	\$ 1,606.00	\$100.00	\$ 2,200.00	\$50.00	\$ 1,100.00
1.0	110			0.55.00		06400		7.616.00	0.7.00		#100.00	A 11.000.00	000.00	0.520.00
12	119	L.F.	Furnish and Install 6-ft Tall Chain Link Fence in Accordance with the Standard Details	\$55.00	\$ 6,545.00	\$64.00	\$	7,616.00	\$67.00	\$ 7,973.00	\$100.00	\$ 11,900.00	\$80.00	\$ 9,520.00
13	1	L.S.	Furnish & Install 24-ft Double Leaf Swing Gate in Accordance with the Standard Details	\$5,000.00	\$ 5,000.00	\$4,200.00	\$	4,200.00	\$3,400.00	\$ 3,400.00	\$5,000.00	\$ 5,000.00	\$3,500.00	\$ 3,500.00
			Remove and Replace Existing and Pump Control Valves and Couplings with New Thrust Harness,											
14	6	Ea.	Ductile Iron Pipe Spools and new 10" Swing Check Valves, Including all Fittings for each Pump,	\$14,000.00	\$ 84,000.00	\$13,000.00	\$	78,000.00	\$12,900.00	\$ 77,400.00	\$20,000.00	\$ 120,000.00	\$17,000.00	\$ 102,000.00
1.5	55	L.F.	Furnish & Install 16" Surge Line, Including all embedment and Fittings inside the Proposed Valve	6700.00	\$ 38,500.00	6700.00		20.500.00	6700.00	\$ 38,500.00	Ø1 200 00	\$ 66,000.00	#1.500.00	02.500.00
15	33	L.F.	Vault, from the 36" Connection to the 20" Connection	\$700.00	\$ 38,300.00	\$700.00	3	38,500.00	\$700.00	\$ 38,500.00	\$1,200.00	\$ 66,000.00	\$1,500.00	\$ 82,500.00
16	1	L.S.	For Piping Modification - Piping Modifications Location 1 - Relocate Existing 16" Water Line	\$35,000.00	\$ 35,000.00	\$47,000.00	s	47,000.00	\$26,800.00	\$ 26,800.00	\$60,000.00	\$ 60,000.00	\$82,000.00	\$ 82,000.00
			Furnish & Install 16" Butterfly Valve including 5-foot Diameter Flat-Top Precast Manhole			411,000	1	.,,,,,,,,,,,,,,,,,,,,,,,,,,,,,,,,,,,,,,	4=0,00000		400,000	4 00,00000	402,00000	* *************************************
17	2	Ea.	Including All Appurtenances	\$30,000.00	\$ 60,000.00	\$42,700.00	\$	85,400.00	\$36,900.00	\$ 73,800.00	\$65,000.00	\$ 130,000.00	\$55,000.00	\$ 110,000.00
			Furnish & Install 20" X 16" Tee and 20" Butterfly Valve, Including a 5-ft Diameter Flat-Top											
18	1	L.S.	Manhole on Existing 20" RCCP Discharge Header	\$40,000.00	\$ 40,000.00	\$60,000.00	\$	60,000.00	\$38,200.00	\$ 38,200.00	\$90,000.00	\$ 90,000.00	\$83,000.00	\$ 83,000.00
19	1	L.S.	Furnish & Install 36" X 16" Tee on RCCP Suction Line	\$50,000.00	\$ 50,000.00	\$55,000.00	\$	55,000.00	\$53,600.00	\$ 53,600.00	\$125,000.00	\$ 125,000.00	\$140,000.00	\$ 140,000.00
20	1	L.S.	Furnish and Install 16" Surge Anticipator Valve Inside Proposed Valve Vault	\$35,000.00	\$ 35,000.00	\$39,000.00	l _e	39,000.00	\$39,200.00	\$ 39,200.00	\$75,000.00	\$ 75,000.00	\$47,000.00	\$ 47,000.00
20	1	L.O.	Furnish & Install 10-ft X 8-ft Reinforced Concrete Precast Valve Vault, Including Hatch, Sump	\$55,000.00	φ 55,000.00	\$39,000.00	φ	39,000.00	φ59,∠00.00	9 39,200.00	\$75,000.00	ψ /3,000.00	φτ/,000.00	Ψ 47,000.00
21	1	L.S.	Pump, Sump Pump Piping and Appurtenances, Ladder, Vent, Link Seals on Wall penetrations,	\$65,000.00	\$ 65,000.00	\$75,000.00	\$	75,000.00	\$64,500.00	\$ 64,500.00	\$65,000.00	\$ 65,000.00	\$95,000.00	\$ 95,000.00
			For Piping Modification - Piping Modifications Location 2 - Furnish & Install 20" Butterfly Valve	1	,		Ħ	,	. ,	7		.,	,,,,,,,,,,,,,,,,,,,,,,,,,,,,,,,,,,,,,,,	
22	1	L.S.	including 5-foot Diameter Precast Manhole and manhole Appurtenances, 20" Discharge Header	\$35,000.00	\$ 35,000.00	\$68,000.00	\$	68,000.00	\$51,000.00	\$ 51,000.00	\$85,000.00	\$ 85,000.00	\$130,000.00	\$ 130,000.00
			Furnish and Install Chlorine Analyzer 4-inch SDR 35 PVC Effluent Line from Proposed Electrical	II .										
23	80	L.F.	Building to Existing Drain Line Manhole.	\$90.00	\$ 7,200.00	\$55.00	\$	4,400.00	\$65.00	\$ 5,200.00	\$50.00	\$ 4,000.00	\$200.00	\$ 16,000.00

Project:	City of Rockwall Heath Street Pum CIP-WT2020-00		TABULATION OF BIDS Date: April 21, 2021 BIRKHOFF, HENDRICKS & CARTER, L.L.P. PROFESSIONAL ENGINEERS Dallas, Texas	Crescent Co 2560 Technolo Plano, To Da 972-4:	BID OF Crescent Constuctors, Inc. 2560 Technology Drive Ste 400 Plano, Texas 75074 David 972-422-0014 david@crescentconstructors.com		O OF Construction eed Street Texas 76119 Martinez 35-0153	Dake Co 2200 Smith Ban Pantego, T R. Sco 817-30	nstruction rry Road Ste 150 exas 76013 tt Lewis 03-7111	MELA Co. 430 Lake Rhome, T Paul N 972-3	D OF ntracting, Inc. eview Road Fexas 76078 Mendoza 47-5260	BID OF Gracon Construction, Inc. P.O. Box 360039 Dallas, Texas 75336 Kenneth Graves 972-222-8583 kgraves@gracon.biz		
Item No.	1 ** 1		Description	Unit Bid Price	Extension	Unit Bid Price			Extension	paul@melacontracting.com Unit Bid Price Extension		Unit Bid Price	Extension	
24	1,496		Furnish, Place, Roll, Fertilize and Water Solid Sod, including 4" Top Soil	\$10.00		\$17.00	\$ 25,432.00	Price \$20.00		\$12.00	\$ 17,952.00	\$20.00	\$ 29,920.00	
25	1	L.S.	Furnish, Install, Maintain and Remove Erosion Control Devices as Shown on the Erosion Control	\$10,000.00		\$3,800.00	\$ 3,800.00	\$6,200.00	\$ 6,200.00	\$1,500.00	\$ 1,500.00	\$10,000.00	\$ 10,000.00	
26	1	L.S.	Design and Furnish Trench Safety and Shoring Plan	\$1,000.00	\$ 1,000.00	\$1,500.00	\$ 1,500.00	\$1,100.00	\$ 1,100.00	\$1,000.00	\$ 1,000.00	\$1,200.00	\$ 1,200.00	
27	1	L.S.	Furnish, Install, Maintain and Remove Trench Safety and Shoring Plan	\$1,065.00	\$ 1,065.00	\$9,000.00	\$ 9,000.00	\$10,100.00	\$ 10,100.00	\$1,000.00	\$ 1,000.00	\$1,200.00	\$ 1,200.00	
28	1	L.S.	For Oncor Charges for Primary Service Modifications (BID ALLOWANCE)	40,000.00	\$ 3,000.00	\$3,000.00	\$ 3,000.00	\$3,000.00	\$ 3,000.00	\$3,000.00	\$ 3,000.00	\$3,000.00	\$ 3,000.00	
29	1	Ea.	1" Service Tap on 16" Discharge Line, Including Meter Box and All Fittings for a Water Meter to be Installed by the City	\$2,000.00	\$ 2,000.00	\$3,600.00	\$ 3,600.00	\$3,600.00	\$ 3,600.00	\$5,000.00	\$ 5,000.00	\$2,000.00	\$ 2,000.00	
30	21	L.F.	Furnish and Install 1" HDPE Polytube (SDR 9) Service Line for Chlorine Analyzer, Including all embedment and Fittings	\$60.00	\$ 1,260.00	\$150.00	\$ 3,150.00	\$125.00	\$ 2,625.00	\$80.00	\$ 1,680.00	\$20.00	\$ 420.00	
31	1	Ea.	Construct Reinforced Concrete Valve Box Pad around Existing Valve Stack	\$500.00	\$ 500.00	\$800.00	\$ 800.00	\$700.00	\$ 700.00	\$6,000.00	\$ 6,000.00	\$600.00	\$ 600.00	
32	12	Ea.	Remove and Replace Exisitng Valve Stacks	\$500.00	\$ 6,000.00	\$1,300.00	\$ 15,600.00	\$535.00	\$ 6,420.00	\$3,000.00	\$ 36,000.00	\$3,300.00	\$ 39,600.00	
			SUBTOTAL		\$ 2,306,000.00		\$ 2,537,783.00		\$ 2,533,158.00		\$ 2,654,000.00		\$ 2,860,225.00	
			SCHEDULE B-CONTIGENCY											
100	1	L.S.	Construction Contingency (See Note 1 on Bid Summary Sheet)	\$241,000.00	\$ 241,000.00	\$241,000.00	\$ 241,000.00	\$241,000.00	\$ 241,000.00	\$241,000.00	\$ 241,000.00	\$241,000.00	\$ 241,000.00	
200	1	L.S.	SCHEDULE C-ADDITIVE ALTERNATE Electromagnetic Flanged 20-Inch Flow Sensor at Exiting Meter 1 and Meter 2 Locations, Including Transmitters, 8' x 10' Meter Vaults, Scada Connections and All Appurtenances (Lump Sum for 2 Locations)	\$230,000.00	\$ 230,000.00	\$204,720.00	\$ 204,720.00	\$247,900.00	\$ 247,900.00	\$250,000.00	\$ 250,000.00	\$390,000.00	\$ 390,000.00	
			SCHEDULE D-DEDUCTIVE ALTERNATE											
300	1	L.S.	Credit value for contractor to purchase and remove existing Cummings 300-KW Generator from the site	(\$2,500.00)	(\$2,500.00)	(\$2,000.00)	(\$2,000.00)	(\$4,000.00)	(\$4,000.00)	\$0.00	\$ -	(\$1,000.00)	(\$1,000.00)	
			SCHEDULE A + I	В	\$ 2,547,000.00		\$ 2,778,783.00		\$ 2,774,158.00		\$ 2,895,000.00		\$ 3,101,225.00	
			SCHEDULE A + B + C		\$ 2,777,000.00		\$ 2,983,503.00		\$ 3,022,058.00		\$ 3,145,000.00		\$ 3,491,225.00	

Mathematical Error on original bid

BIRKHOFF, HENDRICKS & CARTER, L.L.P. PROFESSIONAL ENGINEERS

11910 Greenville Ave., Suite 600

Dallas, Texas 75243

Phone (214) 361-7900

www.bhcllp.com

JOHN W. BIRKHOFF, P.E.
GARY C. HENDRICKS, P.E., R.P.L.S.
JOE R. CARTER, P.E.
MATT HICKEY, P.E.
ANDREW MATA, JR., P.E.
DEREK B. CHANEY, P.E., R.P.L.S.
CRAIG M. KERKHOFF, P.E.
JUSTIN R. IVY, P.E.

April 28, 2021

Mr. Jeremy White, P.E., C.F.M. Civil Engineer City of Rockwall 385 S. Goliad Street Rockwall, Texas 75087

Re: Heath Street Pump Station Site & Electrical Improvements CIP WT2020-001

Dear Mr. White:

Sealed bids were received at 2:00 p.m., Tuesday, April 20, 2021 for Heath Street Pump Station Site and Electrical Improvements project. Five contractors submitted bids. We are enclosing one copy of the bid tabulation. Crescent Constructors, Inc. was the apparent low bidder for the Base Bid (Schedule A plus Schedule B) in the amount of \$2,547,000.00. Crescent Constructors was also the low bidder for the Base Bid plus the additive alternate bid to replace the flow meters (Schedules A + B + C) in the total amount of \$2,777,000.00. No errors or irregularities were found in the low bid. Bids were also received to provide a credit to purchase the existing standby generator that is being replaced in Schedule D of the bid schedule. Crescent offered a credit amount of \$2,500.00. In our opinion this credit is low and the City could obtain a higher price if the unit is publicly auctioned by the City. We do not recommend awarding Schedule D.

We have reviewed Crescent's statement of qualifications and references provided and find that Crescent Constructors has a record of satisfactorily completing projects similar to this project for the N.T.M.W.D. and the Cities of Plano, McKinney and the Town of Fairview, among others.

Based on the contractor's information provided to us, it is recommended that the city accept the bid from Crescent Constructors, Inc, and award a construction contract for the Base Bid (Schedule A+B) in the amount of \$2,547,000 or the Base Bid plus the Additive Alternate (Schedules A+B+C) in the amount of \$2,777,000.00 to Crescent Constructor's Inc.

We are available to discuss our recommendation further at your convenience.

Sincerely,

Matt Hickey, P.E.

Enclosures



MEMORANDUM

TO: Mary Smith, Interim City Manager

CC: Honorable Mayor and City Council

FROM: Amy Williams, P.E., Director of Public Works/City Engineer

DATE: May 17, 2021

SUBJECT: CONSTRUCTION MATERIALS TESTING FOR THE HEATH STREET PUMP

STATION IMPROVEMENTS PROJECT

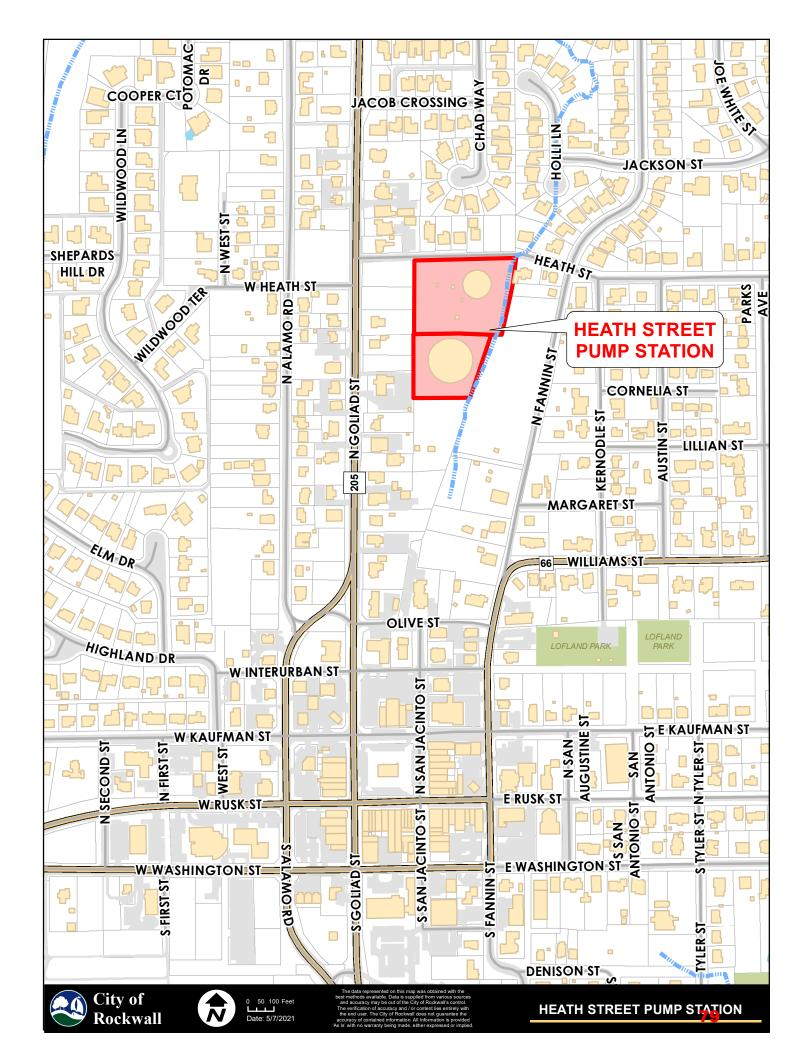
Attachments
Location Map
Contract

Summary/Background Information

City's Engineering Standards of Design and Construction Manual requires that construction material testing occur on all projects constructed by the City. Proper material testing ensures that City projects are constructed with materials that meet the City's standards, and which have the potential to reduce future maintenance and operational expenses after the construction is complete.

Staff requests that the City Council consider approving the construction materials testing contract for Heath Street Pump Station Improvements Project and authorize the Interim City Manager to execute a contract with Alliance Geotechnical Group in the amount of \$32,915.63 which will be funded by *Water/Sewer Funds*.

Action Needed







April 7, 2021

Mr. Jeremy White Public Works – Engineering Division City of Rockwall 385 S. Goliad Rockwall, Texas 75087 Phone: 972-771-7746

email: jwhite@rockwall.com

Re: Heath Street Pump Station Improvements

Rockwall, Texas

Engineering Inspection & Testing Services

AGG Proposal No: P21-0407C

Dear Mr. White,

Alliance Geotechnical Group (AGG) is pleased to confirm our firm's interest in providing materials inspection and testing services for the proposed project noted above. Our estimate for providing these services is \$32,915.63. A schedule of unit fees for this project is attached. Actual charges will be based on the contractors/client scheduling.

After reviewing our fee schedule if you have any questions, please contact the undersigned at (972) 444-8889. If acceptable, please either sign below and return to our office, or issue a Purchase Order as our Authorization to Proceed. We look forward to the opportunity of working with you on this project.

Respectfully submitted,

ALLIANCE GEOTECHNICAL GROUP

Owon Ollin Aaron J. Allen, P.E. CME Division Engineer

Approved by:		Date:	
	Signature		





Proposed Fee Summary

Alliance Geotechnical Group - Construction Materials Testing Services

Heath Street Pump Station Improvements, Rockwall, Texas AGG Prop. No. P21-0407C

Item No.	Laboratory Test Description	ASTM/TXDOT Procedures	Units	Quantity	Unit Price	Total
Soil and B	Base Material					
	Atterberg Limits - (Liquid and Plastic Limits and Plasticity Index (PI))	D-4318	EA	4	55.00	220.00
	Material finer than #200 Sieve	D-1140	EA	4	45.00	180.00
	Atterberg Limits (Lime) Series Test		EA		275.00	0.00
	Moisture-Density Relationship of Soil (Proctor Compaction Curve)	D-698	EA	4	160.00	640.00
	Moisture-Density Relationship of Base (Proctor Compaction Curve)	TX 113E	EA	1	175.00	175.00
	Proctor Pickup (Includes Trip Charge)		EA	5	175.00	875.00
	Nuclear Field Density Test @ Paving/Sidewalk/Pads (Est. 10 Trips)	D-6938	EA	20	18.00	360.00
	Nuclear Field Density Test @ Utilities (Est. 10 Trips)	D-6938	EA	40	18.00	720.00
	Senior Engineer Technician to Perform Densities	D-6938	HR	100	42.50	4250.00
	Project Manager		HR	8	85.00	680.00
Concrete Pads, Ligh	.@ Paving, Sidewalk, Generator/Electrical/Antenna/Duct Bank/Transformer					
	Concrete Compression Test (Concrete Cylinders - Test and Hold) (4 cyl. per set) (Est. 17 Trips)	C-39	EA	68	20.00	1360.00
	Cylinder Pickup (Includes Trip Charge)		EA	17	175.00	2975.00
	Senior Engineering Technician to Perform Concrete Inspection		HR	73	42.50	3102.50
	Project Manager		HR	8	85.00	680.00
Reinforcin	ng Steel Inspection					
	Senior Engineering Technician to Perform Steel Inspection (Est. 17 Trips)	C-39	HR	68	42.50	2890.00
	Project Manager		HR	3	85.00	255.00
Structural	Steel Inspection					
	Senior Engineering Technician to Perform Steel Inspection (Est. 10 Trips)	C-39	HR	50	75.00	3750.00
	Project Manager		HR	4	85.00	340.00
Travel Iter	n Number					
	Trip Charge		EA	64	45.00	2880.00
Continger	ncy Fee					
	25% Contingency Fee		LS	1	6583.13	6583.13
			TOTAL			\$32,915.63

^{**}Overtime rates of 1.5 times the regular hourly rate will be charged for work over 8 hours or any time before 7am or after 5pm. Services performed on recognized holidays will be charged at 2.0 times the tregular hourly rate.

^{**25%} contingency fee added to account for testing quantities not anticipated in estimate.



MEMORANDUM

TO: Mary Smith, Interim City Manager

CC: Honorable Mayor and City Council

FROM: Amy Williams, P.E., Director of Public Works/City Engineer

DATE: May 17, 2021

SUBJECT: NORTH LAKESHORE BRIDGE REPAIR

Attachments
Location Map
Bid Tabulation
Engineer's Letter

Summary/Background Information

Last year, it was reported to staff that the bridge abutments had started to show signs of distress. The City hired Freese and Nichols, Inc. to provide the engineering design and specifications for *North Lakeshore Bridge Repair Project*.

From the field investigation and post analysis by Freese & Nichols, Inc., the failure of the bridge abutment backwalls appear to be primarily due to longitudinal/horizontal pavement movement. Past and recent studies by the Texas Department of Transportation (TxDOT) and the Federal Highway Administration (FHWA) have determined this to be a common problem with their bridges, and can be attributed to horizontal movement of the paving adjacent to the bridge and maintenance of the joints. In addition to restoring the backwalls and the original bridge expansion joint, the repair modifications will include installing a protected expansion joint, which was developed by TXDOT's Houston District and is intended to provide a second layer of protection against longitudinal pavement movement.

Staff received nine (9) bids for these improvements through the bidding process, which opened up on April 13, 2021. A&B Construction, LLC submitted a low bid of \$489,414.50. The engineering consultants have verified A&B Construction, LLC's references and provided a letter of recommendation.

Staff requests the City Council consider approving the construction contract for the *North Lakeshore Bridge Repair Project*, and authorize the Interim City Manager to execute a contract with A&B Construction, LLC in the amount of \$489,414.50. If approved, this will be paid out of reserves.

Action Needed

THIS PAGE INTENTIONALLY LEFT BLANK



Comprehensive Bid Tab -CIP 2020-005 City of Rockwall North Lakeshore Drive Bridge Repair ROK20530 Missing Information
Apparent Lowest Bidde

			A&B CONSTR	UCTION, LLC	LELAND BRADLEE	CONSTRUCTION, INC.	NORTH ROCK CO	NSTRUCTION, LLC	URBAN INFRA	CONSTRUCTION	IBT	C TX, LLC	HIGHWAY 19	CONSTRUCTION, LLC		REBCO	N, INC.		GHB EQUIPME	NT COMPANY, LLC		JOE FUNK COI	ISTRUCTION, INC.	AVE	RAGES
Item Description No.	Unit	Estimated Quantity	Unit Price	Extended Amount	Unit Price	Extended Amount	Unit Price	Extended Amount	Unit Price	Extended Amount	Unit Price	Extended Amount	Unit Price	Extended Amount	Notes	Unit Price	Extended Amount	Unit Price	Extended Amount	Bid Price from Bid Form	Notes	Unit Price	Extended Amount	Unit Price	Extended Amount
 Mobilization, Bonds, Insurance (Max. 5% of Contract) 	LS	1	\$ 20,800.00	\$ 20,800.00	\$ 100,000.00	\$ 100,000.00	\$ 29,974.93 \$	29,974.93	\$ 13,000.00	\$ 13,000.00		\$ 26,500.00	\$ 60,000.00			\$ 24,500.00 \$	24,500.00		\$ 50,000.00	\$ 50,000.00		\$ 49,400.00		\$ 41,574.99 \$	41,574.99
2 Traffic Control & Signage	LS	1	\$ 18,000.00	\$ 18,000.00	\$ 14,000.00	\$ 14,000.00	\$ 21,256.42 \$	21,256.42	\$ 33,000.00	\$ 33,000.00	\$ 9,000.00	\$ 9,000.00	\$ 10,000.00			\$ 60,000.00 \$	60,000.00	\$ 40,000.00	\$ 40,000.00	\$ 40,000.00		\$ 45,500.00	\$ 45,500.00		27,861.82
3 Prepare and Implement SWPPP	LS	1	\$ 3,900.00	\$ 3,900.00	\$ 700.00	\$ 700.00	\$ 2,750.71 \$	2,750.71	\$ 14,400.00	\$ 14,400.00	\$ 13,000.00	\$ 13,000.00	\$ 1,800.00			\$ 4,500.00 \$	4,500.00	\$ 10,000.00	\$ 10,000.00	\$ 10,000.00		\$ 26,325.00	\$ 26,325.00	\$ 8,597.30 \$	8,597.30
4 Remove Concrete Pavement	SY	480	\$ 39.00	\$ 18,720.00	\$ 25.50	\$ 12,240.00	\$ 27.84 \$	13,363.20	\$ 32.00	\$ 15,360.00	\$ 20.00	\$ 9,600.00	\$ 65.00	\$ 31,200.00		\$ 80.00 \$	38,400.00	\$ 90.00	\$ 43,200.00	\$ 43,200.00		\$ 99.78	\$ 47,894.40	\$ 53.24 \$	25,553.07
5 Remove Concrete Sidewalk, Curb & Gutter	SY	140	\$ 39.00	\$ 5,460.00	\$ 14.00	\$ 1,960.00	\$ 25.95 \$	3,633.00	\$ 33.00	\$ 4,620.00	\$ 25.00	\$ 3,500.00	\$ 25.00	\$ 3,500.00		\$ 30.00 \$	4,200.00	\$ 50.00	\$ 7,000.00	\$ 7,000.00		\$ 80.28	\$ 11,239.20	\$ 35.80 \$	5,012.47
6 Remove Concrete Median Curb	LF	150	\$ 39.00	\$ 5,850.00	\$ 14.00	\$ 2,100.00	\$ 19.94 \$	2,991.00	\$ 19.00	\$ 2,850.00	\$ 25.00	\$ 3,750.00	\$ 10.00	\$ 1,500.00		\$ 1.00 \$	150.00	\$ 50.00	\$ 7,500.00	\$ 7,500.00		\$ 164.78	\$ 24,717.00	\$ 38.08 \$	5,712.00
7 Remove Concrete Bridge Abutment Walls	LF	177	\$ 250.00	\$ 44,250,00	\$ 70.00	\$ 12,390,00	\$ 93.08 \$	16.475.16	\$ 97.00	\$ 17,169,00	\$ 100.00	\$ 17,700,00	\$ 67.00	\$ 11.859.00		\$ 190.00 \$	33.630.00	\$ 159.00	\$ 28,143,00	\$ 28,143,00		\$ 294.78	\$ 52,176,06	\$ 146.76 \$	25,976.91
8 Excavation of Existing Backfill	CY	630	\$ 30.00	\$ 18,900.00	\$ 14.00	\$ 8,820.00	\$ 15.08 \$	9,500.40	\$ 49.00	\$ 30,870.00	\$ 15.00	\$ 9,450.00	\$ 30.00	\$ 18,900.00		\$ 30.00 \$	18,900.00	\$ 50.00	\$ 31,500.00	\$ 31,500.00		\$ 80.28	\$ 50,576.40	\$ 34.82 \$	21,935.20
9 Remove Metal Beam Guard Fence	LF	120	\$ 45.50	\$ 5,460.00	\$ 1.40	\$ 168.00	\$ 1.95 \$	234.00	\$ 49.00	\$ 5,880.00	\$ 11.00	\$ 1,320.00	\$ 3.00	\$ 360.00		\$ 2.00 \$	240.00	\$ 20.00	\$ 2,400.00	\$ 2,400.00		\$ 99.78	\$ 11,973.60	\$ 25.96 \$	3,115.07 682.44 5,435.77
10 Remove Single Guard Terminage (SGT)	EA	2	\$ 650.00	\$ 1,300,00	\$ 140.00	\$ 280.00	\$ 156.00 \$	312.00	\$ 400.00	\$ 800.00	\$ 550.00	\$ 1,100.00	\$ 150.00	\$ 300.00		\$ 200.00 \$	400.00	\$ 500.00	\$ 1,000.00	\$ 500.00	Calc mistake on bit	\$ 325.00	\$ 650.00	\$ 341.22 \$	682.44
11 Remove, Clean, Palletize, STOR & RELY STR BRICK	SY	30	\$ 26.00	\$ 780.00	\$ 14.00	\$ 420.00	\$ 143.73 \$	4.311.90	\$ 365.00	\$ 10.950.00	\$ 300.00	\$ 9,000.00	\$ 250.00	\$ 7,500,00		\$ 193.00 \$	5.790.00	\$ 300.00	\$ 9,000.00	\$ 9,000.00		\$ 39.00	\$ 1,170,00	\$ 181.19 \$	5.435.77
	1 1			\$ 143,420,00	7	\$ 153,078,00	S	104,802,72		\$ 148,899,00	1	\$ 103,920.00		\$ 146,919,00		\$	190,710,00		\$ 229,743.00		1		\$ 321,621,66		171,457,04
PAVING IMPROVEMENTS																									
12 Install Adhesive Rebar Dowel	EA	300	\$ 19.50	\$ 5,850.00	\$ 21.00	\$ 6,300.00	\$ 24.35 \$	7,305.00	\$ 28.00	\$ 8,400.00	\$ 30.00	\$ 9,000.00	\$ 25.00	\$ 7,500.00		\$ 30.00 \$	9,000.00	\$ 15.00	\$ 4,500.00			\$ 164.78	\$ 49,434.00	\$ 39.74 \$	11,921.00
13 Rebuild Abutment Walls (Concrete)	CY	26	\$ 715.00	\$ 18,590.00	\$ 420.00	\$ 10,920.00	\$ 579.57 \$	15,068.82	\$ 1,830.00	\$ 47,580.00	\$ 2,250.00	\$ 58,500.00	\$ 1,500.00	\$ 39,000.00		\$ 1,500.00 \$	39,000.00	\$ 2,000.00	\$ 52,000.00			\$ 747.50	\$ 19,435.00	\$ 1,282.45 \$	33,343.76
14 Cement Stabilized backfill	CY	622	\$ 120.00	\$ 74,640,00	\$ 210.00	\$ 130,620,00	\$ 159.53 \$	99,227,66	\$ 130.00	\$ 80.860.00	\$ 165.00	\$ 102.630.00	\$ 200.00	\$ 124,400,00		\$ 155.00 \$	96.410.00	\$ 150.00	\$ 93,300.00			\$ 197.28	\$ 122,708,16	\$ 165.20 \$	102,755.09
15 Wide Flange Pavement Terminals	LF	152	\$ 162.50	\$ 24,700.00	\$ 14.00	\$ 2,128,00	\$ 54.88 \$	8.341.76	\$ 188.00	\$ 28.576.00	\$ 330.00	\$ 50,160,00	\$ 180.00	\$ 27.360.00		\$ 487.00 \$	74.024.00	\$ 300.00	\$ 45,600.00			\$ 325.00	\$ 49,400,00	\$ 226.82 \$	34,476.64
16 Approach Slab Rebuild (Concrete)	CY	122	\$ 500.00	\$ 61,000.00	\$ 469.50	\$ 57,279.00	\$ 630.75 \$	76,951.50	\$ 750.00	\$ 91,500.00	\$ 650.00	\$ 79,300.00	\$ 600.00	\$ 73,200.00		\$ 790.00 \$	96,380.00	\$ 600.00	\$ 73,200.00			\$ 424.78	\$ 51,823.16	\$ 601.67 \$	73,403.74
17 Pavement Slab Rebuild (Concrete)	CY	100	\$ 425.00	\$ 42,500,00	\$ 420.00	\$ 42,000,00	\$ 637.71 \$	63,771.00	\$ 430.00	\$ 43,000,00	\$ 500.00	\$ 50,000,00	\$ 750.00	\$ 75,000,00		\$ 420.00 \$	42.000.00	\$ 500.00	\$ 50,000.00			\$ 392.28	\$ 39,228,00	\$ 497.22 \$	49,722.11
18 Concrete Rail (T551 Modified)	LF	80	\$ 260.00	\$ 20,800,00	\$ 70.00	\$ 5,600,00	\$ 240.50 \$	19.240.00	\$ 260.00	\$ 20.800.00	\$ 250.00	\$ 20,000,00	\$ 210.00	\$ 16.800.00		\$ 93.00 \$	7.440.00	\$ 75.00	\$ 6.000.00			\$ 292.50	\$ 23,400,00	\$ 194.56 \$	15.564.44
19 Reconstruct Concrete Curb at Median	LF	150	\$ 39.00	\$ 5,850,00	\$ 21.00	\$ 3,150,00	\$ 14.73 \$	2,209.50	\$ 7.00	\$ 1.050.00	\$ 60.00	\$ 9,000.00	\$ 65.00	\$ 9,750.00		\$ 5.00 \$	750.00	\$ 30.00	\$ 4,500,00			\$ 260.00	\$ 39,000,00	\$ 55.75 \$	8.362.17
20 Reconstruct Sidewalk	SY	140	\$ 65.00	\$ 9,100.00	\$ 21.00	\$ 2,940.00	\$ 53.99 \$	7,558.60	\$ 51.00	\$ 7,140.00	\$ 150.00	\$ 21,000.00	\$ 75.00	\$ 10,500.00		\$ 65.00 \$	9,100.00	\$ 30.00	\$ 4,200.00			\$ 97.50	\$ 13,650.00	\$ 67.61 \$	9,465.40
21 New Metal Beam Guard Fence (Steel Posts)	LF	61	\$ 162.50	\$ 9.912.50	\$ 70.00	\$ 4,270,00	\$ 81.11 S	4.947.71	\$ 44.00	\$ 2.684.00	\$ 52.00	\$ 3,172,00	\$ 35.00	\$ 2.135.00		\$ 51.00 \$	3.111.00	\$ 40.00	\$ 2.440.00			\$ 260.00	\$ 15,860,00	\$ 88.40 \$	8,362.17 9,465.40 5,392.47
22 Thrie Beam Transition (TL 2)	EA	2	\$ 2.600.00	\$ 5,200,00	\$ 2,100,00	\$ 4,200,00	\$ 1.560.00 \$	3.120.00	\$ 2.800.00	\$ 5,600,00	\$ 1,500,00	\$ 3,000.00	\$ 2.800.00	\$ 5,600.00		\$ 1.050.00 \$	2.100.00	\$ 4.000.00	\$ 8,000.00			\$ 13.325.00	\$ 26,650,00	\$ 3.526.11 \$	7,052.22
23 Single Guardrail Terminal (SGT)	EA	2	\$ 1,950.00	\$ 3,900.00	\$ 2,100,00	\$ 4,200,00	\$ 3.250.00 \$	6.500.00	\$ 4,500.00	\$ 9,000.00	\$ 2,800.00	\$ 5,600,00	\$ 1.850.00	\$ 3,700.00		\$ 2,300,00 \$	4.600.00	\$ 4,000,00	\$ 8,000.00			\$ 5.850.00	\$ 11,700,00	\$ 3,177,78 \$	6,355.56
24 4" Sealed Expansion Joint	LF	152	\$ 26.00	\$ 3.952.00	\$ 70.00	\$ 10,640,00	\$ 132.60 \$	20.155.20	\$ 172.00	\$ 26.144.00	\$ 120.00	\$ 18.240.00		s -	MISSING	\$ 97.00 \$	14.744.00	\$ 150.00	\$ 22.800.00			\$ 65.00	\$ 9,880,00	\$ 104.08 \$	15,819.40
				\$ 285,994.50		\$ 284,247.00	\$	334,396.75		\$ 372,334.00		\$ 429,602.00		\$ 394,945.00		\$	398,659.00		\$ 374,540.00	\$ 369,540.00	Summation		\$ 472,168.32	- 5	373,634.00
BASE BID AMOUNT				\$ 429,414.50		437,325.00	\$	439,199.47		521,233.00		\$ 533,522.00		\$ 541,864.00		\$	589,369.00		\$ 604,283.00	\$ 598,783.00	\$658,783; actual		\$ 793,789.98	\$	545,091.04
TRAFFIC SIGNAL IMPROVEMENTS																									
DRAINAGE IMPROVEMENTS																									
UTILITIES IMPROVEMENTS																									
CONSTRUCTION CONTINGENCY																									
25 Construction Contingency (See ** Note on Bid Summary Sheet),	LS	1	\$ 60,000.00	\$ 60,000.00	\$ 60,000.00	\$ 60,000,00	\$ 60.000.00 \$	60,000.00	\$ 60,000,00	\$ 60,000,00	\$ 60,000,00	\$ 60,000.00	\$ 60,000,00	\$ 60,000,00		\$ 60,000,00 \$	60.000.00	\$ 60,000,00	\$ 60,000,00	\$ 60,000,00		\$ 60,000.00	\$ 60,000,00	\$ 60,000.00 \$	60.000.00

Page 1 of 1

801 Cherry Street, Suite 2800 • Fort Worth, Texas 76102 • 817-735-7300 • FAX 214-217-2201

www.freese.com

April 29, 2021

Jeremy White, P.E. Project Manager City of Rockwall, Texas 385 S. Goliad St Rockwall, TX 75087

Re: Rockwall – North Lakeshore Bridge Repair (FNI Project # ROK20530) CIP2020-005 Recommendation of Award

Dear Mr. White:

A total of nine (9) bidders submitted bid packages for the above referenced project on Tuesday, April 13, 2021. A summary of the bids is provided in the table below, and the detailed bid tabulation is attached.

BID SUMMARY

	TOTAL AMOUNT
A&B Construction	\$ 489,414.50
Leland Bradlee Construction	\$ 497,325.00
North Rock Construction	\$ 499,199.47
Urban Infraconstruction	\$ 581,233.00
IBTC TX	\$ 593,522.00
Highway 19 Construction	\$ 601,864.00
Rebcon	\$ 649,369.00
GHB Equipment	\$ 664,283.00
Joe Funk Construction	\$ 853,789.98

A&B Construction submitted the low bid of \$489,414.50. A&B Construction is a general contractor headquartered in Dallas, Texas. The unit costs provided by A&B Construction are similar to what we have seen on recent projects, and their bid was approximately 25% below the Engineer's estimate.

Freese and Nichols, Inc. has no recent construction experience with A&B Construction; however, we checked multiple references and received a majority positive feedback. These references consisted of city engineers and inspectors who were responsible for the projects through the design and

construction phases (see attached summary). We, therefore, recommend the contract for construction of North Lakeshore Bridge Repairs to be awarded to A&B Construction in the amount of \$489,414.50.

Sincerely,

Freese and Nichols, Inc.

Ford Burgher, P.E.

SUMMARY OF REFERENCES A&B CONSTRUCTION, LLC

City of Rowlett

N. Dalrock Culvert Replacement Contract \$325,000.00 Gross Profit: \$104,000.00 Start: 1/1/2020 Completion: 2/28/2020 Will Plexico, Inspector

wplexico@rowlett.com

469.853.9734

Approximate quantities for N. Dalrock Road Culvert Replacement project includes a double 8'x6' Concrete box culvert (43LF each for a Profit of 86LF),174SY pf asphalt paving,120SY of concrete lined channel and 300 L F of metal beam guard rail. The existing culvert crosses below N. Dalrock Road approximately 350 LF south of Blackfin in Drive and Dalrock Road.

Reference Check: (Phone Call w/ Will Plexico)

- Overall Rating (scale 1-5): 4 or 5
- Quality of Finished Product (scale 1-5): 5
- Comments: It was a fast pace, emergency project to repair a culvert. Encountered unanticipated challenges with wet subgrade but still managed to finish in the 30-day schedule.
 No major change orders.

City of Southlake

Sutton Drainage Improvements Contract: \$508,515.00 Gross Profit: \$106,788.15 Start: 7/30/2020 Completion: 12/18/2020 Julio Reyna, Inspector 817.948.8006 jreyna@ci.southlake.tx.us

The project also includes approximately 1200 LF of 48" storm drain, 20 LF 18" storm drain, and the various appurtenances of an underground storm drain system. Additionally, the project includes relocation of utility crossing and repairs to various impacted items.

Reference Check: (Phone Call w/ Julio Reyna)

- Overall Rating (scale 1-5): 4
- Quality of Finished Product (scale 1-5): 5
- Comments: Only negative was that the man-power was not sufficient to complete the project on the schedule the city had expected. The quality met expectations. A few C/O's but they were justifiable.

City of Grapevine

Dooley Street Improvements Contract \$321,493.00 Gross Profit: \$102,878.72 Start: 6/1/2020

Completion: 10/1/2020 Scott Cannon, Inspector scannon@grapevinetexas.gov

817.897.3054

Remove and Replace concrete roadway on Dooley Street from College Street to Hughes Street to include new sidewalks and Replacement of Storm drain and inlets. To Include all sodding and : ADA Ramps.

Reference Check: (Phone Call w/ Scott Cannon)

- Overall Rating (scale 1-5): Would not say
- Quality of Finished Product (scale 1-5): Would not say
- Comments: Would not recommend A&B Construction

City of Euless

Euless Reclaimed Water Contract: \$,3,265,314.22 Gross Profit: \$685,715.98 Start: 11/15/2018 Completion: 6/18/2019

Completion: 6/18/2019 Andy Conner, Inspector

682.558.0239

Stephenaconnor1970@gmail.com

Installation of two new reclaimed water pumps including pump control and SCADA. Installation of sand filtration system. Installation of approximately 3,310 linear feet of 12-inch pipe by open cut and non-open cut methods of construction with inline valves, air release valves, connections, and appurtenances. Installation of approximately 1,200 linear feet of 8-inch pipe by open cut and non-open cut methods of construction with inline valves, air release valves, connections, and appurtenances. Installation of approximately 11,500 linear feet of 6-inch pipe by open cut and non-open cut methods of construction with inline valves, air release valves, connections, and appurtenances. Installation of approximately 7,140 linear feet of 4-inch and smaller pipe by open cut and non-open cut methods of construction with inline valves, air release valves, connections, and appurtenances. Connection to 30-irrigation meters and relocation of 10 meters. Installation of meter on existing 12-inch PVC pipe of RW from Fort Worth.

Reference Check: (Email Response from Andy Conner)

- 1. Rating on Scale 1 (unacceptable) to 5 (excellent):
 - a. Ability of Superintendent = 5
 - b. Management of Schedule = 5
 - c. Quality of Finished Product = 5
 - d. Overall Performance = 5
- 2. General Comments: Worked well and communicated good with the City.

City of Dallas

Dallas West Lawther Bridge Replacement

Contract \$482,266.20 Gross Profit: \$154,325.18

Start: 7/15/2020 Completion: 11/30/2020 Chris Combs, Inspector

Chris.combs@dallascityhall.com

214.458.0537

Demolition of existing bridge and construction of new bridge. To include concrete and asphalt pavement, wingwalls, bridge substructure and superstructure, sodding and guardrail.

Reference Check: (Email Response from Chris Combs)

- 1. Rating on Scale 1 (unacceptable) to 5 (excellent):
 - a. Ability of Superintendent = 5
 - b. Management of Schedule = 5
 - c. Quality of Finished Product = 5
 - d. Overall Performance = 5
- 2. General Comments: They did a great job and I hope they bid on future project for the City of Dallas.

City of Hurst

Valley View Branch Interceptor Project

Contract: \$851,075.37 Gross Profit: \$178,725.82

Start: 4/15/2018

Completion: 12/10/2018

Greg Dickens, PE, Exec Director of Public Works

817-788-7075

gdickens@hursttx.gov

949 LF Replace Existing Wastewater Line with 24" HDPE (DR-19,) by Pipe Bursting; 559 LF Replace Existing Wastewater Line with 28"; HDPE (DR-19, IPS) by Pipe Reaming 363 LF Install 24" Gravity Line (SDR-26)

Reference Check: (Email Response from Greg Dickens)

- 1. Rating on Scale 1 (unacceptable) to 5 (excellent):
 - a. Ability of Superintendent = 4
 - b. Management of Schedule = 3.5
 - c. Quality of Finished Product = 4.5
 - d. Overall Performance = 4
- 2. General Comments: Would award to them if they were low bidder again on similar project.

City of Mesquite

North Mesquite Creek Project Contract \$2,125,000.00 Gross Profit: \$680,000.00 Start: 8/19/2020

Completion: 12/29/2020 John L. Mears PE, City Engineer

972.216.6974

imears@citvofmesquite.com

The project is designed to include the construction of approximately 50 linear feet of 18" HDPE sanitary sewer pipe by open cut, 1,000 linear feet of 22" HDPE sanitary sewer pipe by pipe bursting, 1,500 linear feet of 24" HDPE sanitary sewer pipe by pipe bursting, 2,200 linear feet of 26" HDPE sanitary sewer pipe by pipe bursting, 2,000 linear feet of 28" HDPE sanitary sewer pipe by pipe bursting, 23 manholes, and associated improvements.

Reference Check: (Email Response from John Mears)

- 1. Rating on Scale 1 (unacceptable) to 5 (excellent):
 - a. Ability of Superintendent = 4
 - b. Management of Schedule = 4
 - c. Quality of Finished Product = 4
 - d. Overall Performance = 4
- 2. General Comments: NMC Sanitary Sewer was primarily a pipe bursting project that ABC performed as a subcontractor (but did all the work). We would use them again for similar type of construction.



MEMORANDUM

TO: Mary Smith, Interim City Manager

CC: Honorable Mayor and City Council

FROM: Ryan Miller, Director of Planning and Zoning

DATE: May 17, 2021

SUBJECT: P2021-019; FINAL PLAT FOR PHASE 2 OF THE GIDEON GROVE

SUBDIVISION

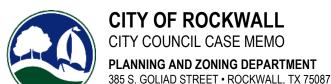
Attachments
Case Memo
Development Application
Location Map
Final Plat

Summary/Background Information

Consider a request by Humberto Johnson of the Skorburg Co. on behalf of John Arnold of Gideon Grove Addition, LTD for the approval of a *Final Plat* for Phase 2 of the Gideon Grove Subdivision consisting of 84 single-family residential lots on a 30.36-acre tract of land identified as a portion of Tract 1-01 of the S. R. Barnes Survey, Abstract No. 13, City of Rockwall, Rockwall County, Texas, zoned Planned Development District 84 (PD-84) for Single-Family 7 (SF-7) District land uses, generally located at the northwest corner of the intersection of E. Quail Run Road and John King Boulevard, and take any action necessary.

Action Needed

The City Council is being asked to approve, approve with condition, or deny the proposed Final Plat.



PHONE: (972) 771-7745 • EMAIL: PLANNING@ROCKWALL.COM

TO: Mayor and City Council

DATE: May 17, 2021

APPLICANT: Humberto Johnson; *Skorburg Co.*

CASE NUMBER: P2021-019; Final Plat for Phase 2 of the Gideon Grove Subdivision

SUMMARY

Consider a request by Humberto Johnson of the Skorburg Co. on behalf of John Arnold of Gideon Grove Addition, LTD for the approval of a *Final Plat* for Phase 2 of the Gideon Grove Subdivision consisting of 84 single-family residential lots on a 30.36-acre tract of land identified as a portion of Tract 1-01 of the S. R. Barnes Survey, Abstract No. 13, City of Rockwall, Rockwall County, Texas, zoned Planned Development District 84 (PD-84) for Single-Family 7 (SF-7) District land uses, generally located at the northwest corner of the intersection of E. Quail Run Road and John King Boulevard, and take any action necessary.

PLAT INFORMATION

- ☑ The applicant is requesting the approval of a final plat for a 30.36-acre tract of land (*i.e.* a portion of Tract 1-01 of the S. R. Barnes Survey, Abstract No. 13) for the purpose of establishing 84 single-family residential lots, which will be known as the Gideon Grove, Phase 2 Subdivision. This is the final phase of a two (2) phase subdivision plan that consists of two (2) planned development districts (*i.e.* Planned Development District 77 [PD-77] and Planned Development District 84 [PD-84]).
- ☑ On May 1, 2017, the City Council approved a zoning change for the subject property from an Agricultural (AG) District to Planned Development District 84 (PD-84) [Ordinance No. 17-25; Case No. Z2017-007] for Single-Family 7 (SF-7) District land uses. On November 17, 2020, the City Council approved a preliminary plat [Case No. P2020-046] for the subject property. The proposed final plat conforms to this preliminary plat.
- ☑ On May 4, 2021, the Parks and Recreation Board reviewed the final plat and made the following recommendations concerning the proposed subdivision that is located within Park District No. 5:
 - (1) The developer shall pay pro-rata equipment fees of \$41,076.00 (i.e. \$489.00 x 84 lots), which will be due at the time of final plat.
 - (2) The developer shall pay cash-in-lieu of land fees of \$43,344.00 (i.e. \$516.00 x 84 lots), which will be due at the time of final plat.
- ☑ The surveyor has completed the majority of the technical revisions requested by staff, and this plat -- conforming to the requirements for final plats as stipulated by the Chapter 38, Subdivisions, of the Municipal Code of Ordinances -- is recommended for conditional approval pending the completion of final technical modifications and submittal requirements.
- ☑ Conditional approval of this plat by the City Council shall constitute approval subject to the conditions stipulated in the *Conditions of Approval* section below.
- ☑ With the exception of the items listed in the *Conditions of Approval* section of this case memo, this plat is in substantial compliance with the requirements of Chapter 38, *Subdivisions*, of the Municipal Code of Ordinances.

CONDITIONS OF APPROVAL

If the City Council chooses to approve the *Final Plat for Phase 2 of the Gideon Grove Subdivision*, staff would propose the following conditions of approval:

- (1) All technical comments from the Engineering, Planning and Fire Departments shall be addressed prior to the filing of this plat; and,
- (2) The applicant shall adhere to the recommendations made by the Parks Board; and,
- (3) Any construction resulting from the approval of this plat shall conform to the requirements set forth by the Unified Development Code (UDC), the International Building Code (IBC), the Rockwall Municipal Code of Ordinances, city adopted engineering and fire codes and with all other applicable regulatory requirements administered and/or enforced by the state and federal government.

PLANNING AND ZONING COMMISSION

On May 11, 2021, the Planning and Zoning Commission approved a motion to approve the *Final Plat for Phase 2 of the Gideon Grove Subdivision* with the conditions of approval by a vote of 5-0, with Commissioners Moeller and Conway absent.



DEVELOPMENT APPLICATION

City of Rockwall Planning and Zoning Department 385 S. Goliad Street Rockwall, Texas 75087

STAFF	USE	ONLY	
-------	-----	------	--

PLANNING & ZONING CASE NO. P2021-019

NOTE: THE APPLICATION IS NOT CONSIDERED ACCEPTED BY THE CITY UNTIL THE PLANNING DIRECTOR AND CITY ENGINEER HAVE SIGNED BELOW.

DIRECTOR OF PLANNING:

CITY ENGINEER:

Please check the a	ppropriate box below to indicate the type of deve	lopment request [SELECT ONLY ONE BOX]:
[] Preliminary P [X] Final Plat (\$300. [] Replat (\$300. [] Amending or [] Plat Reinstate Site Plan Applica [] Site Plan (\$25	\$100.00 + \$15.00 Acre) 1 lat (\$200.00 + \$15.00 Acre) 1 00.00 + \$20.00 Acre) 1 00 + \$20.00 Acre) 1 Minor Plat (\$150.00) ement Request (\$100.00)	[] Specific U [] PD Develo Other Applico [] Tree Rem [] Variance Notes: 1: In determinin	nange (\$200.00 + \$15.00 Acre) 1 ise Permit (\$200.00 + \$15.00 Acre) 1 opment Plans (\$200.00 + \$15.00 Acre) 1 nation Fees:
PROPERTY INFO	DRMATION [PLEASE PRINT]		
Address	PROPERTY ID #10188, JOHN KING BLVD. A POR	TION OF TRACT 1	-01 OR S.R. BARNES SURVEY, ABSTRACT NO. 13
Subdivision	Gideon, Phase 2		Lot Block
General Location	ALONG THE SOUTH SIDE OF JOHN KING BLVD, NEAR	THE INTERSECTION	WITH E. QUAIL RUN ROAD.N WITH E. QUAIL RUN ROAD.
ZONING, SITE P	LAN AND PLATTING INFORMATION [PLEAS	SE PRINT]	
Current Zoning	ORD. NO. 17-25, PD-84	Current Use	VACANT / AGRICULTURAL
Proposed Zoning	ORD. NO. 17-25, PD-84	Proposed Use	SINGLE-FAMILY RESIDENTIAL
Acreage	30.060 AC Lots [Current]	1	Lots [Proposed] 84
[] <u>SITE PLANS AND</u> process, and fail	D PLATS : By checking this box you acknowledge that due to ure to address any of staff's comments by the date provided o	the passage of <u>HB31</u> on the Development Co	67 the City no longer has flexibility with regard to its approvalendar will result in the denial of your case.
OWNER/APPLI	CANT/AGENT INFORMATION [PLEASE PRINT/O	CHECK THE PRIMARY	CONTACT/ORIGINAL SIGNATURES ARE REQUIRED
[] Owner	Gideon Grove Addition 2, Ltd., a Texas Limited Partnership By: Gideon Grove Addition 2 GP Corporation, a Texas Corporation, its General Partner	[] Applicant	Skorburg Company
Contact Person	John Arnold	Contact Person	Humberto Johnson, Jr.
Address	8214 Westchester Drive,	Address	8214 Westchester Drive,
	Suite 900		Suite 900

N	O.	TA	RY	VE	RIF	FICA	TIC	N	[REQUIRED]

City, State & Zip Dallas, TX 75225

Phone 214-522-4945

E-Mail jarnold@skorburgcmpany.com

John Arnold Before me, the undersigned authority, on this day personally appeared [Owner] the undersigned, who stated the information on this application to be true and certified the following:

"I hereby certify that I am the owner for the purpose of this application; all information submitted herein is true and correct; and the application fee of \$ cover the cost of this application, has been paid to the City of Rockwall on this the 15 day of April _____, 20 ______. By signing this application, I agree that the City of Rockwall (i.e. "City") is authorized and permitted to provide information contained within this application to the public. The City is also authorized and permitted to reproduce any copyrighted information submitted in conjunction with this application, if such reproduction is PATRICIA SNYDER NOTARY PUBLIC - STATE OF TEXAS

Given under my hand and seal of office on this the

Owner's Signature

Notary Public in and for the State of Texas

DEVELOPMENT APPLICATION * CITY OF ROCKWALL * 385 SOUTH GOLIAD STREET * ROCKWALL, TX 75087 * [P] (972) 771-7745 * (F) (972) 77

My Commission Expires

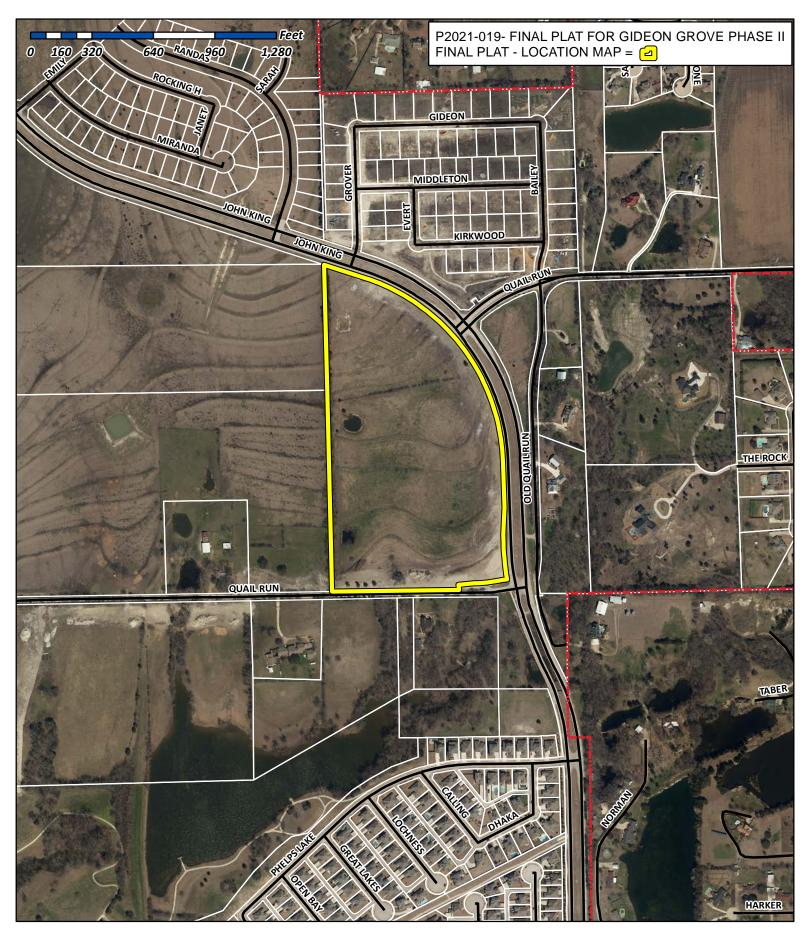
Suite 900

Phone 214-888-8857

E-Mail jrjohnson@skorburgcmpany.com

City, State & Zip Dallas, TX 75225

NOTARY ID# 128660037 My Comm. Exp. June 30, 2023

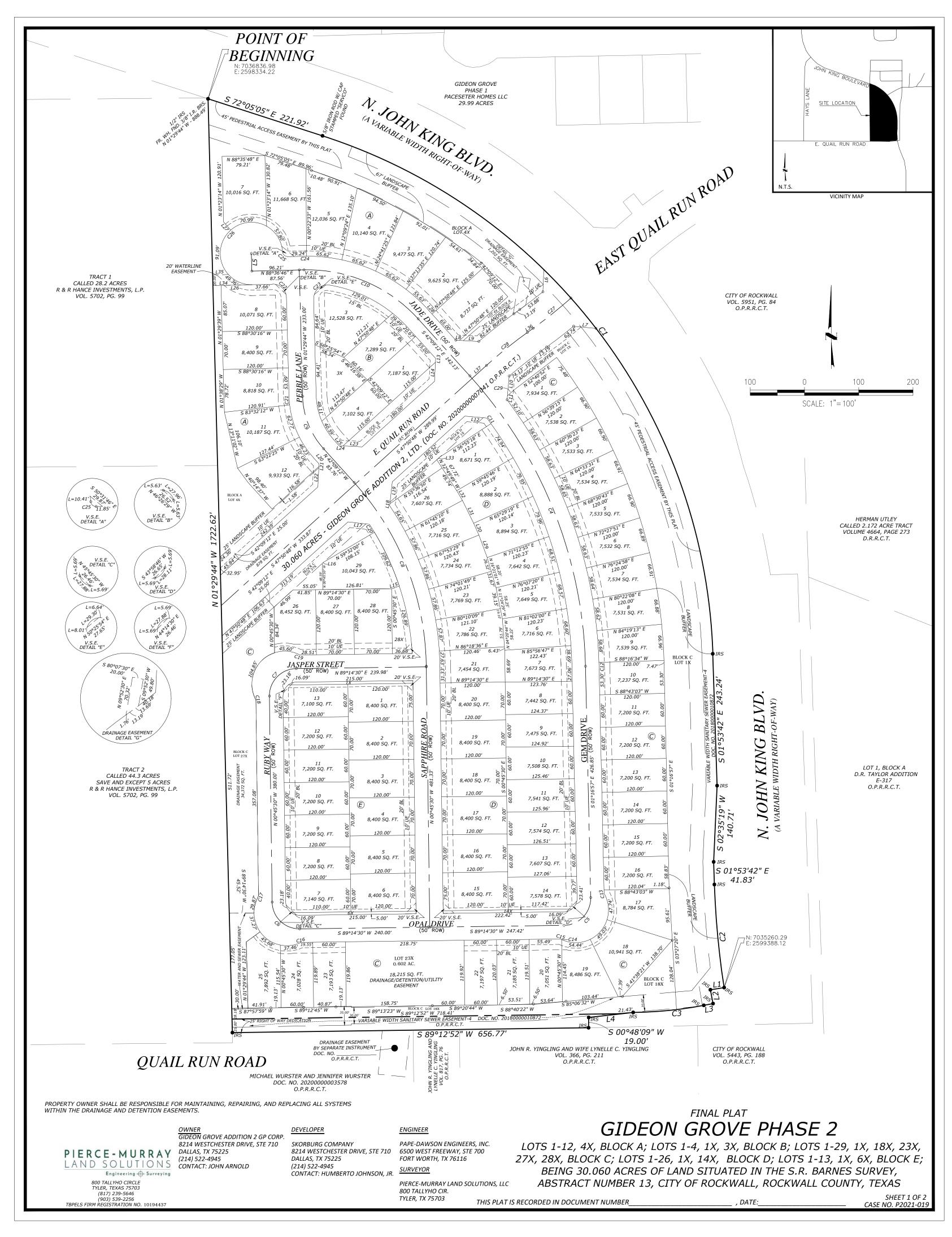




City of Rockwall

Planning & Zoning Department 385 S. Goliad Street Rockwall, Texas 75032 (P): (972) 771-7745 (W): www.rockwall.com The City of Rockwall GIS maps are continually under development and therefore subject to change without notice. While we endeavor to provide timely and accurate information, we make no guarantees. The City of Rockwall makes no warranty, express or implied, including warranties of merchantability and fitness for a particular purpose. Use of the information is the sole responsibility of the user.





OWNER'S CERTIFICATE

STATE OF TEXAS §
COUNTY OF ROCKWALL §

WHEREAS GIDEON GROVE ADDITION 2 GP CORP., BEING THE OWNER OF A TRACT OF LAND IN THE COUNTY OF ROCKWALL, STATE OF TEXAS, SAID TRACT BEING DESCRIBED AS FOLLOWS:

BEING A TRACT OF LAND SITUATED IN THE S.R. BARNES SURVEY, ABSTRACT NUMBER 13, ROCKWALL COUNTY, TEXAS AND BEING ALL OF THAT CERTAIN TRACT OF LAND DESCRIBED BY DEED TO GIDEON GROVE ADDITION 2, LTD. AS RECORDED IN INSTRUMENT NUMBER 20170000008390, OFFICIAL PUBLIC RECORDS, ROCKWALL COUNTY, TEXAS AND BEING MORE PARTICULARLY DESCRIBED BY METES AND BOUNDS AS FOLLOWS:

BEGINNING AT A 1/2" IRON ROD SET AT THE NORTHWEST CORNER OF SAID GIDEON GROVE ADDITION 2 TRACT AND THE SOUTH RIGHT-OF-WAY OF N. JOHN KING BOULEVARD (A VARIABLE WIDTH RIGHT-OF-WAY), FROM WHICH A 3/8" IRON ROD FOUND BEARS N 01°29'44" W, A DISTANCE OF 888.49 FEET MARKING THE NORTHWEST CORNER OF THAT CERTAIN 80 ACRE TRACT DESCRIBED BY DEED TO LONNIE L. GIDEON AS RECORDED IN VOLUME 307, PAGE 256, DEED RECORDS, ROCKWALL COUNTY, TEXAS;

THENCE THE FOLLOWING COURSES AND DISTANCES ALONG THE SOUTHERLY AND WESTERLY RIGHT-OF-WAY OF SAID N. JOHN KING BOULEVARD COMMON WITH THE NORTHERLY AND EASTERLY LINE OF SAID GIDEON GROVE ADDITION 2 TRACT;

S 72 $^{\circ}$ 05'05" E, A DISTANCE OF 221.92' TO A 5/8" IRON ROD WITH CAP STAMPED "SERVCO" FOUND, BEING THE BEGINNING OF A CURVE TO THE RIGHT;

WITH SAID CURVE TO THE RIGHT, AN ARC LENGTH OF 1274.04', A RADIUS OF 1040.00', WITH A CHORD BEARING WHICH BEARS S 36°59'23" E, 1195.86';

S 01°53'42" E, A DISTANCE OF 243.24' TO A 1/2" IRON ROD WITH YELLOW CAP STAMPED "PIERCE-MURRAY" SET; S 02°35'19" W, A DISTANCE OF 140.71' TO A 1/2" IRON ROD WITH YELLOW CAP STAMPED "PIERCE-MURRAY" SET;

S 01°53'42" E, A DISTANCE OF 41.83' TO A 1/2" IRON ROD WITH YELLOW CAP STAMPED "PIERCE-MURRAY" SET FOR THE BEGINNING OF A CURVE TO THE LEFT;

WITH SAID CURVE TO THE LEFT, AN ARC LENGTH OF 191.03', A RADIUS OF 1571.00', WITH A CHORD WHICH BEARS S 05°22'42" E,190.91' TO A 1/2" IRON ROD WITH YELLOW CAP STAMPED "PIERCE-MURRAY" SET;

S 81°07'57" W, A DISTANCE OF 25.65' TO A 1/2" IRON ROD WITH YELLOW CAP STAMPED "PIERCE-MURRAY" SET;

S 10°46'56" E, A DISTANCE OF 26.00'TO A 1/2" IRON ROD WITH YELLOW CAP STAMPED "PIERCE-MURRAY" SET;

S 79°13'04" W, A DISTANCE OF 17.32' TO A 1/2" IRON ROD WITH YELLOW CAP STAMPED "PIERCE-MURRAY" SET AT THE BEGINNING OF A CURVE TO THE RIGHT;

WITH SAID CURVE TO THE RIGHT, AN ARC LENGTH OF 131.03', A RADIUS OF 742.50', WITH A CHORD WHICH BEARS S 84°16'24" W, WITH A CHORD LENGTH OF 130.86';

S 83°34'16" W, A DISTANCE OF 82.52'TO A 1/2" IRON ROD WITH YELLOW CAP STAMPED "PIERCE-MURRAY" SET;

S 00°48'09" W, A DISTANCE OF 19.00' TO AN X-CUT SET IN CONCRETE FOR THE SOUTHERLY MOST SOUTHEAST CORNER OF THE HEREIN DESCRIBED TRACT AND BEING IN THE APPROXIMATE CENTER OF QUAIL RUN ROAD (A VARIABLE WIDTH RIGHT-OF-WAY)

THENCE DEPARTING SAID COMMON LINE AND ALONG THE SOUTH PROPERTY LINE OF SAID GIDEON GROVE ADDITION 2 AND THE APPROXIMATE CENTERLINE OF SAID QUAIL RUN ROAD S $89^{\circ}12'52"$ W, A DISTANCE OF 656.77'TO AN X-CUT SET IN CONCRETE FOR THE SOUTHWEST CORNER OF SAID GIDEON GROVE ADDTION 2 TRACT;

THENCE N 01°29'44" W, ALONG THE EAST LINE OF SAID GIDEON GROVE ADDITION 2 TRACT AND THE WEST LINE OF THOSE CERTAIN TRACTS OF LAND DESCRIBED AS TRACT 1 AND TRACT 2 AS DESCRIBED BY DEED TO R & R INVESTMENTS, L.P., AS RECORDED IN VOLUME 5702, PAGE 99, DEED RECORDS, ROCKWALL COUNTY, TEXAS, A DISTANCE OF 1722.62 FEET TO THE POINT OF BEGINNING. CONTAINING 30.060 ACRES OF LAND, MORE OR LESS.

NOW, THEREFORE, KNOW ALL MEN BY THESE PRESENTS:

STATE OF TEXAS §

I (WE) THE UNDERSIGNED OWNER(S) OF THE LAND SHOWN ON THIS PLAT, AND DESIGNATED HEREIN AS THE GIDEON GROVE PHASE 2 SUBDIVISION TO THE CITY OF ROCKWALL, TEXAS, AND WHOSE NAME IS SUBSCRIBED HERETO, HEREBY DEDICATE TO THE USE OF THE PUBLIC FOREVER ALL STREETS, ALLEYS, PARKS, WATER COURSES, DRAINS, EASEMENTS AND PUBLIC PLACES THEREON SHOWN ON THE PURPOSE AND CONSIDERATION THEREIN EXPRESSED. I (WE) FURTHER CERTIFY THAT ALL OTHER PARTIES WHO HAVE A MORTGAGE OR LIEN INTEREST IN THE GIDEON GROVE PHASE 2 SUBDIVISION HAVE BEEN NOTIFIED AND SIGNED THIS PLAT. I (WE) UNDERSTAND

AND DO HEREBY RESERVE THE EASEMENT STRIPS SHOWN ON THIS PLAT FOR THE PURPOSES STATED AND FOR THE MUTUAL USE AND ACCOMMODATION OF ALL UTILITIES DESIRING TO USE OR USING SAME. I (WE) ALSO UNDERSTAND THE FOLLOWING;

 $1. \ NO \ BUILDINGS \ SHALL \ BE \ CONSTRUCTED \ OR \ PLACED \ UPON, \ OVER, \ OR \ ACROSS \ THE \ UTILITY \ EASEMENTS \ AS \ DESCRIBED \ HEREIN.$

2. ANY PUBLIC UTILITY SHALL HAVE THE RIGHT TO REMOVE AND KEEP REMOVED ALL OR PART OF ANY BUILDINGS, FENCES, TREES, SHRUBS, OR OTHER GROWTHS OR IMPROVEMENTS WHICH IN ANY WAY ENDANGER OR INTERFERE WITH CONSTRUCTION, MAINTENANCE OR EFFICIENCY OF THEIR RESPECTIVE SYSTEM ON ANY OF THESE EASEMENT STRIPS; AND ANY PUBLIC UTILITY SHALL AT ALL TIMES HAVE THE RIGHT OF INGRESS OR EGRESS TO, FROM AND UPON THE SAID EASEMENT STRIPS FOR PURPOSE OF CONSTRUCTION, RECONSTRUCTION, INSPECTING, PATROLLING, MAINTAINING, AND EITHER ADDING TO OR REMOVING ALL OR PART OF THEIR RESPECTIVE SYSTEM WITHOUT THE NECESSITY OF, AT ANY TIME, PROCURING THE PERMISSION OF ANYONE.

3. THE CITY OF ROCKWALL WILL NOT BE RESPONSIBLE FOR ANY CLAIMS OF ANY NATURE RESULTING FROM OR OCCASIONED BY THE ESTABLISHMENT OF GRADE OF STREETS IN THE SUBDIVISION.

4. THE DEVELOPER AND SUBDIVISION ENGINEER SHALL BEAR TOTAL RESPONSIBILITY FOR STORM DRAIN IMPROVEMENTS.

5. THE DEVELOPER SHALL BE RESPONSIBLE FOR THE NECESSARY FACILITIES TO PROVIDE DRAINAGE PATTERNS AND DRAINAGE CONTROLS SUCH THAT PROPERTIES WITHIN THE DRAINAGE AREA ARE NOT ADVERSELY AFFECTED BY STORM DRAINAGE

6. NO HOUSE DWELLING UNIT, OR OTHER STRUCTURE SHALL BE CONSTRUCTED ON ANY LOT IN THIS ADDITION BY THE OWNER OR ANY OTHER PERSON UNTIL THE DEVELOPER AND/OR OWNER HAS COMPLIED WITH ALL REQUIREMENTS OF THE SUBDIVISION REGULATIONS OF THE CITY OF ROCKWALL REGARDING IMPROVEMENTS WITH RESPECT TO THE ENTIRE BLOCK ON THE STREET OR STREETS ON WHICH PROPERTY ABUTS, INCLUDING THE ACTUAL INSTALLATION OF STREETS WITH THE REQUIRED BASE AND PAVING, CURB AND GUTTER, WATER AND SEWER, DRAINAGE STRUCTURES, STORM STRUCTURES, STORM SEWERS, AND ALLEYS, ALL ACCORDING TO THE SPECIFICATIONS OF THE CITY OF ROCKWALL.

7. ALL NON-STANDARD, DECORATIVE SIGNS POLE/POST, HARDWARE OR OTHER NON-STANDARD ITEMS WILL BE CONSTRUCTED, MAINTAINED, REPAIRED AND REPLACED BY THE HOME OWNERS ASSOCIATION.

8. LOT 4X, BLOCK A; LOT 1X, BLOCK B; LOT 3X, BLOCK B; LOT 1X, BLOCK C; LOT 18X, BLOCK C; LOT 23X, BLOCK C; LOT 27X, BLOCK C; LOT 28X, BLOCK C; LOT 1X, BLOCK D; LOT 14X, BLOCK D; LOT 1X, BLOCK E; LOT 6X, BLOCK E; AND ALL OPEN SPACE

UNTIL AN ESCROW DEPOSIT, SUFFICIENT TO PAY FOR THE COST OF SUCH IMPROVEMENTS, AS DETERMINED BY THE CITY'S ENGINEER AND/OR CITY ADMINISTRATOR, COMPUTED ON A PRIVATE COMMERCIAL RATE BASIS, HAS BEEN MADE WITH THE CITY SECRETARY, ACCOMPANIED BY AN AGREEMENT SIGNED BY THE DEVELOPER AND/OR OWNER, AUTHORIZING THE CITY TO MAKE SUCH IMPROVEMENTS AT PREVAILING PRIVATE COMMERCIAL RATES, OR HAVE THE SAME MADE BY A CONTRACTOR AND PAY FOR THE SAME OUT OF THE ESCROW DEPOSIT, SHOULD THE DEVELOPER AND/OR OWNER FAIL OR REFUSE TO INSTALL THE REQUIRED IMPROVEMENTS WITHIN THE TIME STATED IN SUCH WRITTEN AGREEMENT, BUT IN NO CASE SHALL THE CITY BE OBLIGATED TO MAKE SUCH IMPROVEMENTS ITSELF. SUCH DEPOSIT MAY BE USED BY THE OWNER AND/OR DEVELOPER AS PROGRESS PAYMENTS AS THE WORK PROGRESSES IN MAKING SUCH IMPROVEMENTS BY MAKING CERTIFIED REQUISITIONS TO THE CITY SECRETARY,

UNTIL THE DEVELOPER AND/OR OWNER FILES A CORPORATE SURETY BOND WITH THE CITY SECRETARY IN A SUM EQUAL TO THE COST OF SUCH IMPROVEMENTS FOR THE DESIGNATED AREA, GUARANTEEING THE INSTALLATION THEREOF WITHIN THE TIME STATED IN THE BOND, WHICH TIME SHALL BE FIXED BY THE CITY COUNCIL OF THE CITY OF ROCKWALL.

I (WE) FURTHER ACKNOWLEDGE THAT THE DEDICATIONS AND/OR EXACTION'S MADE HEREIN ARE PROPORTIONAL TO THE IMPACT OF THE SUBDIVISION UPON THE PUBLIC SERVICES REQUIRED IN ORDER THAT THE DEVELOPMENT WILL COMPORT WITH THE PRESENT AND FUTURE GROWTH NEEDS OF THE CITY; I (WE), MY (OUR) SUCCESSORS AND ASSIGNS HEREBY WAIVE ANY CLAIM, DAMAGE, OR CAUSE OF ACTION THAT I (WE) MAY HAVE AS A RESULT OF THE DEDICATION OF EXACTIONS MADE HEREIN.

Property Owner Signature

STATE OF TEXAS §

COUNTY OF ROCKWALL §

BEFORE ME, THE UNDERSIGNED AUTHORITY, ON THIS DAY PERSONALLY APPEARED GIDEON GROVE ADDITION 2 GP CORP., KNOWN TO ME TO BE THE PERSON WHOSE NAME IS SUBSCRIBED TO THE FOREGOING INSTRUMENT, AND ACKNOWLEDGED TO ME THAT HE EXECUTED THE SAME FOR THE PURPOSE AND CONSIDERATION THEREIN STATED.

GIVEN UPON MY HAND AND SEAL OF OFFICE THIS _____ DAY OF ____

NOTARY PUBLIC IN AND FOR THE STATE OF TEXAS

SUPPORTED BY EVIDENCE OF WORK DONE; OR

MY COMMISSION EXPIRES

SIGNATURE OF PARTY WITH MORTGAGE OR LIEN INTEREST [IF APPLICABLE:]

STATE OF TEXAS §

(817) 239-5646

TBPLS FIRM REGISTRATION NO. 10194437

COUNTY OF ROCKWALL §

BEFORE ME, THE UNDERSIGNED AUTHORITY, ON THIS DAY PERSONALLY APPEARED GIDEON GROVE ADDITION 2 GP CORP., KNOWN TO ME TO BE THE PERSON WHOSE NAME IS SUBSCRIBED TO THE FOREGOING INSTRUMENT, AND ACKNOWLEDGED TO ME THAT HE EXECUTED THE SAME FOR THE PURPOSE AND CONSIDERATION THEREIN STATED.

GIVEN UPON MY HAND AND SEAL OF OFFICE THIS _____ DAY OF ____

NOTARY PUBLIC IN AND FOR THE STATE OF TEXAS

MY COMMISSION EXPIRES

	APPROVED: I hereby certify that the above and foregoing plat of an addition to the City of Rockwall, Texas, was approved by the City Council of the City of Rockwall on theday of, 2021.
PIERCE-MURRAY	This approval shall be invalid unless the approved plat for such addition is recorded in the office of the County Clerk of Rockwall, County, Texas, within one hundred eighty (180) days from said date of final approval.
AND SOLUTIONS Engineering Surveying	WITNESS OUR HANDS, thisday of, 2021.
800 TALLYHO CIRCLE	

Planning & Zoning Commission, Chairman

MAYOR, CITY OF ROCKWALL CITY SECRETARY CITY ENGINEER

Date

LINE BEARING DISTANCE |S 81°07'57" W |25.65' S 10°46'56" E | 26.00 S 79°13'04" W 17.32 L3 |S 83°34'16" W |82.52' L4 L5 N 01°23'14" W 32.50 |S 01°12'10" W |41.19' L6 |S 84°30'41" E |41.61' |S 87°09'12" E |7.07' L8 19 |S 86°54'40" E | 35.50 $|N| 05^{\circ}05'54'' E | 36.61$ |N 05°05'54" E |7.30' 111 S 84°52'43" E | 40.71 L12 L13 | S 02°50'48" W | 7.07' L14 | S 02°50'48" W | 35.36 L16 | N 48°40'32" E | 3.49' S 83°34'03" E 39.68 L17 L18 N 06°06'28" E |4.21' L19 N 06°06'28" E | 40.55 L20 | *S 42*°09'12" *E* | 15.12 | S 02°50'48" W | 4.83' L21 L22 S 02°50'48" W | 37.59 L23 | N 87°09'12" W | 35.36' L24 | N 87°09'12" W | 7.07' N 42°09'12" W | 15.12 N 41°25'46" W 20.00 S 42°09'12" E | 10.67 L28 L29 N 20°21'43" W |44.23 L30 N 23°49'06" W 23.71 N 26°05'46" W |46.21' L31 L32 N 30°13'35" W |21.75 L33 N 47°50'48" E | 7.82' | S 88°30'16" W | 72.39 L34 |N 88°30'19" E | 29.05' L35 | S 54°23'02" W | 13.19' L36 | S 47°50'48" W | 35.63

LEGEND: OFFICIAL PUBLIC RECORDS, ROCKWALL COUNTY, TEXAS 1/2" IRON ROD W/YELLOW CAP STAMPED "PIERCE-MURRAY" SET BL **BUILDING LINE** UTILITY EASEMENT DE DRAINAGE EASEMENT OPE OPEN SPACE EASEMENT MIN. FFE MINIMUM FINISHED FLOOR ELEVATION AC. ETJ EXTRA TERRITORIAL JURISDICTION <u>VISIBILITY AND SIDEWALK EASEMENT</u> LAND USE TABLE **RESIDENTIAL LOTS** 84 NON-RESIDENTIAL LOTS 11 RESIDENTIAL ACREAGE 16.089 AC.

NET ACREAGE

TOTAL ACREAGE

7.051 AC.

6.920 AC.

0.000 AC.

23.140 AC.

30.060 AC.

NON-RESIDENTIAL ACREAGE

RIGHT OF WAY DEDICATION

PARK ACREAGE

CURVE	ARC LENGTH	RADIUS	DELTA ANGLE	CHORD BEARING	CHORD LENGTH
C1	1274.04'	1040.00'	70°11′23″	S 36°59'23" E	1195.86'
C2	191.03'	1571.00'	6°58'01"	S 05°22'42" E	190.91'
<i>C3</i>	131.03'	742.50'	10°06'40"	S 84°16′24" W	130.86'
C4	588.50'	825.00'	40°52′15″	S 21°43'04" E	576.10'
C5	79.00'	50.00'	90°31′27″	S 43°58'46" W	71.03'
C6	78.54'	50.00'	90°00'00"	N 45°45'30" W	70.71'
<i>C7</i>	78.54'	50.00'	90°00'00"	N 44°14'30" E	70.71'
<i>C8</i>	372.08'	515.00'	41°23'42"	N 21°27'21" W	364.04'
<i>C</i> 9	106.44'	150.00'	40°39'28"	N 21°49'28" W	104.22'
C10	236.31'	275.00'	49°14'02"	S 66°46'13" E	229.10'
C11	12.87'	800.00'	0°55′18"	N 36°03'55" W	12.87'
C12	6.55'	850.00'	0°26′29″	N 01°30′12" W	6.55'
C13	4.39'	9.50'	26°28'59"	S 14°31'27" E	4.35'
C14	379.82'	60.50'	359°42'22"	N 64°25'20" W	0.31'
C15	4.39'	9.50'	26°28'59"	N 77°31′01" W	4.35'
C16	3.87'	9.50'	23°20'43"	S 77°34'08" W	3.84'
C17	4.81'	9.50'	28°58'55"	N 13°43'57" E	4.75'
C18	4.35'	9.50'	26°14'39"	N 13°52'50" W	4.31'
C19	4.35'	9.50'	26°14'39"	S 77°38'11" E	4.31'
C20	17.41'	490.00'	2°02'09"	N 32°11′58" W	17.41'
C21	15.17'	175.00'	4°58'04"	S 03°58'46" E	15.17'
C22	39.22'	25.00'	89°53'30"	N 46°26'29" W	35.32'
C23	43.95'	25.00'	100°43'26"	N 48°51'59" E	38.50'
C24	5.30'	300.00'	1°00'41"	S 89°07'06" W	5.30'
C25	14.64'	9.50'	88°17'22"	N 47°14'33" W	13.23'
C26	269.25'	57.50'	268°17'23"	S 42°45'26" W	82.52'
C27	89.19'	850.00'	6°00'42"	S 51°22'41" W	89.14'
C28	96.98'	850.00'	6°32'14"	S 51°06'55" W	96.93'
C29	15.16'	782.50'	1°06'37"	N 47°45'04" E	15.16'

GENERAL NOTES

1. BEARINGS BASED ON TEXAS COORDINATE SYSTEM, NAD 83, NORTH CENTRAL ZONE 4202, VIA THE ALLTERRA RTKNET VRS NETWORK.

2. IT SHALL BE THE POLICY OF THE CITY OF ROCKWALL TO WITHHOLD ISSUING BUILDING PERMITS UNTIL ALL STREETS, WATER, SEWER AND STORM DRAINAGE SYSTEMS HAVE BEEN ACCEPTED BY THE CITY. THE APPROVAL OF A PLAT BY THE CITY DOES NOT CONSTITUTE ANY REPRESENTATION, ASSURANCE OR GUARANTEE THAT ANY BUILDING WITHIN SUCH PLAT SHALL BE APPROVED, AUTHORIZED OR PERMIT THEREFORE ISSUED, NOR SHALL SUCH APPROVAL CONSTITUTE ANY REPRESENTATION, ASSURANCE OR GUARANTEE BY THE CITY OF THE ADEQUACY AND AVAILABILITY FOR WATER FOR PERSONAL USE AND FIRE PROTECTION WITHIN SUCH PLAT, AS REQUIRED UNDER ORDINANCE 83-54.

3. THE SUBJECT PROPERTY IS WITHIN ZONE X (AREAS DETERMINED TO BE OUTSIDE THE 0.2% ANNUAL CHANCE FLOODPLAIN) AS INDICATED BY FEDERAL EMERGENCY MANAGEMENT AGENCY FLOOD MAPS. SEE PANEL 48397C0030L, DATED SEPTEMBER 26, 2008.

SURVEYOR'S CERTIFICATION

I, CAMDEN D. PIERCE, DO HEREBY CERTIFY THAT I PREPARED THIS PLAT FROM AN ACTUAL AND ACCURATE SURVEY OF THE LAND AND THAT THE CORNER MONUMENTS SHOWN THEREON AS "SET" WERE PROPERLY PLACED UNDER MY DIRECTION AND SUPERVISION.

PRELIMINARY, THIS DOCUMENT SHALL NOT BE RECORDED FOR ANY PURPOSE AND SHALL NOT BE USED OR VIEWED OR RELIED UPON AS A FINAL SURVEY DOCUMENT

CAMDEN D. PIERCE, RPLS 6791 DATE: JANUARY ______, 202

GIDEON GROVE PHASE 2

LOTS 1-12, 4X, BLOCK A; LOTS 1-4, 1X, 3X, BLOCK B; LOTS 1-29, 1X, 18X, 23X, 27X, 28X, BLOCK C; LOTS 1-26, 1X, 14X, BLOCK D; LOTS 1-13, 1X, 6X, BLOCK E; BEING 30.060 ACRES OF LAND SITUATED IN THE S.R. BARNES SURVEY, ABSTRACT NUMBER 13, CITY OF ROCKWALL, ROCKWALL COUNTY, TEXAS

SHEET 2 OF 2 CASE NO. P2021-019



MEMORANDUM

TO: Mary Smith, Interim City Manager

CC: Honorable Mayor and City Council

FROM: Ryan Miller, Director of Planning and Zoning

DATE: May 17, 2021

SUBJECT: P2021-020; PRELIMINARY PLAT FOR LOTS 1-6, BLOCK A, FIT SPORT

LIFE ADDITION

Attachments
Case Memo
Development Application
Location Map
Preliminary Plat

Summary/Background Information

Consider a request by Randall Eardley of Weir & Associates, Inc. on behalf of Stephen Doyle of Structured REA-Rockwall Land, LLC for the approval of a*Preliminary Plat* for Lots 1-6, Block A, Fit Sport Life Addition being a 55.784-acre tract of land identified as a portion of Tract 22 and all of Tracts 22-2 & 24 of the R. Irvine Survey, Abstract No. 120, City of Rockwall, Rockwall County, Texas, zoned Commercial (C) District, situated within the IH-30 Overlay (IH-30 OV) and FM-549 Overlay (FM-549 OV) Districts, generally located at the southeast corner of the intersection of Corporate Crossing [*FM-549*] and the IH-30 Frontage Road, and take any action necessary.

Action Needed

The City Council is being asked to approve, approve with condition, or deny the proposed Preliminary Plat.



385 S. GOLIAD STREET • ROCKWALL, TX 75087 PHONE: (972) 771-7745 • EMAIL: PLANNING@ROCKWALL.COM

TO: Mayor and City Council

DATE: May 17, 2021

APPLICANT: Randall Eardley; Weir & Associates, Inc.

CASE NUMBER: P2021-020; Preliminary Plat for Lots 1-6, Block A, Fit Sport Life Addition

SUMMARY

Consider a request by Randall Eardley of Weir & Associates, Inc. on behalf of Stephen Doyle of Structured REA-Rockwall Land, LLC for the approval of a <u>Preliminary Plat</u> for Lots 1-6, Block A, Fit Sport Life Addition being a 55.784-acre tract of land identified as a portion of Tract 22 and all of Tracts 22-2 & 24 of the R. Irvine Survey, Abstract No. 120, City of Rockwall, Rockwall County, Texas, zoned Commercial (C) District, situated within the IH-30 Overlay (IH-30 OV) and FM-549 Overlay (FM-549 OV) Districts, generally located at the southeast corner of the intersection of Corporate Crossing [FM-549] and the IH-30 Frontage Road, and take any action necessary.

PLAT INFORMATION

- The purpose of the applicant's request is to preliminary plat a 55.784-acre tract of land (i.e. a portion of Tract 22 and all of Tracts 22-2 & 24 of the R. Irvine Survey, Abstract No. 120) into six (6) lots (i.e. Lots 1-6, Block A, Fit Sport Life Addition) for the purpose of laying out the proposed subdivision of land and the necessary easements (e.g. fire lane, public access/right-of-way, utilities, and drainage) for the future development of the subject property. Additionally, the applicant will be dedicating 60-feet of right-of-way for the purpose of establishing ingress and egress from Corporate Crossing and the IH-30 Frontage Road; however, Lot 5, Block A, will only be accessible via Capital Boulevard and the extension of Data Drive. It should be noted that the applicant has submitted a site plan [i.e. Case No. SP2021-010] concurrently with this preliminary plat. The purpose of the site plan is to facilitate the construction of a ~87,155 SF sports and recreation facility on Lot 1, Block A.
- ☑ The purpose of the preliminary plat is to provide sufficient information to evaluate and review the general design of the development proposed with Case No. SP2021-010, to ensure compliance with the density and dimensional requirement stipulated for the Commercial (C) District by the Unified Development Code (UDC), to ensure conformance with the OURHometown Vision 2040 Comprehensive Plan and the Master Thoroughfare Plan, and the requirements of Chapter 38, Subdivisions, of the Municipal Code of Ordinances. The proposed preliminary plat appears to meet these requirements and the intent of these documents.
- ☑ The surveyor has completed the majority of the technical revisions requested by staff, and this plat -- conforming to the requirements for plats as stipulated by the Subdivision Ordinance in the Municipal Code of Ordinances -- is recommended for conditional approval pending the completion of final technical modifications and submittal requirements.
- ☑ Conditional approval of this plat by the City Council shall constitute approval subject to the conditions stipulated in the *Conditions of Approval* section below.
- ☑ With the exception of the items listed in the *Conditions of Approval* section of this case memo, this plat is in substantial compliance with the requirements of the *Subdivision Ordinance* in the Municipal Code of Ordinances.

CONDITIONS OF APPROVAL

If the City Council chooses to approve the preliminary plat for *Lots 1-6, Block A, Fit Sport Life Addition*, staff would propose the following conditions of approval:

- (1) All technical comments from City Staff (i.e. Engineering, Planning and Fire Department) shall be addressed prior to submittal of civil engineering plans; and,
- (2) Any construction resulting from the approval of this plat shall conform to the requirements set forth by the Unified Development Code (UDC), the International Building Code (IBC), the Rockwall Municipal Code of Ordinances, city adopted engineering and fire codes and with all other applicable regulatory requirements administered and/or enforced by the state and federal government.

PLANNING AND ZONING COMMISSION

On May 11, 2021, the Planning and Zoning Commission approved a motion to approve the *Preliminary Plat* for *Lots 1-6, Block A, Fit Sport Life Addition* with the conditions of approval by a vote of 5-o, with Commissioners Moeller and Conway absent.

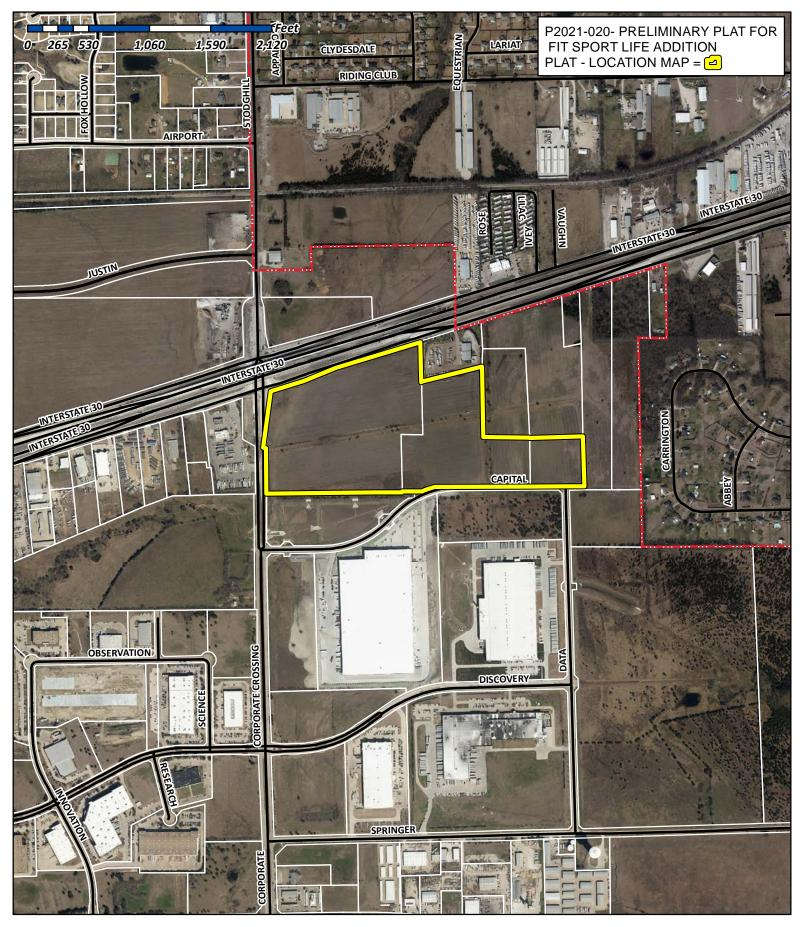


DEVELOPMENT APPLICATION

City of Rockwall
Planning and Zoning Department
385 S. Goliad Street Rockwall, Texas 75087

PLANNING & ZONING CASE	NO.
	NOT CONSIDERED ACCEPTED BY THE DIRECTOR AND CITY ENGINEER HAVE
DIRECTOR OF PLANNING:	
CITY ENGINEER:	

PLEASE CHECK THE	APPROPRIATE BOX BELOW TO	INDICATE THE TYPE O	F DEVELOPMENT REG	QUEST [S	SELECT C	NLY ONE BOX]	l:	
PLATTING APPLIC MASTER PLAT PRELIMINARY FINAL PLAT (\$3 REPLAT (\$300.0 AMENDING OR PLAT REINSTAT SITE PLAN APPLIC AMENDED SITE	ZONING APPLICATION FEES: ☐ ZONING CHANGE (\$200.00 + \$15.00 ACRE) ¹ ☐ SPECIFIC USE PERMIT (\$200.00 + \$15.00 ACRE) ¹ ☐ PD DEVELOPMENT PLANS (\$200.00 + \$15.00 ACRE) ¹ OTHER APPLICATION FEES: ☐ TREE REMOVAL (\$75.00) ☐ VARIANCE REQUEST (\$100.00) NOTES: ¹: IN DETERMINING THE FEE, PLEASE USE THE EXACT ACREAGE WHEN MULTIPLYING BY THE PER ACRE AMOUNT. FOR REQUESTS ON LESS THAN ONE ACRE, ROUND UP TO ONE (1) ACRE.							
	DEMATION IN FACE PRINTS							
ADDRES	ORMATION [PLEASE PRINT]							
							DI GOI	
SUBDIVISIO		. (LOT		BLOCK	
GENERAL LOCATION	Southeast corner	of IH 30 and Co	orporate Crossi	ng				
ZONING, SITE P	LAN AND PLATTING IN	ORMATION [PLEAS	SE PRINT]					
CURRENT ZONING	Commercial C		CURRENT USE	Va	Vacant			
PROPOSED ZONING	S N/A		PROPOSED USE	Sp	Sports Complex			
ACREAG	55.784 total	LOTS [CURRENT	0		LOTS [PROPOSED] 6			
REGARD TO ITS	D PLATS: BY CHECKING THIS BO. APPROVAL PROCESS, AND FAILU DENIAL OF YOUR CASE.							
OWNER/APPLIC	ANT/AGENT INFORMAT	TION [PLEASE PRINT/CH	ECK THE PRIMARY CON	TACT/OR	IGINAL SIG	GNATURES ARE	REQUIRED]	
☐ OWNER		Structured REA-Rockwall Land, LLC			Wier & Associates, Inc.			
CONTACT PERSON	Stephen Doyle		CONTACT PERSON	Ran	Randall Eardley			
ADDRESS	171 N Aberdeen Str	eet, Suite 400	ADDRESS	2201	E. La	mar Blvd,	Ste 200E	
CITY, STATE & ZIP	Chicago, Illinois 606	607	CITY, STATE & ZIP	Arlington, Texas 76006				
PHONE	847-951-8974		PHONE	817-	817-467-7700			
E-MAIL	SteveD@structured	lrea.com	E-MAIL	Ranc	RandyE@WierAssociates.com			
SEFORE ME, THE UNDE STATED THE INFORMAT I HEREBY CERTIFY THAT 1.036.76 April	. 20 21 BY SIGNING	TRUE AND CERTIFIED THE SE OF THIS APPLICATION; A T OF THIS APPLICATION, HA THIS APPLICATION, I AGR	E FOLLOWING: LL INFORMATION SUBMITI AS BEEN PAID TO THE CITY EE THAT THE CITY OF RO	TED HEREI OF ROCK	(WALL ON I.E. "CITY")	AND CORRECT; ATTHIS THE	16th AND PERMITTED	ATION FEE OF DAY OF D TO PROVIDE
	ED WITHIN THIS APPLICATION TO TION WITH THIS APPLICATION, IF SUC	CH REPRODUCTION IS ASSO	OCIATED OR IN RESPONSE	TO A REC				INFORMATION
GIVEN UNDER MY HAND) AND SEAL OF OFFICE ON THIS TH	<u></u>	, 20	21 	TARY AAA	Pust Nic	holas Upchurch	
	OWNER'S SIGNATURE	Stephen	DOYLE				ID NUMBER 132908978	
NOTARY PURUC IN AND	FOR THE STATE OF TEXAS	onial 1, alas	- 1		MYCOME	MSSION FXPIRES	MMISSION EXPIRES	ob/oz

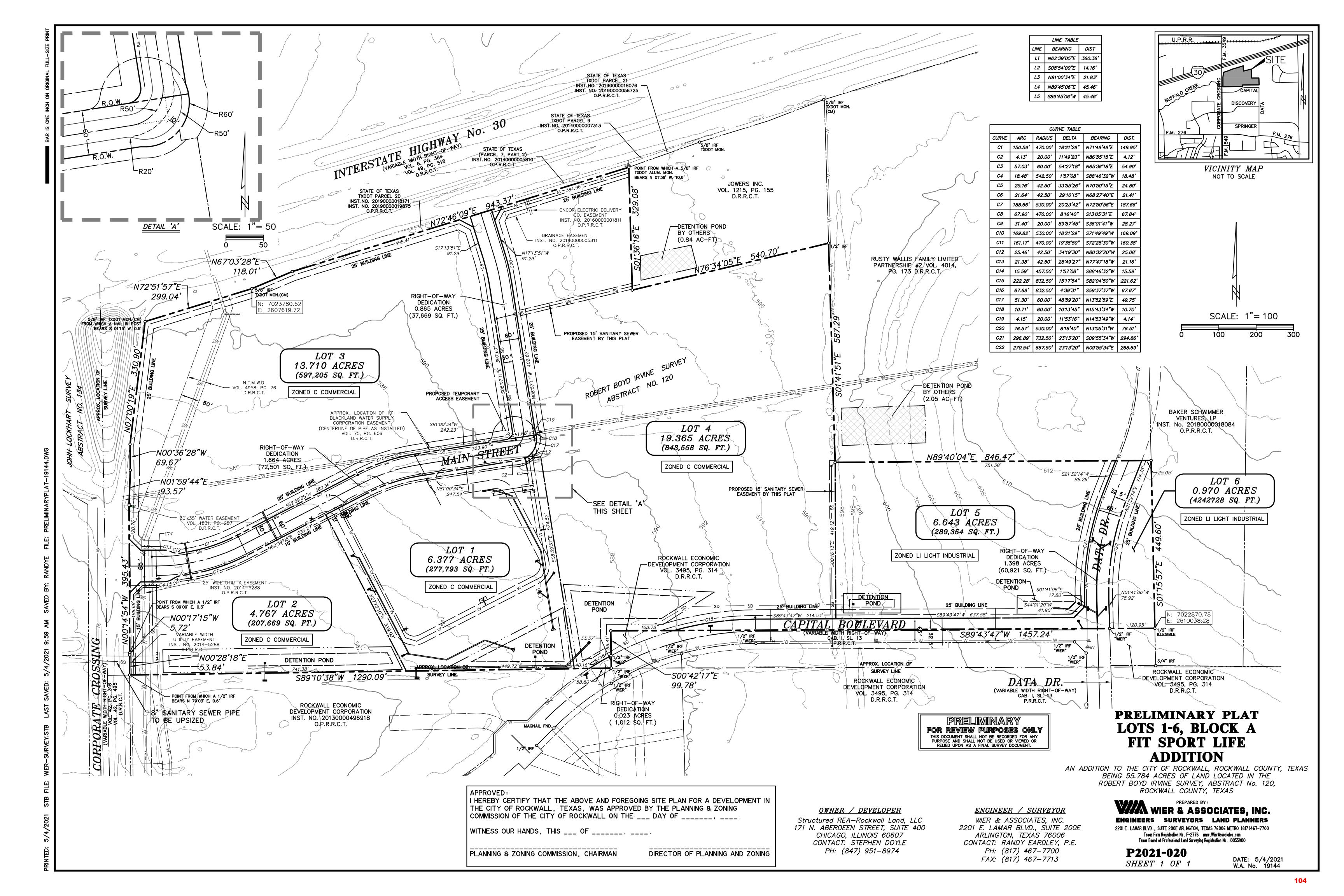




City of Rockwall

Planning & Zoning Department 385 S. Goliad Street Rockwall, Texas 75032 (P): (972) 771-7745 (W): www.rockwall.com The City of Rockwall GIS maps are continually under development and therefore subject to change without notice. While we endeavor to provide timely and accurate information, we make no guarantees. The City of Rockwall makes no warranty, express or implied, including warranties of merchantability and fitness for a particular purpose. Use of the information is the sole responsibility of the user.







MEMORANDUM

TO: Mayor and Council Members

FROM: Hotel Occupancy Tax Sub-committee Members

Mary Smith, Interim City Manager

DATE: Mary 14, 2021

SUBJECT: Rockwall Professional Firefighters – State Convention

The Rockwall Professional Firefighters Association is requesting HOT funds to assist in the preparation and running of the Annual convention of the Texas Association of Firefighters. The convention will be held at the Hilton July 11 – 16. The convention is expected to draw at least 300 attendees for a 5- night stay with about 200 coming in either earlier or staying later for additional room nights. Several hotels near the Harbor will host attendees as well since this exceeds the capacity of the Hilton alone.

The Rockwall Association is requesting funds to promote and advertise the convention as well as several activities to showcase Rockwall including activities downtown. Other expenses such as local transportation will cut down on traffic from the convention and help to make it a first-class convention experience in Rockwall. A complete application and typed breakdown are attached as the application may not come through clearly.

The subcommittee reviewed the request which totaled \$76,610 and isolated a couple of expenses related to the convention bid expense and promotional items for which they are not suggesting any funding.

Prior to Council action on the above, the Hotel Occupancy Tax budget is as follows:

Fund Balance carried forward \$823,355

Budgeted Revenues 750,000

Previously Allocated Funding (618,915)

Projected Fund Balance \$954,440

Subcommittee members Kevin Fowler, Dana Macalik, and Bennie Daniels discussed the request and recommend \$66,341 be awarded from hotel occupancy taxes for this event. Council is asked to consider approving the funds as recommended by the subcommittee and authorizing the Interim City Manager to execute the agreement with the Association. The agreement will state that any unused funds must be repaid after they make a final report on the convention.



Event: Texas State Association of Firefighters 2021 Convention

Dates: July 11-16, 2021

Website Address:

Tsaff2021convention.org

www.rockwallfirefighters.org

https://www.tsaff.org/events/tsaff-convention https://www.facebook.com/tsaff2021convention

PO Box 411, Rockwall, TX 75087

214-802-2361

Primary Contact:

Michael Caffey President

RPFA

311 South Fannin, Rockwall, TX 75087

214-802-2361

mcaffey@rockwallfirefighters.org

Secondary Contact:

Jay McKee

Treasurer

RPFA

113 Midnight Drive, Royse City TX 75189

214-726-5226

jmckee@rockwallfirefighters.org

The Rockwall Professional Firefighters Association (RPFA) and the Garland Fire Fighters Association (GFFA) are hosting the Bi-annual Texas State Association of Fire Fighters (TSAFF) Convention. The TSAFF Convention is held every other year in different cities throughout the State of Texas. This is where many things are accomplished including: charitable decisions, budgets, officer elections, state legislative issues, and multiple groups regarding the direction and initiatives of the State Association. The RPFA and GFFA has bid and won the convention in order to show pride in our cities by bringing direct monies and tax dollars that week, while promoting all our cities have to offer to gain future travelers, business, gatherings, and conventions beyond just the State Convention. In particular, Rockwall will be the primary beneficiary as all attendees will be lodged in Rockwall Hotels and all meetings will be held at the Hilton Rockwall. In addition, all food and beverage during the day will take place in Rockwall. There are 5 nightly activities (Sunday-Thursday nights) of which 4 of the 5 are in Rockwall. We hope to not only bring money and attention to Rockwall, but strive to make an impression on several hundred firefighters whom are involved with and run businesses of their own.

We clearly meet the objectives of the HOT fund program by utilizing and promoting all areas of Rockwall. The Harbor will be the center of attention, while there are events as well taking place in Downtown and throughout the city. We are conducting a concert in Rockwall (either downtown or the Harbor, tbd) which will fall in line as Rockwall's Free Live Music Capital of North Texas North. In addition, through our program book we will promote our parks, museums, and City events including: Founder's Day, Concert on the Lake, Rib Run, The Chamber, Kiwanas and Rotary events and more.

Although, we will have representation from Associations from across the State of Texas, this is not a mandatory event. Thus, we will make a very strong effort to entice more bookings through aggressive marketing and providing top notch entertainment. This is the primary reason for the need of HOT funds. This event has not been held in DFW since the early 2000's. DFW also has the largest concentration of Associations. Combine that with the State opening up, post COVID, this is expected to be the largest attended convention in 20 years. That will happen as long as we aggressively advertise and provide wanted and needed entertainment. In addition to several hundred delegates from various Associations attending we expect a large contingency of firefighters coming just for the nightly events and staying overnight, and in some cases, multiple nights in local Rockwall hotels.

More than a third of our current delegates registered have booked for a couple of days before and/or after, treating the business trip as vacation as well. So even though the Convention only requires a 5 night stay, many are staying 7-9 nights. The Hilton is close to capacity, and we will have overflow bookings to Springhill Suites, Hyatt, and Hilton Tru.

See applicable numbers below and thank you for your commitment to our beloved City and considering our request for funding.

Sincerely,
Michael Caffey, President
Rockwall Professional Firefighters Association

Event history data:

- 5 nights and 5 days with about 1/3 of attendees staying an extra 1-3 days
- Approximately 300 attendees for the week and 200 more that come in for 1-3 days for nightly events.

Financial data:

- All monies collected and expensed will be kept separate from any and all other operational funds used for the RPFA or the GFFA
- The rooms rented for the week will be about 1500 / 5 nights with some staying longer.

Funding Requested:

- Advertising, consulting, website management: \$5000
- Advertising /program book promoting the city & banners for events: \$5500
- Entertainment: Monday and Thursday nights: \$13,500
- Food & beverage for events: Clay shoot, Sunday, Rockwall Gun Club. Concert, Monday, Downtown Rockwall. President's dinner, Thursday at the Hilton: \$14,050
- Facility Fee: Rockwall Gun Club: \$1500
- Promotional items: shirts & other promotions: \$8200
- Transportation for the week: \$9074
- AV Equipment: \$17,717 (see itemized attachment)
- Initial bid cost including flight, hotel, and promotional items: \$2069
- Total funding requested: \$76,610



Hotel Occupancy Tax

Program Year 2021

Application

MUST BE TYPED or PRINTED

Deliver to: City of Rockwall Finance Office

Attn: Lea Ann Ewing 385 S. Goliad St., Rockwall, TX 75087

Ph. 972-771-7700 Fax 972-771-7728 lewing@rockwall.com

Organization Name: Reduch Purkerional Fire toller Assuration Name of Event: Toxis Stale Associative of Fire Fully 2021 Conviction

Date(s) of Event: ブレッ ハー(、 へいへ)

Website Address: rayling after the truth or frighth was /to ff zor courting

Mailing Address: YU BUX 411 Made of TX 75087

Physical Address:

Telephone: \ [4](1-23()

Fax:

Primary Contact Name: Hickar Coffey, President

(Project Director)

Mailing Address: 311 S. Fannin, Newwell 71/2 15087

Email Address: MCAFEG @ WULWAN five fighters, by y

Telephone: 14,361-13(1

Secondary Contact Name: Jay Hulle Jimswerk (President/Board Chairman)

113 Hi dright Drive Royse City, TX 75/89 Mailing Address:

Email Address:) melle of you down & Fire Eight 5.004

Telephone: 24726-5226

- COMPLETE AN APPLICATION FOR EACH EVENT/PROGRAM/EXHIBIT REQUESTING FUNDS
- INCOMPLETE APPLICATIONS WILL NOT BE FORWARDED TO THE COUNCIL SUBCOMMITTEE

1.	Mark an funds in t	"X" next to the cate the attached budget	gory or carequest.	ategories th	at your org	ganization is reque	esting		
	\	Advertising/Tour Conducting solicit and delegates to co	ation or p	romotional	programs	that encourage to	() urists		
	×	Arts Providing encourathe arts as it releashibition of the m	ates to the	promotion, he presenta	improvemention, perfo	ormance executio	on of		
		Historical Providing historical encouragement to City of Rockwall.		on, preserva		ams and	the		
2.	Describe the program or event for the upcoming fiscal year (Oct. 1 2020 - Sept. 30, 2021) that you are requesting Hotel Tax funding. What is your event and why are you having it? Stopping L 248 colonication.								
3.	How does 1 above (p	loes the event/program meet the definition of the categories listed in Item No. e (promotion of tourism and the hotel industry in the City of Rockwall)? Styling I was a styling of the categories listed in Item No.							
4.	City-owne	d property?	t/program that the organization is requesting Hotel Tax funds held in/on						
5.		organization program if held on City Name of Insurance							
6.	Provide 3 y or event de	vears attendance his scribed in Item No. 2	tory for th 2 above.	ne above lis	ted program	ns, activities, exhi	oits		
	TIAX7 V	Event UN Combin UN Combin US Combin	Year \U \U \U \	Event Duration (in Days)	Audience Size Yul Yul	# of Attendees in hotel rooms (ii) / [[] 7 void [] A TWY (W.) A CONTROL OF A CONT	un hijhts wholes 4151.		

Question 2

The Rockwall Professional Firefighters Association (RPFA) and the Garland Fire Fighters Association (GFFA) are hosting the Bi-annual Texas State Association of Fire Fighters (TSAFF) Convention. The TSAFF Convention is held every other year in different cities throughout the State of Texas. This is where many things are accomplished including: charitable decisions, budgets, officer elections, state legislative issues, and multiple groups regarding the direction and initiatives of the State Association. The RPFA and GFFA has bid and won the convention in order to show pride in our cities by bringing direct monies and tax dollars that week, while promoting all our cities have to offer to gain future travelers, business, gatherings, and conventions beyond just the State Convention. In particular, Rockwall will be the primary beneficiary as all attendees will be lodged in Rockwall Hotels and all meetings will be held at the Hilton Rockwall. In addition, all food and beverage during the day will take place in Rockwall. There are 5 nightly activities (Sunday-Thursday nights) of which 4 of the 5 are in Rockwall. We hope to not only bring money and attention to Rockwall, but strive to make an impression on several hundred firefighters whom are involved with and run businesses of their own.

Question 3

We clearly meet the objectives of the HOT fund program by utilizing and promoting all areas of Rockwall. The Harbor will be the center of attention, while there are events as well taking place in Downtown and throughout the city. We are conducting a concert in Rockwall (either downtown or the Harbor, tbd) which will fall in line as Rockwall's Free Live Music Capital of North Texas North. In addition, through our program book we will promote our parks, museums, and City events including: Founder's Day, Concert on the Lake, Rib Run, The Chamber, Kiwanas and Rotary events and more.

112

- 7. What specific market will you target with the event/program's marketing plan?

 Attach up to 3 examples and evidence of marketing area and readership (Label Exhibit C).
- 8. The City of Rockwall must require segregated accounting of its Hotel funds. Organizations must maintain and account for revenue provided from the tax authorized by section 351.101(a) within one of the two options listed below.
 - Separate checking account without combining with any other revenues or maintained in any other bank account or
 - b) Maintain a line item accounting, whereby the Hotel revenues may not be combined with any other revenues or expenditures. The funds may be maintained in the same bank account, provided they are reported as a separate line item in the organization's budget. Interest earned on the Hotel revenues must be used to support the event/program as well.

Will the organization be able to segregate the accounting process in either a) or b) above? Yes

9. Provide all of the following documentation with this application and label each as outlined below.

Exhibit A	Proposed budget for each event/program using attached form
Exhibit B	Letter of determination certifying federal tax exempt 501(c)(3)
	status
Exhibit C	Examples and evidence of marketing area and readership (limit 3)
Exhibit D	List members of the governing body including name, position,
	mailing address and phone number Shi effect ment
Exhibit E	mailing address and phone number Sit chart W-9 Form https://www.irs.gov/pub/irs-pdf/fw9.pdf? Sit chart
Exhibit F	Form 1295 https://www.ethirs.state.tr.us/whatsnew/elf_info_form1205.htm

We certify, to the best of our ability, that the information in this application, including all exhibits and supporting documentation is true and correct to the best of our knowledge. It is understood and agreed that any funds awarded as a/result of this application will be used for the purpose set for herein and the program guidelines.

President/Board Chairman:

Date 5-10-1 Print Name Hickard Caffry
Signature

Event/Program Director:

Date 5-10-21

Print Name Hickel (after Signature)

Both signatures are required for the application to be complete.

Question 7

Although, we will have representation from Associations from across the State of Texas, this is not a mandatory event. Thus, we will make a very strong effort to entice more bookings through aggressive marketing and providing top notch entertainment. This is the primary reason for the need of HOT funds. This event has not been held in DFW since the early 2000's. DFW also has the largest concentration of Associations. Combine that with the State opening up, post COVID, this is expected to be the largest attended convention in 20 years. That will happen as long as we aggressively advertise and provide wanted and needed entertainment. In addition to several hundred delegates from various Associations attending we expect a large contingency of firefighters coming just for the nightly events and staying overnight, and in some cases, multiple nights in local Rockwall hotels.

The Rockwall Professional Firefighters Association (RPFA) and the Garland Fire Fighters Association (GFFA) are hosting the Bi-annual Texas State Association of Fire Fighters (TSAFF) Convention. The TSAFF Convention is held every other year in different cities throughout the State of Texas. This is where many things are accomplished including: charitable decisions, budgets, officer elections, state legislative issues, and multiple groups regarding the direction and initiatives of the State Association. The RPFA and GFFA has bid and won the convention in order to show pride in our cities by bringing direct monies and tax dollars that week, while promoting all our cities have to offer to gain future travelers, business, gatherings, and conventions beyond just the State Convention. In particular, Rockwall will be the primary beneficiary as all attendees will be lodged in Rockwall Hotels and all meetings will be held at the Hilton Rockwall. In addition, all food and beverage during the day will take place in Rockwall. There are 5 nightly activities (Sunday-Thursday nights) of which 4 of the 5 are in Rockwall. We hope to not only bring money and attention to Rockwall, but strive to make an impression on several hundred firefighters whom are involved with and run businesses of their own.

We clearly meet the objectives of the HOT fund program by utilizing and promoting all areas of Rockwall. The Harbor will be the center of attention, while there are events as well taking place in Downtown and throughout the city. We are conducting a concert in Rockwall (either downtown or the Harbor, tbd) which will fall in line as Rockwall's Free Live Music Capital of North Texas North. In addition, through our program book we will promote our parks, museums, and City events including: Founder's Day, Concert on the Lake, Rib Run, The Chamber, Kiwanas and Rotary events and more.

Although, we will have representation from Associations from across the State of Texas, this is not a mandatory event. Thus, we will make a very strong effort to entice more bookings through aggressive marketing and providing top notch entertainment. This is the primary reason for the need of HOT funds. This event has not been held in DFW since the early 2000's. DFW also has the largest concentration of Associations. Combine that with the State opening up, post COVID, this is expected to be the largest attended convention in 20 years. That will happen as long as we aggressively advertise and provide wanted and needed entertainment. In addition to several hundred delegates from various Associations attending we expect a large contingency of firefighters coming just for the nightly events and staying overnight, and in some cases, multiple nights in local Rockwall hotels.

More than a third of our current delegates registered have booked for a couple of days before and/or after, treating the business trip as vacation as well. So even though the Convention only requires a 5 night stay, many are staying 7-9 nights. The Hilton is close to capacity, and we will have overflow bookings to Springhill Suites, Hyatt, and Hilton Tru.

See applicable numbers below and thank you for your commitment to our beloved City and considering our request for funding.

Sincerely,
Michael Caffey, President
Rockwall Professional Firefighters Association

EXHIBIT A

Hotel Occupancy Tax Funding Request Event/Program Budget - Program Year 2021

Financial information (round to the nearest dollar). Include a completed copy of this budget with funding request.

Organization Name:	Ruchwell Ynotherward	First Assertion
Event/Program Name:		Fire FLUTIUS
Requested Funding:	\$ 76,610	

Expenses (for this project only)	Total Expenses	HOT Funds Request	
1. Personnel			
Administrative			
Artistic			
Technical		(
Other personnel			The second secon
2. Fees for outside professional service			
Administrative			L. Hall Verbier
Artistic	13,500	13,5W	2、12.15.20.16.15.20.15.50.15.50.15.20.15.20.15.20.15.20.15.20.15.20.15.20.15.20.15.20.15.20.15.20.15.20.15.20.
Technical	1000	1600	19 7 1 1 1 1 1 1 1 1 1 1 1 1 1 1 1 1 1 1
3. Space Rental	15W	1500	
4. Equipment Rental	17,717	12,217	
5. Travel/Transportation	0,299	10-299	
6. Promotion/Printing	18,544	14.544	1. 1. 10 10 10 10 10 10 10 10 10 10 10 10 10
7. Costumes/Royalties	1	10)	
8. Other (supplies, postage etc.)	14,050	14.050	
9. Sub-Totals		9	
10. Total Expenses	16,00	1660	

	Total Revenues			-
Revenues (for this project only)				
1. Total Amount of HOT fund request	76,00			
2. Admissions (ticket and concessions)	24,00			
3. Donations Turing Walny Turin	J			
4. Organizational funds budgeted funds		表并引擎的数		
5 Grants (State)				
6. Other (list):	200			
7. Other (list):				
8. Other (list):			Part All	
9. Other (list):				
10. Total income and contributions				
11. Total In-Kind				
12. Total Revenues	10,00			
Financial Information (for this project	t only)			
Fiscal Year (Oct 1st - Sept 30th)	2018 actual	2019 actual	2020 actual	2021 Projected
Total Revenues				110,00
Total Expenses				76.60
Total Hotel funds awarded				

Event history data:

- 5 nights and 5 days with about 1/3 of attendees staying an extra 1-3 days
- Approximately 300 attendees for the week and 200 more that come in for 1-3 days for nightly events.

Financial data:

- All monies collected and expensed will be kept separate from any and all other operational funds used for the RPFA or the GFFA
- The rooms rented for the week will be about 1500 / 5 nights with some staying longer.

Funding Requested:

- Advertising, consulting, website management: \$5000
- Advertising /program book promoting the city & banners for events: \$5500
- Entertainment: Monday and Thursday nights: \$13,500
- Food & beverage for events: Clay shoot, Sunday, Rockwall Gun Club. Concert, Monday, Downtown Rockwall. President's dinner, Thursday at the Hilton: \$14,050
- Facility Fee: Rockwall Gun Club: \$1500
- Promotional items: shirts & other promotions: \$8200
- Transportation for the week: \$9074
- AV Equipment: \$17,717 (see itemized attachment)
- Initial bid cost including flight, hotel, and promotional items: \$2069
- Total funding requested: \$76,610





Event:

TSAFF - Hilton Dallas/Rockwall

Lakefront

Hilton Dallas/Rockwall Lakefront Customer:

2055 Summer Lee Dr

Rockwall, TX 75032

Contact: Phone:

(214) 771-3700

Ship To: Hilton Dallas/Rockwall Lakefront

Rockwall, TX75032

2055 Summer Lee Dr

Job#: Version: Terms:

218677

Master Bill

NET30

Sales Rep: Nathan Lanciaux

Event Start: 7/11/2021

Event End: 7/15/2021

Pick Up:

Delivery:

Sales Rep nlanciaux@onservices.com

Email:

Video

Quantity	Description	Duration	Price	Subtotal
3	Panasonic 4k camcorder	3 Days	\$700.00	\$6,300.00
1	Roland V-60HD Multi-Format HD Video Switcher	3 Days	\$550.00	\$1,650.00
2	Panasonic PT-RZ870BU 8500K DLP Laser Projector	3 Days	\$500.00	\$3,000.00
2	Premier LCD Projector Pkg. (8K /12' scr)	3 Days	\$960.00	\$5,760.00
Total Video				

Δ	11		11	0
$\boldsymbol{\Gamma}$	u	·U	ш	U

Quantity	Description	Duration	Price	Subtotal
1	Audio System Package	3 Days	\$310.00	\$930.00
Total Au	ıdio			

Lighting

Quantity	Description	Duration	Price	Subtotal
2	Tower 12"x12"x10' Silver Truss	3 Days	\$20.00	\$120.00
2	Truss Base 36" (12"x 12" Truss)	3 Days	\$10.00	\$60.00
4	ETC Source Four Par LED 3K Tungsten Body	3 Days	\$45.00	\$540.00
1	Jands Stage CL Small LED Lighting Console	3 Days	\$125.00	\$375.00

LABOR

Total Lighting

Date	Start	End	QTY	Personnel/Task	Duration	Unit Price	Subtotal
Jul 10 2	21						
	10:00 AM	6:00 PM	[3	Stagehand/Set Up	8 Hour(s)	\$65.00	\$1,560.00

\$1,095.00

LABOR

Date	Start	End	QTY	Personnel/Task	Duration	Unit Price	Subtotal
Jul 11 2	21						
	8:00 AM	4:00 PM	1 1	Video Engineer/Operate	8 Hour(s)	\$80.00	\$640.00
Jul 12 2	21						
	8:00 AM	4:00 PM	1 1	Video Engineer/Operate	8 Hour(s)	\$80.00	\$640.00
Jul 13 2	21						
	8:00 AM	4:00 PM	1 1	Video Engineer/Operate	8 Hour(s)	\$80.00	\$640.00
Jul 14 2	:1						
	8:00 AM	4:00 PM	I 1	Video Engineer/Operate	8 Hour(s)	\$80.00	\$640.00
Jul 15 2	1						
	8:00 AM	4:00 PM	I 1	Video Engineer/Operate	8 Hour(s)	\$80.00	\$640.00
	5:00 PM	9:00 PM	I 3	Stagehand/Strike	4 Hour(s)	\$65.00	\$780.00
Total	LABOR						\$5,540.00
No	tec:				D _*	oduct Total	¢19 725 00

Notes:	Product Total:	\$18,735.00
All charges posted to the client's hotel master account. Please note all charges are	Discount:	(\$6,557.25)
subject to a 24% taxable service charge and 8.25% sales tax.	Labor:	\$5,540.00

Job Total: \$17,717.75

Received by

Equipment is delivered in acceptable and working condition. ON Site must be notified of any technical issues as soon as possible for corrective measures. No credits will be issued for problems reported after the service period.



SERVICE TERMS AND AGREEMENT

ON Site is a division of ON Services, a GES Company, herein referred to as ON, ON Services or ON Services, a GES Company. The term Customer shall refer to the undersigned customer or renter. The term Event shall refer to the project for which this contract and proposal have been provided.

Acceptance - All proposals are valid for a period of 30 days. In the event that the proposal is not accepted, signed and returned to ON Services within this period of validity, it may result in pricing adjustments due to changes in equipment and labor availability. Neither equipment nor labor will be reserved prior to acceptance and return of this signed service agreement.

Payment Terms - For facilities offering master billing, all audio visual, labor, and related charges will be posted to Customer's facility master account. Should direct billing be required, payment is Net 10 days with approved credit. All new customers and customers without credit terms must supply payment in advance of delivery. All Event orders of \$2,500 or less must be paid in advance by credit card or certified check. Net terms may be extended to established accounts. A minimum deposit of 50% of the Event total is due upon proposal acceptance, with the balance due 7 days prior to the start of the Event, unless terms approved by ON for the Event state otherwise. Invoices not paid to terms are subject to a 1.5% per month interest charge, and customers may lose any offered discount. Customer is responsible for any and all sales tax. Tax exempt groups must provide proof of exemption status.

Equipment - ON Services maintains and services its equipment in accordance with the manufacturer's specifications. Any equipment problems must be reported immediately to the facility or ON Site representative for corrective measures. ON will not be responsible for problems reported after the rental period. ON Site guarantees that all equipment is in good working condition upon delivery.

-tabor - This proposal was developed based upon information provided by the undersigned Customer. This proposal is only an estimate. All labor estimates are based on a 10 hour work day - non-union at a regular rate, with premium rates for hours exceeding the 10 hour day. All union policies and rates will be applicable in union facilities. You will be charged for actual hours worked exceeding standard minimums.

Service Charge - This facility may apply a service charge to all audio visual rental orders. It is required to cover ongoing overhead costs of maintaining superior onsite support, including technical assistance, immediate equipment needs, and related expenses such as insurance, licenses, permits, environmental disposal fees, etc.

On Site Additions/Changes - Should additional equipment be required on show site which was not originally specified, all costs relative to these additions or changes shall be borne by Customer.

Electrical - Customer will be responsible for any electrical charges incurred. THESE CHARGES WILL BE BILLED SEPARATELY BY THE FACILITY OR ITS DESIGNATED AGENTS.

Cancellation - Cancellations must be submitted in writing during normal business hours. Any orders cancelled with less than 48 hours notice, during business hours, prior to event load-in may be subject to a fee of 50% of the single day discounted equipment rate. Any orders cancelled on-site at delivery may be subject to a fee of 100% of the single day discounted equipment rate. Labor cancellation fees may also be applied for any order cancelled with less than 48 hours notice. Cancellation fees may also include any additional costs incurred by ON Services in preparation to service the job.

Liability for Loss or Damage - Any loss or damage of rented equipment will be paid for by the Customer. The Customer further agrees to pay for any charges incurred in recovering equipment not properly returned. If not returned by due date and time, additional charges will be made. Spares and blown lamps will be invoiced if not returned. A certificate of insurance must be provided to ON Services when renting equipment for orders not utilizing ON Services' personnel for the duration of the order. Such insurance must be adequate to cover replacement and/or repair of any and all items rented. In the event of any loss or damage, the value of rented equipment shall be the current manufacturer's list price at the time of loss, plus shipping and taxes when applicable. Additional rental fees may also be incurred by the Customer to cover downtime while equipment is in repair or being replaced.

Limitation of Liability - The liability of ON Services, its divisions or related companies shall not exceed the fees paid to ON Services by Customer in connection to the Event.

Additional Terms - All equipment provided by ON Services, unless otherwise specified as a purchase item, is provided on a rental basis only, and remains the property of ON Services. You, the Customer, shall not remove equipment from the state or country unless written permission is obtained from ON Services. You, the Customer, agree not to re-rent equipment or loan described equipment herein to any person, firms, or corporations unless pre-approved by ON Services. Customer is responsible for any and all copyright licensing fees associated with playing any media during or after the event. This contract shall be governed and interpreted in accordance with the laws of the state of Georgia. The provisions of this contract may only be modified by written agreement signed between the parties.

Prepared by: Nathan Lanciaux	Date Prepared:	03/12/2021
Prepared for:	Project:	TSAFF - Hilton Dallas/Rockwall Lakefront
Job Number: 218677	Job Total:	\$17,717.75

The undersigned has read and understands and agrees to be bound by the items and conditions of these terms.

Customer_Signature Printed Name/Title Date Approved

October 6, 2015

To Whom It May Concern:

This is certification that Local 5057, Rockwall Professional Fire Fighters association, is an affiliated local in good standing of the International Association of Fire Fighters since September 2015. As a result, they are IRS tax exempt under the IAFF group exemption number (GEN) 0160.

Sincerely,

Thomas H. Miller

General Secretary-Treasurer

Thomas H. Miller

THM/jg

Home > Tax Exempt Organization Search > International Association Of Fire

< Back to Search Results

International Association Of Fire

EIN: 82-0663698 | Rockwall, TX, United States

> Other Names

Form 990-N (e-Postcard) o

Organizations who have filed a 990-N (e-Postcard) annual electronic notice. Most small organizations that receive less than \$50,000 fall into this category.

> Tax Year 2019 Form 990-N (e-Postcard)

Tax Period: 2019 (01/01/2019 - 12/31/2019)

EIN: 82-0663698

Legal Name (Doing Business as): International Association Of Fire Mailing Address: P O Box 411 Rockwall, TX 75087 United States

Principal Officer's Name and Address:Jay McKee

P O Box Rockwall, TX 75087 United States

Gross receipts not greater than: \$50,000

Organization has terminated:

Website URL:

> Tax Year 2018 Form 990-N (e-Postcard)

Tax Period: 2018 (01/01/2018 - 12/31/2018)

EIN: 82-0663698

Legal Name (Doing Business as): Rockwall Professional Firefighters Mailing Address: P O Box 411 Rockwall, TX 75087 United States

Principal Officer's Name and Address:Jay McKee

P O Box 411 Rockwall, TX 75087 United States

Gross receipts not greater than: \$50,000

Organization has terminated: No

Website URL:

> Tax Year 2017 Form 990-N (e-Postcard)

Tax Period: 2017 (03/08/2017 - 12/31/2017)

Mailing Address: P O Box 411 Rockwall, TX 75087 EIN:
82-0663698

Principal Officer's Name and Address:
JAY MCKEE

Legal Name (Doing Business as):
Rockwall Professional Firefighters

P O Box 1812
Rockwall, TX 75087
United States

Gross receipts not greater than:
\$50,000

Organization has terminated:
No

Website URL:

Ewing, Lea Ann

From:

Donald Gage <donaldrgage@gmail.com>

Sent:

Tuesday, May 11, 2021 3:53 PM

To:

Ewing, Lea Ann

Cc:

mcaffey@rockwallfirefighters.org

Subject:

International Association of Fire Fighters

Attachments:

Tax Status.pdf

International Association of Fire Fighters
DBA Rockwall Professional Firefighters #5057

TIN 82-0663698

I have enclosed a 2015 letter from the International Association of Fire Fighters identifying the Local 5057 in Rockwall TX and a current screenshot from the IRS website showing the Filings for the last 3 years and that the organization has not terminated.

There are no accounts with the State of Texas with this entity.

Don Gage

--

Donald Gage EA 107 S San Jacinto St Rockwall, TX 75087

Office: 972.771.8269 Fax: 1.866.712.5134

This email was scanned by Bitdefender

CAUTION: This email originated from outside of the organization. Do not click links or open attachments unless you recognize the sender and know the content is safe.

1



Event: Texas State Association of Firefighters 2021 Convention

Dates: July 11-16, 2021

Website Address:

Tsaff2021convention.org

www.rockwallfirefighters.org

https://www.tsaff.org/events/tsaff-convention https://www.facebook.com/tsaff2021convention

PO Box 411, Rockwall, TX 75087 214-802-2361

Primary Contact:

Michael Caffey
President
RPFA
311 South Fannin, Rockwall, TX 75087
214-802-2361
mcaffey@rockwallfirefighters.org

Secondary Contact:

Jay McKee
Treasurer
RPFA
113 Midnight Drive, Royse City TX 75189
214-726-5226
imckee@rockwallfirefighters.org



SCIATION

EXASSANTE A

A FIRHTERS

LOCAL 5057

Exhibit D

Michael Caffey
President
Rockwall Professional Firefighters Association
311 S. Fannin, Rockwall TX 75087
214-802-2361
mcaffey@rockwallfirefighters.org

Brad Vallance
Vice President
Rockwall Professional Firefighters Association
501 Wild Geese Court, Rockwall TX 75032
214-802-2361
mbv23@aol.com

Jay Mckee Treasurer Rockwall Professional Firefighters Association 113 Midnight Pass Drive, Royse City TX 75189 214-726-5226 jmckee@rockwallfirefighters.org

(Rev. October 2018) Department of the Treasury

Request for Taxpayer Identification Number and Certification

Give Form to the requester. Do not send to the IRS.

internal	Revenue Service Go to www.irs.gov/FormW9 for ins		st information.			
	1 Name (as shown on your income tax return). Name is required on this line; of	to not leave this line blank.				
2 Business name/disregarded entity name, if different from above						
	Kochwell Yorkering Tirefultus As	outd'y				
ge 3.	3 Check appropriate box for federal tax classification of the person whose nat following seven boxes.	me is entered on line 1. Che	eck only one of the		ons (codes ap	
pa	-	_	_		ities, not indivi s on page 3):	duals; see
5	☐ Individual/sole proprietor or ☐ C Corporation ☐ S Corporation single-member LLC	n Partnership	☐ Trust/estate			
io io				Exempt pag	ee code (if any	/)
uce t	Limited liability company. Enter the tax classification (C=C corporation, S	=S corporation, P=Partners	ship) ▶			
E tr	S Check appropriate box for federal tax classification of the person whose name is entered on line 1. Check only one of the following seven boxes. Individual/sole proprietor or single-member LLC					eporting
i P	another LLC that is not disregarded from the owner for U.S. federal tax p is disregarded from the owner should check the appropriate box for the t	urposes. Otherwise a sing	le-member LLC that	code (if an	y)	
ecif	☐ Other (see instructions) ▶	ax oldonidation of its office		(Applies to acco	ounts maintained out	side the U.S.)
S	5 Address (number, street, and apt. or suite no.) See instructions.		Requester's name a			
»	10 Bux 411					
	6 City, state, and ZIP code					
-	7 List account number(s) here (optional)					
	List account number(s) here (optional)					
Pari	Taxpayer Identification Number (TIN)					
Entery	our TIN in the appropriate box. The TIN provided must match the name	ne given on line 1 to avo	aid Social sec	urity numbe	er	
backur	withholding. For individuals, this is generally your social security num	nber (SSN) However to	ora	1	7 []	\top
entities	nt alien, sole proprietor, or disregarded entity, see the instructions for s, it is your employer identification number (EIN). If you do not have a r	Part I, later. For other Sumber, see <i>How to get</i>		-	-	
IIIN, lat	er.	_	or			
Note: I	f the account is in more than one name, see the instructions for line 1. or To Give the Requester for guidelines on whose number to enter.	. Also see What Name a	nd Employer i	dentificatio	n number	
110/1120	To dive the riequester for guidelines of whose number to enter.		82-	00	6366	A O
Part	II Certification		0	IO 0	0 7 6 ,	118
	penalties of perjury, I certify that:					
1. The	number shown on this form is my correct taxpayer identification number	per (or I am waiting for a	number to be issu	ed to me):	and	
2. I am	not subject to backup withholding because; (a) I am exempt from bac	ckup withholding, or (h)	have not been no	tified by th	e Internal Re	evenue
no lo	ice (IRS) that I am subject to backup withholding as a result of a failur inger subject to backup withholding; and	e to report all interest or	r dividends, or (c) t	he IRS has	notified me	that I am
	a U.S. citizen or other U.S. person (defined below); and					
4. The	FATCA code(s) entered on this form (if any) indicating that I am exemp	ot from FATCA reporting	is correct.			
Certific	ation instructions. You must cross out item 2 above if you have been no	otified by the IRS that you	are currently subje	ct to backı	ıp withholdin	g because
you nav	e failed to report all interest and dividends on your tax return. For real est ion or abandonment of secured property, cancellation of debt, contribution of the contribution of secured property.	ate transactions, item 2 d	does not apply. For	mortgage i	nterest naid	
other th	an interest and dividends, you are not required to sign the certification, b	ut you must provide your	correct TIN. See th	ie instructio	ons for Part II,	later.
Sign	Signature of COM:		G1	2 1		
Here	U.S. person ▶	Di	ate ► 3			
General Instructions • Form 1099-DIV (dividends, including those from stocks or mutual funds)				itual		
noted.	Section references are to the Internal Revenue Code unless otherwise			gross		
related	Future developments. For the latest information about developments related to Form W-9 and its instructions, such as legislation enacted					
after they were published, go to www.irs.gov/FormW9. • Form 1099-S (proceeds from real estate transactions)						
Purp	Purpose of Form • Form 1099-K (merchant card and third party network transactions)			tions)		
An indiv	idual or entity (Form W-9 requester) who is required to file an	• Form 1098 (home m				
information return with the IRS must obtain your correct taxpayer identification number (TIN) which may be your social security number • Form 1099-C (canceled debt)						
(SSN), it	(SSN), individual taxpayer identification number (ITIN), adoption		۸			
(EIN), to report on an information return the amount paid to you, or other amount reportable on an information return. Examples of information Use Form W-9 only if you are a U.S. person (including a resident alien), to provide your correct TIN.			GILL			

Form W-9 (Rev. 10-2018)

If you do not return Form W-9 to the requester with a TIN, you might be subject to backup withholding. See What is backup withholding,

later.

returns include, but are not limited to, the following.

• Form 1099-INT (interest earned or paid)

CERTIFICATE OF INTERESTED PARTIES

FORM 1295

			1 of 1
Complete Nos. 1 - 4 and 6 if there are interested parties.		OFFICE US	
Complete Nos. 1, 2, 3, 5, and 6 if there are no interested parties.	CERTIFICATION OF FILING		
Name of business entity filing form, and the city, state and coun of business.	Certificate Number: 2021-750900		
Rockwall Professional Firefighters			
Rockwall, TX United States 2 Name of governmental entity or state agency that is a party to the	an contract for which the form is	Date Filed: 05/11/2021	
being filed.	ie contract for which the form is		
City of Rockwall	Date Acknowledged:		
3 Provide the identification number used by the governmental ent description of the services, goods, or other property to be provi-	ity or state agency to track or identify ded under the contract.	the contract, and pro	vide a
HOT Fund Request The request is for money to bring in revenue to the city by ho	sting a state wide fire fighter conven	tion. These funds w	rill assist in
supporting the event and bringing in tax dollars to Rockwall.		Nature o	f interest
Name of Interested Party	City, State, Country (place of busine		pplicable)
		Controlling	Intermediary
Vallance, Brad	Rockwall, TX United States	X	
Mullins, Billy	Denison, TX United States	х	
McKee, Jay	Royse City, TX United States	х	
Caffey, Michael	Rockwall, TX United States	X	
5 Check only if there is NO Interested Party.			
S UNSWORN DECLARATION		- 10.0	
My name is trick and lately	, and my date of b	irth is	\
My address is 3 Just Fannin	. Ruchush . TX	(15017	$ \Delta CU$
(street)	(city) (stat	le) (zip code)	(country)
I declare under penalty of perjury that the foregoing is true and correct			
Executed inCounty	, State of <u>(XAS</u> , on the <u> </u>	day of MAy (month)	20 <u></u> . (year)
ii a	min ho		
	Signature of authorized agent of contra	acting business entity	129

Signature of authorized agent of contracting business entity (Declaranl)



MEMORANDUM

TO: Mary Smith, Interim City Manager

CC: Honorable Mayor and City Council

FROM: Ryan Miller, Director of Planning and Zoning

DATE: May 17, 2021

SUBJECT: Z2021-008; SPECIFIC USE PERMIT (SUP) FOR A RESIDENTIAL INFILL

FOR 550 E. QUAIL RUN ROAD

Attachments

Case Memo

Development Application

Location Map

HOA Notification Map

Neighborhood Notification Email

Property Owner Notification Map

Property Owner Notification List

Public Notice

Residential Plot Plan

Building Elevations (Single-Family Home)

Building Elevations (Accessory Building)

Building Elevations (Secondary Living Unit)

Building Rendering

Housing Analysis

Draft Ordinance

Summary/Background Information

Hold a public hearing to discuss and consider a request by Lance Tyler on behalf of the owner Mike Worster for the approval of an ordinance for a *Specific Use Permit (SUP)* allowing *Residential Infill Adjacent to an Established Subdivision*, an *Accessory Building*, and a *Guest Quarters/Secondary Living Unit* for the purpose of constructing a single-family home, accessory building, detached garage, and guest quarters/secondary living unit on a 8.011-acre tract of land identified as Tract 19-2 of the S. S. McCurry Survey, Abstract No. 146, City of Rockwall, Rockwall County, Texas, zoned Planned Development District 5 (PD-5) for Single-Family 8.4 (SF-8.4) District land uses, addressed as 550 E. Quail Run Road, and take any action necessary (1st Reading).

Action Needed

The City Council is being asked to approve, approve with condition, or deny the proposed Specific Use Permit (SUP).



385 S. GOLIAD STREET • ROCKWALL, TX 75087 PHONE: (972) 771-7745 • EMAIL: PLANNING@ROCKWALL.COM

TO: Mayor and City Council

DATE: May 17, 2021
APPLICANT: Lance Tyler

CASE NUMBER: Z2021-008; Specific Use Permit (SUP) for a Residential Infill for 550 E. Quail Run Road

SUMMARY

Hold a public hearing to discuss and consider a request by Lance Tyler on behalf of the owner Mike Worster for the approval of a <u>Specific Use Permit (SUP)</u> for Residential Infill Adjacent to an Established Subdivision, an Accessory Building, and a Guest Quarters/Secondary Living Unit for the purpose of constructing a single-family home, accessory building, detached garage, and guest quarters/secondary living unit on a 8.011-acre tract of land identified as Tract 19-2 of the S. S. McCurry Survey, Abstract No. 146, City of Rockwall, Rockwall County, Texas, zoned Planned Development District 5 (PD-5) for Single-Family 8.4 (SF-8.4) District land uses, addressed as 550 E. Quail Run Road, and take any action necessary.

BACKGROUND

The subject property was annexed by the City Council on July 2,1973 by *Ordinance No.* 73-23 [Case No. 1973-001]; However, according to the January 3,1972 zoning map the subject property had already been annexed and was zoned Single Family 1 (SF-1) District. On September 4, 1973, the subject property was rezoned from a Single-Family 1 (SF-1) District to Planned Development District 5 (PD-5) for Single-Family 7 (SF-7) District land uses [*Ordinance No.* 73-31]. According to the Rockwall Central Appraisal District (RCAD) a 5,206 SF single-family home was constructed on the property in 1978. On May 18, 1987, Planned Development District 5 (PD-5) was amended by *Ordinance No.* 87-23; however, the subject property remained designated for Single-Family 1 (SF-1) District land uses. On March 4, 2020, a demolition building permit [*BLD2020-0492*] was issued to allow the demolition of the existing single-family home. The subject property is currently vacant.

PURPOSE

The applicant is requesting the approval of a Specific Use Permit (SUP) for the purpose of constructing a single-family home on the subject property in accordance with Subsection 02.03(B)(11), Residential Infill Adjacent to an Established Subdivision, of Article 04, Permissible Uses, of the Unified Development Code (UDC). In addition, the applicant is also requesting a Specific Use Permit (SUP) for a guest quarters/secondary living unit that exceeds 30% of the primary structure, and for an accessory building that exceeds the maximum permissible size.

ADJACENT LAND USES AND ACCESS

The subject property is located at 550 E. Quail Run Road. The land uses adjacent to the subject property are as follows:

North:

Directly north of the subject property is E. Quail Run Road, which is designated as a M4D (*i.e. major collector, four [4] lane, divided roadway*) on the Master Thoroughfare Plan contained within the OURHometown Vision 2040 Comprehensive Plan. Beyond this is a 67.50-acre tract of vacant land (*i.e. Tract 2-05 of the P. B. Harrison Survey, Abstract No. 97*), which is zoned Agricultural (AG) District. Beyond this is N. John King Boulevard, which is designated as a P6D (*i.e. principal arterial, six [6] lane, divided roadway*) on the Master Thoroughfare Plan contained within the OURHometown Vision 2040 Comprehensive Plan.

South:

Directly south of the subject property is a 106.866-acre tract of land (i.e. Tract 14-1 of the S. S. McCurry Survey, Abstract No. 146), which is currently being utilized for open space/public park land (i.e. Phelps Lake Park). Beyond this Phelps Lake Drive, which is designated as a R2 (i.e. residential, two [2] lane, undivided roadway) on

the Master Thoroughfare Plan contained within the OURHometown Vision 2040 Comprehensive Plan. South of this roadway are Phase 8A & 8B of the Caruth Lakes Subdivision. These phases of the subdivision consist of 132 residential lots on 47.764-acres of land, zoned Planned Development District 5 (PD-5) for Single Family 8.4 (SF-8.4) District land uses.

East:

Directly east of the subject property is one (1) vacant tract of land (*i.e. Tract 19-3 of the S. S. McCurry Survey, Abstract No. 146*) followed by a five (5) acre parcel of land (*i.e. Lot 1, Block A, Promise Land Addition*) with a 3,257 SF single-family home constructed on it. These properties are zoned Planned Development District 5 (PD-5) for Single Family 8.4 (SF-8.4) District land uses and Single-Family 10 (SF-10) District. Beyond this is N. John King Boulevard, which is designated as a P6D (*i.e. principal arterial, six [6] lane, divided roadway*) on the Master Thoroughfare Plan contained within the OURHometown Vision 2040 Comprehensive Plan.

West:

Directly west of the subject property is a vacant 38.64-acre tract of land (*i.e. Tract 22 of the S. S. McCurry Survey, Abstract No. 146*) zoned for Agricultural (AG) District. Beyond this is the Quail Run Valley No. 2 Addition, which consists of 129 residential lots on 40.01-acres. This subdivision is zoned Planned Development District 5 (PD-5) for Single Family 8.4 (SF-8.8) District land uses.

CHARACTERISTICS OF THE REQUEST AND CONFORMANCE TO THE CITY'S CODES

Article 13, *Definitions*, of the Unified Development Code (UDC) defines *Residential Infill in or Adjacent to an Established Subdivision* as "(t)he new development of a single-family home or duplex on an existing vacant or undeveloped parcel of land or the redevelopment of a developed parcel of land for a new single-family home or duplex within an established subdivision that is mostly or entirely built-out." An *established subdivision* is further defined in Subsection 02.03(B)(11) of Article 04, Permissible Uses, of the UDC as "...a subdivision that consists of five (5) or more lots, that is 90% developed, and that has been in existence for more than ten (10) years." In this case, the Caruth Lakes Subdivision has been in existence for more than ten (10) years, consists of more than five (5) lots, and is more than 90% developed. The *Permissible Use Charts* contained in Article 04, *Permissible Uses*, of the UDC, requires a Specific Use Permit (SUP) for *Residential Infill in or Adjacent to an Established Subdivision* in all single-family zoning districts, the Two-Family (2F) District, the Downtown (DT) District, and the Residential-Office (RO) District. This property being in a Single-Family 7 (SF-7) District requires a Specific Use Permit (SUP).

According to Subsection 02.03(B)(11) of Article 04, *Permissible Uses*, of the UDC states that, "...the Planning and Zoning Commission and City Council shall consider the proposed size, location, and architecture of the home compared to the existing housing ... [and] (a)ll housing proposed under this section [i.e. Residential Infill in or Adjacent to an Established Subdivision] shall be constructed to be architecturally and visually similar or complimentary to the existing housing ..." The following is a summary of observations concerning the housing on E. Quail Run Road compared to the house proposed by the applicant:

Housing Design and Characteristics	Existing Housing on E. Quail Run Road and the Subject Property	Proposed Housing	
Building Height	One (1) to Two (2) Stories	Two (2) Story	
Building Orientation	All of the homes are oriented toward the street they are built along.	The front elevation of the home will face southwest towards Marcie Lane.	
Year Built	1975-1988	N/A	
Building SF on Property	2,236 SF – 3,257 SF	6,665 SF	
Building Architecture	Single-Family Homes	Comparable Architecture to the Surrounding Single-Family Homes	
Building Setbacks:			
Front	Greater than 20-Feet	Greater than 20-Feet	
Side	Greater than 6-Feet	Greater than 6-Feet	
Rear	Greater than 10-Feet	Greater than 10-Feet	
Building Materials	Brick	Siding & Stone	
Paint and Color	Red & Brown	Not Specified by Applicant	
Roofs	Composite Shingles	Composite Shingle	
Driveways/Garages	J-Swing and Detached Garage	J-Swing	

In this case, the proposed single-family home meets all of the density and dimensional requirements for a property in a Single-Family 8.4 (SF-8.4) District as stipulated by Planned Development District 5 (PD-5) and the Unified Development Code (UDC); however, the site plan submitted by the applicant indicates that the proposed development will incorporate one (1) detached garage at 410 SF, and one (1) accessory building (*i.e. Cabana*) at 619 SF. According to Subsection 07.04, *Accessory Structure Development Standards*, of Article 05, *District Development Standards*, of the Unified Development Code (UDC), the Single-Family 8.4 (SF-8.4) District allows a total of two (2) accessory buildings each being 144 SF in size or one (1) accessory building at 144 SF in size and one (1) detached garage at 625 SF in size. This means that the proposed accessory building exceeds the maximum allowable size by 475 SF. In addition, the code states that "(d)etached garages accessible from the front shall be a minimum of 20-feet behind the front façade of the primary structure." Based on the plans submitted by the applicant, the proposed detached garage will be setback even with the front façade of the primary structure. Subsection 07.04 goes on to state that, "(a)ccessory buildings and structures shall be architecturally compatible with the primary structure, and be situated behind the front façade of the primary structure ... [and] (a)ccessory buildings and structures not meeting the size requirements stipulated by this section shall require a Specific Use Permit (SUP)." Since the applicant is already requesting a Specific Use Permit (SUP) for *Residential Infill Adjacent to an Established Subdivision*, the size of the accessory structure (*i.e. cabana*) and the setback of the garage have been included in this Specific Use Permit (SUP) request.

In addition, according to Subsection 02.03, Conditional Land Use Standards, of Article 04, Permissible Uses, of the Unified Development Code (UDC), a guest quarters/secondary living unit shall meet the following requirements: "(a) Guest Quarters or Secondary Living Units may be allowed on a property in a residential zoning district provided that it is ancillary to a single-family home ... (b) (t)he area of such quarters shall not exceed 30% of the area of the main structure ... (c) (n)o such use may be sold or conveyed separately without meeting the requirements of the zoning district and the subdivision ordinance ... [and] (d) Guest Quarters or Secondary Living Units not meeting the requirements stated above shall require a Specific Use Permit (SUP)." In this case, the applicant is proposing a 3,150 SF guest quarters/secondary living unit. Based on the square footage of the primary structure (i.e. 4,999 SF) the applicant would be permitted to have up to a 1,499.70 SF guest quarters/secondary living unit. The applicant's proposed guest quarters/secondary living unit would exceed this by 1,650.30 SF. As stated above, the code limits properties to two (2) accessory structures, and in this case the applicant is proposing a total of three (3) accessory structures (i.e. detached garage, cabana, and guest quarters/secondary living unit). As with the detached garage and accessory building, the guest quarters/secondary living unit has been added to the Specific Use Permit (SUP) request.

For the purpose of comparing the proposed home to the existing single-family housing located adjacent to or in the vicinity of the subject property, staff has provided photos of the properties along E. Quail Run Road and the proposed building elevations for all of the proposed structures in the attached packet. To summarize the applicant's request, the proposed Specific Use Permit (SUP) is requesting the following: [1] a Specific Use Permit (SUP) for Residential Infill Adjacent to an Established Subdivision, [2] a Specific Use Permit (SUP) for an accessory building that exceeds the maximum allowable size, [3] a Specific Use Permit (SUP) for a guest quarters/secondary living unit that exceeds 30% of the primary structures square footage, and [4] a waiver to the setback of the proposed detached garage. As with any Specific Use Permit (SUP) request, the approval of this request is discretion to the Planning and Zoning Commission and City Council pending a finding that the proposed will not have a negative impact on the existing subdivision or adjacent properties.

NOTIFICATIONS

On April 26, 2021, staff mailed 22 notices to property owners and occupants within 500-feet of the subject property. Staff also notified the Quail Run Valley and the Caruth Lakes (*Caruth Ridge Estates*) Homeowners Associations (HOAs), which are the only HOA's/Neighborhood Organizations within 1,500-feet of the subject property participating in the Neighborhood Notification Program. Additionally, staff posted a sign on the subject property, and advertised the public hearings in the Rockwall Herald Banner as required by the Unified Development Code (UDC). At the time this report was drafted staff had not received any notices regarding the applicant's request.

CONDITIONS OF APPROVAL

If the City Council chooses to approve the applicant's request for a <u>Specific Use Permit (SUP)</u> for Residential Infill in an <u>Established Subdivision</u>, an accessory building that exceeds the maximum size, and a guest quarters/secondary living unit that exceeds 30% of the primary structure then staff would propose the following conditions of approval:

- (1) The applicant shall be responsible for maintaining compliance with the operational conditions contained in the Specific Use Permit (SUP) ordinance and which are detailed as follows:
 - (a) Development of the *Subject Property* shall generally conform to the <u>Residential Plot Plan</u> as depicted in *Exhibit 'B'* of the draft ordinance.
 - (b) Construction of a single-family home on the *Subject Property* shall generally conform to the *Building Elevations* depicted in *Exhibit 'C'* of the draft ordinance.
 - (c) The construction of the guest quarters/secondary living unit on the *Subject Property* shall generally conform to the *Building Elevations* depicted in *Exhibit 'D'* of the draft ordinance.
 - (d) The construction of an accessory structure on the *Subject Property* shall generally conform to the *Building Elevations* depicted in *Exhibit 'E'* of the draft ordinance.
 - (e) The accessory structure shall not exceed a maximum size of 620 SF.
 - (f) The guest guarters/secondary living unit shall not exceed a maximum size of 3,150 SF.
 - (g) The subject property shall be limited to three (3) accessory structures (i.e. a detached garage, accessory building, and guest quarters/secondary living unit) as depicted in Exhibit 'B' of the draft ordinance.
 - (h) The guest quarters/secondary living unit may be conveyed as a separate housing unit if the property is subdivided -- in accordance with the Unified Development Code (UDC) and Planned Development District 5 (PD-5) -- prior to conveyance; however, should the guest quarters/secondary living unit be modified to not meet the zoning requirements for a single-family home -- prior to the subdivision of land --, the guest quarters/secondary living unit may not be conveyed separately from the primary structure.
- (2) Any construction resulting from the approval of this Specific Use Permit (SUP) shall conform to the requirements set forth by the Unified Development Code (UDC), the International Building Code (IBC), the Rockwall Municipal Code of Ordinances, city adopted engineering and fire codes and with all other applicable regulatory requirements administered and/or enforced by the state and federal government.

PLANNING AND ZONING COMMISSION

On May 11, 2021, the Planning and Zoning Commission approved a motion to recommend approval of the Specific Use Permit (SUP) by a vote of 5-0, with Commissioners Moeller and Conway absent.



DEVELOPMENT APPLICATION

City of Rockwall
Planning and Zoning Department
385 S. Goliad Street

STAFF	USE	ONLY	
-------	-----	------	--

PLANNING & ZONING CASE NO.

<u>NOTE:</u> THE APPLICATION IS NOT CONSIDERED ACCEPTED BY THE CITY UNTIL THE PLANNING DIRECTOR AND CITY ENGINEER HAVE SIGNED BELOW.

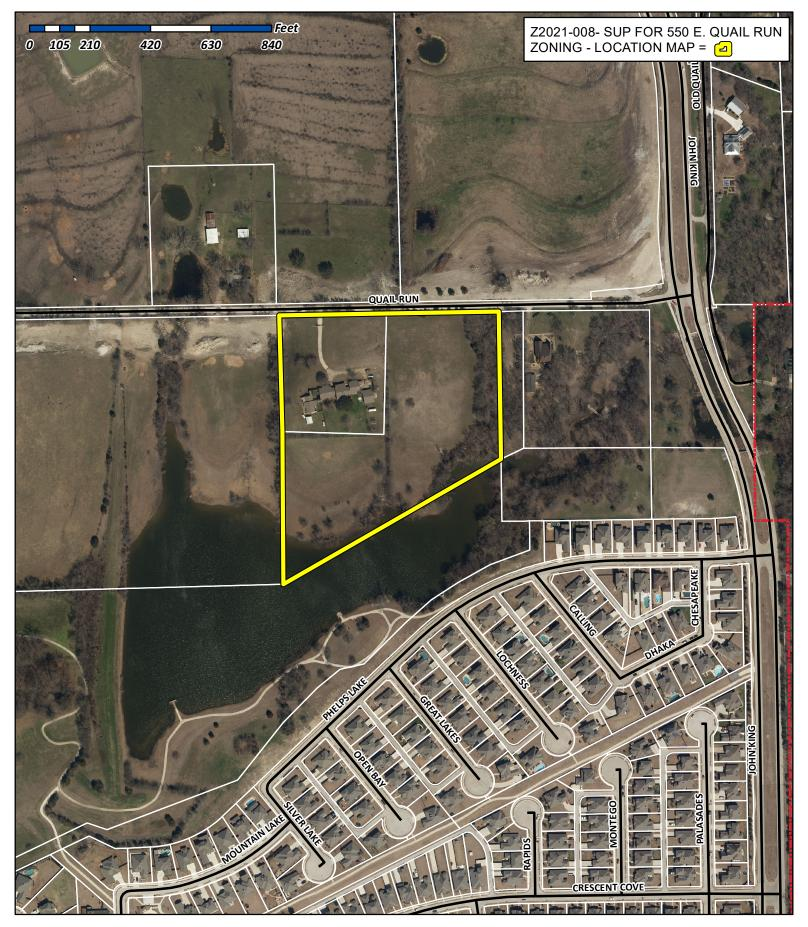
	Rockwall, Texas 75087		CITY ENGINEER:
PLEASE CHECK THE	APPROPRIATE BOX BELOW TO INDICATE THE TYPE OF	F DEVELOPMEI	NT REQUEST [SELECT ONLY ONE BOX]:
PLATTING APPLI MASTER PLAT PRELIMINARY FINAL PLAT (\$300 AMENDING OF PLAT REINSTA SITE PLAN APPLI SITE PLAN (\$2	ICATION FEES: I (\$100.00 + \$15.00 ACRE) 1 I PLAT (\$200.00 + \$15.00 ACRE) 1 I (300.00 + \$20.00 ACRE) 1 I (00 + \$20.00 ACRE) 1 R MINOR PLAT (\$150.00) ATEMENT REQUEST (\$100.00)	ZONING ZONI SPEC PD D OTHER A TREE VARI NOTES: IN DET	APPLICATION FEES: ING CHANGE (\$200.00 + \$15.00 ACRE) 1 CIFIC USE PERMIT (\$200.00 + \$15.00 ACRE) 1 EVELOPMENT PLANS (\$200.00 + \$15.00 ACRE) 1 APPLICATION FEES: E REMOVAL (\$75.00) ANCE REQUEST (\$100.00) TERMINING THE FEE, PLEASE USE THE EXACT ACREAGE WHEN ING BY THE PER ACRE AMOUNT. FOR REQUESTS ON LESS THAN ONE UND UP TO ONE (1) ACRE.
PROPERTY INFO	ORMATION [PLEASE PRINT] SS 550 East Quail	Run	
SUBDIVISIO			LOT BLOCK
GENERAL LOCATIO			
ZONING, SITE P	LAN AND PLATTING INFORMATION IPLEASE	V	
CURRENT ZONING	end CC to the Zeithau the Cherchere Artes Al GANG TRANSAR AN ANNA	CURRENT	use Residential
PROPOSED ZONING	3	PROPOSED	
ACREAG	E BION LOTS [CURRENT]		LOTS [PROPOSED]
REGARD TO ITS	D PLATS: BY CHECKING THIS BOX YOU ACKNOWLEDGE THA		PASSAGE OF <u>HB3167</u> THE CITY NO LONGER HAS FLEXIBILITY WIT TS BY THE DATE PROVIDED ON THE DEVELOPMENT CALENDAR WI
OWNER/APPLIC	ANT/AGENT INFORMATION [PLEASE PRINT/CHEC	CK THE PRIMARY	CONTACT/ORIGINAL SIGNATURES ARE REQUIRED]
	mike worster	, APPLICA	mag. April 3. April 4. April 4
CONTACT PERSON	C	CONTACT PERS	아이들 가는 어느로 뭐 하는 것이 없었다. 그들은 사람들이 되었다면 하는 사고 있다. 그리고 있는 것이다.
ADDRESS	1309 Meraine Place	ADDRE	iss 8989 Gazland Ro
CITY, STATE & ZIP	Heath TX 15632	CITY, STATE & 2	ZIP Dollas TX 15218
PHONE	214-403-7698	PHO	
E-MAII.	mwester o Elenentsgep. com	E-M/	
	Ų ,	Mike	Wurster JOWNER THE UNDERSIGNED, WHO
S 410.00 APA'! INFORMATION CONTAINED	TO COVER THE COST OF THIS APPLICATION, HAS B	BEEN PAID TO THE THAT THE CITY O LSO AUTHORIZED	OF ROCKWALL (I.E. "CITY") IS AUTHORIZED AND PERMITTED TO PROVIDE O AND PERMITTED TO REPRODUCE ANY COPYRIGHTED INFORMATION

GIVEN UNDER MY HAND AND SEAL OF OFFICE ON THIS THE

NOTARY PUBLIC IN AND FOR THE STATE OF TEXAS

Notary Public, State of Texas Comm. Expires. 06-04-2023

ANDREA SOLIS





City of Rockwall

Planning & Zoning Department 385 S. Goliad Street Rockwall, Texas 75032 (P): (972) 771-7745 (W): www.rockwall.com The City of Rockwall GIS maps are continually under development and therefore subject to change without notice. While we endeavor to provide timely and accurate information, we make no guarantees. The City of Rockwall makes no warranty, express or implied, including warranties of merchantability and fitness for a particular purpose. Use of the information is the sole responsibility of the user.

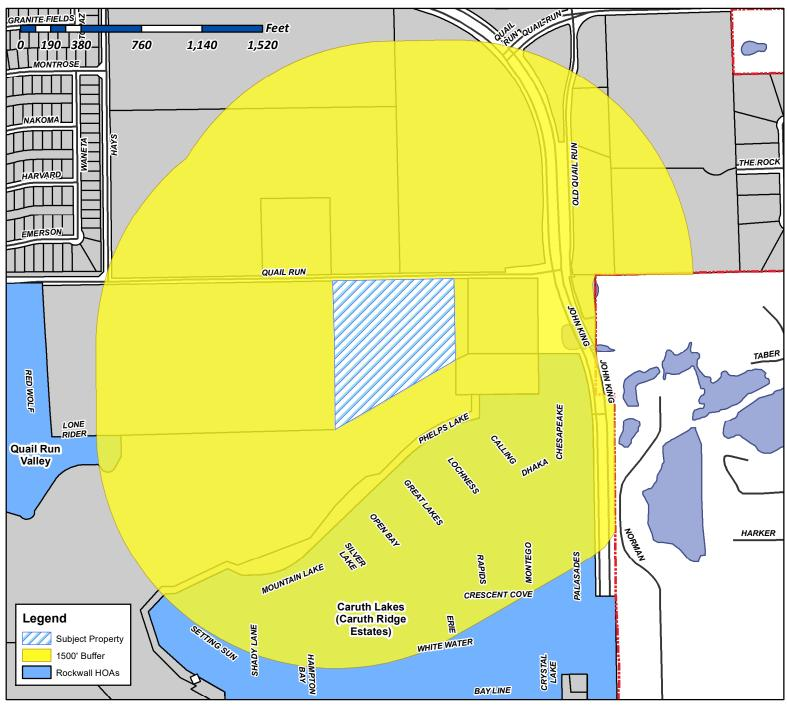




City of Rockwall

Planning & Zoning Department 385 S. Goliad Street Rockwall, Texas 75087 (P): (972) 771-7745 (W): www.rockwall.com The City of Rockwall GIS maps are continually under development and therefore subject to change without notice. While we endeavor to provide timely and accurate information, we make no guarantees. The City of Rockwall makes no warranty, express or implied, including warranties of merchantability and fitness for a particular purpose. Use of the information is the sole responsibility of the user.





Case Number: Z2021-008

Case Name: SUP for Residential Infill

Case Type: Zoning

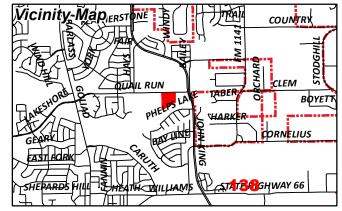
Zoning: Planned Development District 5

(PD-5)

Case Address: 550 E. Quail Run Road

Date Created: 4/19/2021

For Questions on this Case Call (972) 771-7745



Lee, Henry

From: Gamez, Angelica

Sent: Friday, April 23, 2021 3:34 PM

Cc: Miller, Ryan; Gonzales, David; Lee, Henry

Subject: Neighborhood Notification Program [Z2021-008]

Attachments: Public Notice (04.27.2021).pdf; HOA Map Z2021-008.pdf

HOA/Neighborhood Association Representative:

Per your participation in the <u>Neighborhood Notification Program</u>, you are receiving this notice to inform your organization that a zoning case has been filed with the City of Rockwall that is located within 1,500-feet of the boundaries of your neighborhood. As the contact listed for your organization, you are encouraged to share this information with the residents of your subdivision. Please find the attached map detailing the property requesting to be rezoned in relation to your subdivision boundaries. Additionally, below is the summary of the zoning case that will be published in the Rockwall Herald Banner on <u>April 23, 2021</u>. The Planning and Zoning Commission will hold a public hearing on <u>Tuesday, May 11, 2021 at 6:00 PM</u>, and the City Council will hold a public hearing on <u>Monday, May 17, 2021 at 6:00 PM</u>. Both hearings will take place at 6:00 PM at City Hall, 385 S. Goliad, Rockwall, TX 75087.

All interested parties are encouraged to submit public comments via email to Planning@rockwall.com at least 30 minutes in advance of the meeting. Please include your name, address, and the case number your comments are referring to. These comments will be read into the record during each of the public hearings. Additional information on all current development cases can be found on the City's website:

https://sites.google.com/site/rockwallplanning/development/development-cases.

Z2021-008 SUP for Residential Infill and a Guest Quarters/Secondary Living Unit

Hold a public hearing to discuss and consider a request by Lance Tyler on behalf of the owner Mike Worster for the approval of a <u>Specific Use Permit (SUP)</u> for <u>Residential Infill Adjacent to an Established Subdivision</u> and a <u>Guest Quarters/Secondary Living Unit</u> for the purpose of constructing a single-family home, accessory structure, detached garage, and guest quarters/secondary living unit on a 8.011-acre tract of land identified as Tract 19-2 of the S. S. McCurry Survey, Abstract No. 146, City of Rockwall, Rockwall County, Texas, zoned Planned Development District 5 (PD-5) for Single-Family 8.4 (SF-8.4) District land uses, addressed as 550 E. Quail Run Road, and take any action necessary.

Thank you,

Angelica Gamez

Planning & Zoning Coordinator City of Rockwall 972.771.7745 Office 972.772.6438 Direct http://www.rockwall.com/planning/

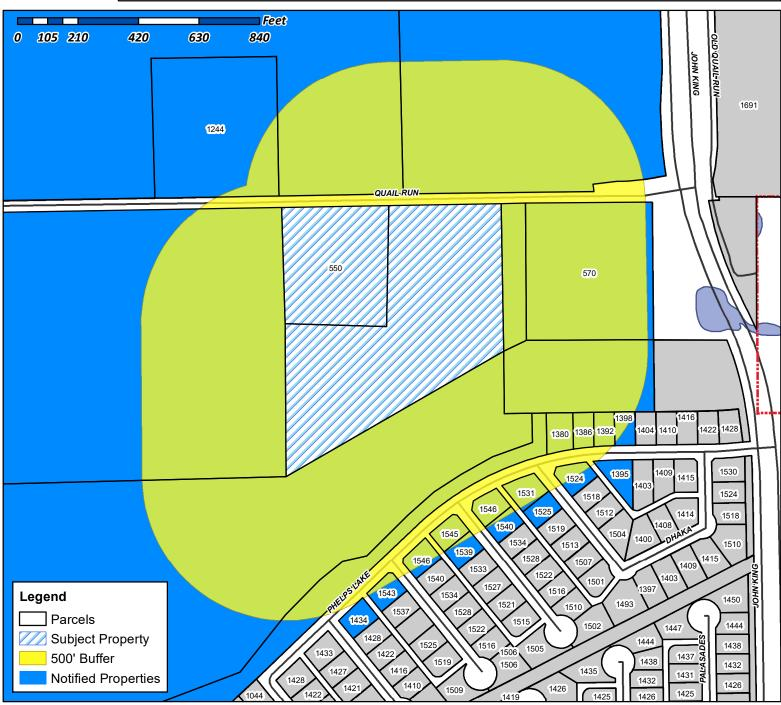
This email was scanned by	y Bitdefender
---------------------------	---------------



City of Rockwall

Planning & Zoning Department 385 S. Goliad Street Rockwall, Texas 75087 (P): (972) 771-7745 (W): www.rockwall.com The City of Rockwall GIS maps are continually under development and therefore subject to change without notice. While we endeavor to provide timely and accurate information, we make no guarantees. The City of Rockwall makes no warranty, express or implied, including warranties of merchantability and fitness for a particular purpose. Use of the information is the sole responsibility of the user.





Case Number: Z2021-008

Case Name: SUP For Residential Infill

Case Type: Zoning

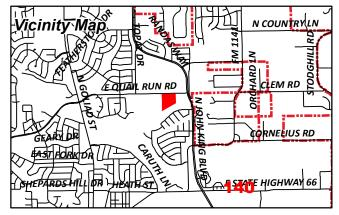
Zoning: Planned Development District 5

(PD-5)

Case Address: 550 E. Quail Run Road

Date Created: 4/19/2021

For Questions on this Case Call (972) 771-7745



1059 HAMPTON BAY DR 1244 QUAIL RUN 1309 MORAINE PL ROCKWALL, TX 75087 ROCKWALL, TX 75087 HEATH, TX 75032 SANDERS APRIL D AND DEWEY BRET ADMIRAL **KOSTERMAN CHRISTOPHER J & COLLEEN S** JENNIFER S GEGOGEINE 1386 PHELPS LAKE DRIVE 1392 PHELPS LAKE DRIVE 1380 PHELPS LAKE DRIVE ROCKWALL, TX 75087 ROCKWALL, TX 75087 ROCKWALL, TX 75087 COLE LESLIE E & REBECCA J BENNERS ROBERT JR AND TAMMI KLEIN RONALD AND KELLY 1395 PHELPS LAKE DR 1398 PHELPS LAKE DRIVE 1434 OPEN BAY CT ROCKWALL, TX 75087 ROCKWALL, TX 75087 ROCKWALL, TX 75087 TOVAR ELISA M WILLIAMS MICHAEL L AND PEGGY A PETTY LYNDEN AND VICTORIA 1524 CALLING CIRCLE 1525 CALLING CIRCLE 1531 CALLING CIR ROCKWALL, TX 75087 ROCKWALL, TX 75087 ROCKWALL, TX 75087 ARGENAL JULIO GABRIEL & AMBER ELIZABETH KELSO MICHAEL AND MAURA PROTHRO ALISE 1539 LOCHNESS COURT 1540 LOCHNESS CT 1543 GREAT LAKES COURT ROCKWALL, TX 75087 ROCKWALL, TX 75087 ROCKWALL, TX 75087 HASSELL ERIN L NOGGLE SCOTT AND CARRI SELMAN JOHN C JR AND VIRGINIA A 1545 LOCHNESSCT 1546 GREAT LAKES CT 1546 LOCHNESS CT ROCKWALL, TX 75087 ROCKWALL, TX 75087 ROCKWALL, TX 75087 WURSTER MICHAEL AND JENNIFER YINGLING JOHN R **R & R HANCE INVESTMENTS LP** 550 E QUAIL RUN RD 570 EAST QUAIL RUN RD 6946 SPERRY ST ROCKWALL, TX 75087 ROCKWALL, TX 75087 **DALLAS, TX 75214 GIDEON GROVE ADDITION 2 LTD** 8214 WESTCHESTER DR SUITE 710 DALLAS, TX 75225

R & R HANCE INVESTMENTS LP

HASSELL ERIN L

WURSTER MICHAEL AND JENNIFER

Property Owner and/or Resident of the City of Rockwall:

You are hereby notified that the City of Rockwall Planning and Zoning Commission and City Council will consider the following application:

Case No. Z2021-008: Specific Use Permit for Residential Infill and a Guest Quarters/Secondary Living Unit

Hold a public hearing to discuss and consider a request by Lance Tyler on behalf of the owner Mike Worster for the approval of a Specific Use Permit (SUP) for Residential Infill Adjacent to an Established Subdivision and a Guest Quarters/Secondary Living Unit for the purpose of constructing a single-family home, accessory structure, detached garage, and guest quarters/secondary living unit on a 8.011-acre tract of land identified as Tract 19-2 of the S. S. McCurry Survey, Abstract No. 146, City of Rockwall, Rockwall County, Texas, zoned Planned Development District 5 (PD-5) for Single-Family 8.4 (SF-8.4) District land uses, addressed as 550 E. Quail Run Road, and take any action necessary.

For the purpose of considering the effects of such a request, the Planning and Zoning Commission will hold a public hearing on <u>Tuesday, May 11, 2021 at 6:00 PM</u>, and the City Council will hold a public hearing on <u>Monday, May 17, 2021 at 6:00 PM</u>. These hearings will be held in the City Council Chambers at City Hall, 385 S. Goliad Street.

As an interested property owner, you are invited to attend these meetings. If you prefer to express your thoughts in writing please return the form to:

Henry Lee

Rockwall Planning and Zoning Dept. 385 S. Goliad Street Rockwall. TX 75087

You may also email your comments to the Planning Department at planning@rockwall.com. If you choose to email the Planning Department please include your name and address for identification purposes.

Your comments must be received by Monday, May 17, 2021 at 4:00 PM to ensure they are included in the information provided to the City Council.

Sincerely,

Ryan Miller, AICP
Director of Planning & Zoning

USE THIS QR CODE TO GO DIRECTLY TO THE WEBSITE



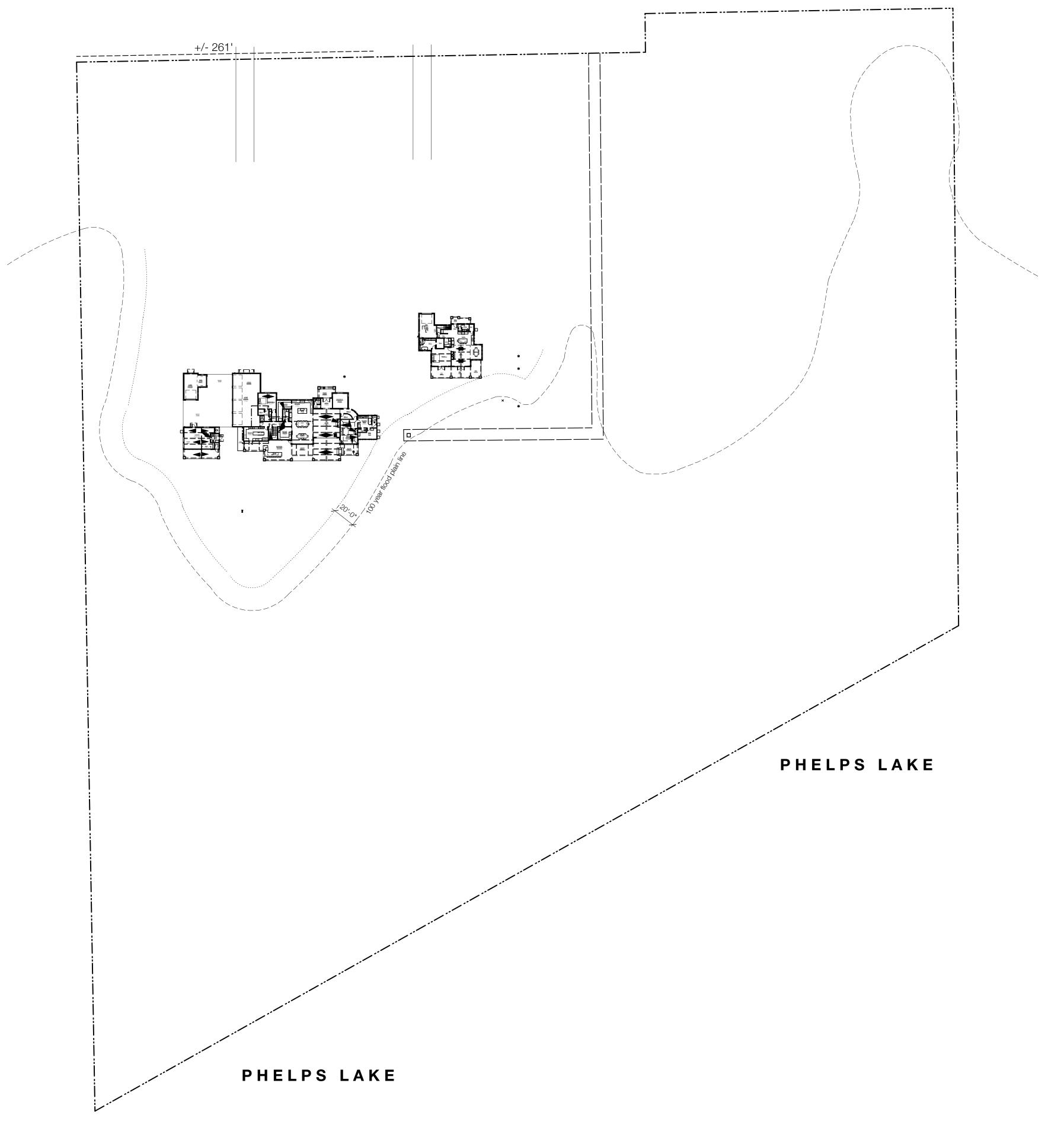
MORE INFORMATION ON THIS CASE CAN BE FOUND AT: https://sites.google.com/site/rockwallplanning/development/development-cases

MONE IN CHARACTER ON THIS GAGE ONLY BE TOOMS AT. https://grees.google.com/site/rockwaipharming/development-edaca
PLEASE RETURN THE BELOW FORM
Case No. Z2021-008: Specific Use Permit for Residential Infill and a Guest Quarters/Secondary Living Unit
Please place a check mark on the appropriate line below:
☐ I am in favor of the request for the reasons listed below.
☐ I am opposed to the request for the reasons listed below.
Name:
Address:

Tex. Loc. Gov. Code, Sec. 211.006 (d) If a proposed change to a regulation or boundary is protested in accordance with this subsection, the proposed change must receive, in order to take effect, the affirmative vote of at least three-fourths of all members of the governing body. The protest must be written and signed by the owners of at least 20 percent of either: (1) the area of the lots or land covered by the proposed change; or (2) the area of the lots or land immediately adjoining the area covered by the proposed change and extending 200 feet from that area.

PLEASE SEE LOCATION MAP OF SUBJECT PROPERTY ON THE BACK OF THIS NOTICE

QUAIL RUN ROAD





O1 RESIDENCE EXTERIOR ELEVATION - LEFT
3.01 Scale: 3/16" = 1'-0"



O1 RESIDENCE EXTERIOR ELEVATION - FRONT
3.01 Scale: 3/16" = 1'-0"

EXTERIOR ELEVATIONS

3.01





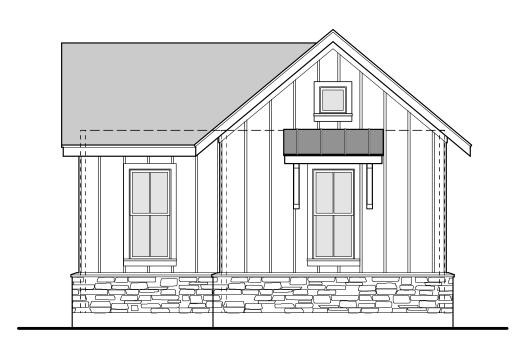


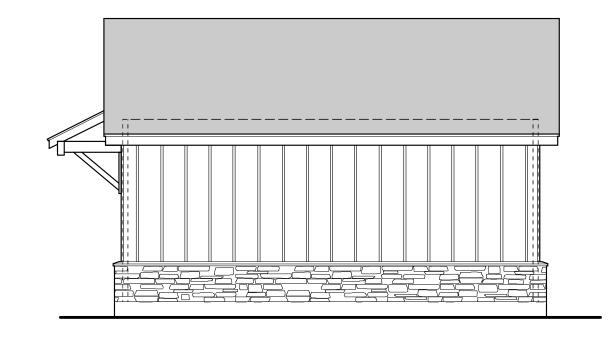
O1 RESIDENCE EXTERIOR ELEVATION - REAR
3.01 Scale: 3/16" = 1'-0"

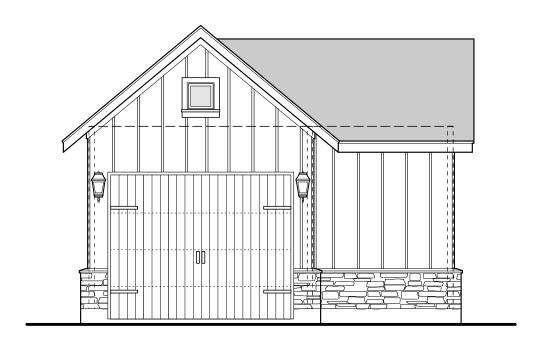
EXTERIOR ELEVATIONS









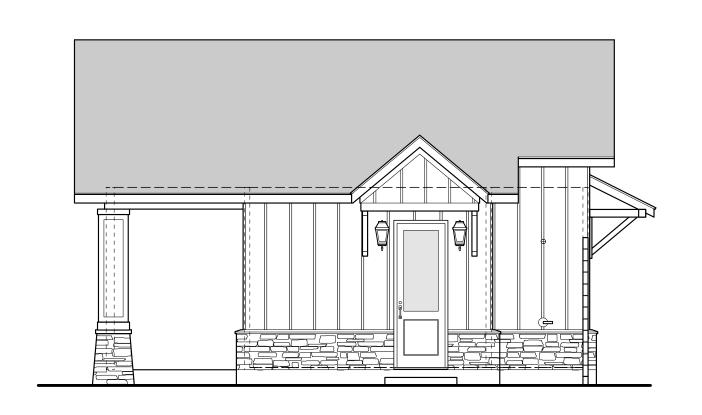


O2 DETATCHED GARAGE ELEVATION
3.01 Scale: 3/16" = 1'-0" LEFT

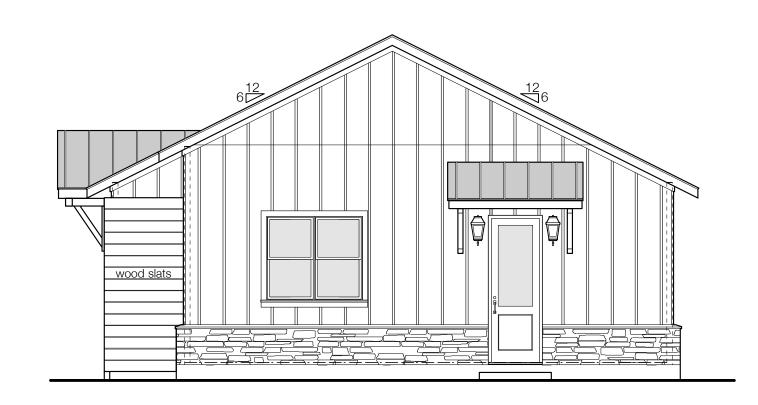
02 DETATCHED GARAGE ELEVATION
3.01 Scale: 3/16" = 1'-0"
FRONT FRONT

O2 DETATCHED GARAGE ELEVATION
3.01 Scale: 3/16" = 1'-0"
RIGHT RIGHT

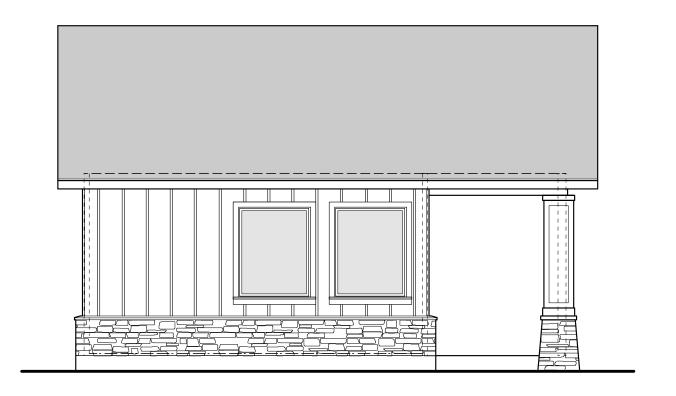
02 DETATCHED GARAGE ELEVATION
3.01 Scale: 3/16" = 1'-0" REAR



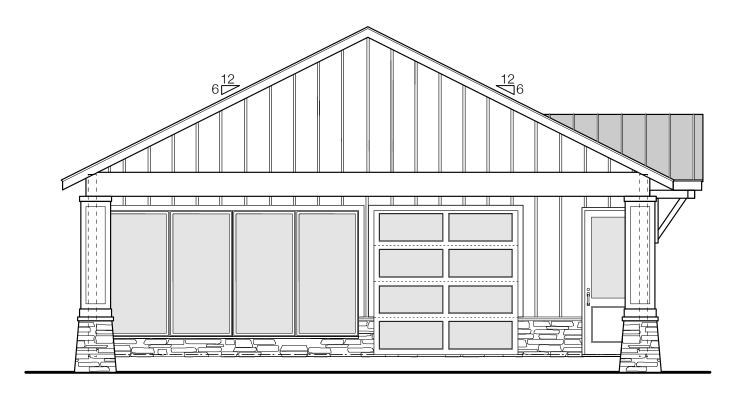




O2 CABANA EXTERIOR ELEVATION - FRONT
3.01 Scale: 3/16" = 1'-0"





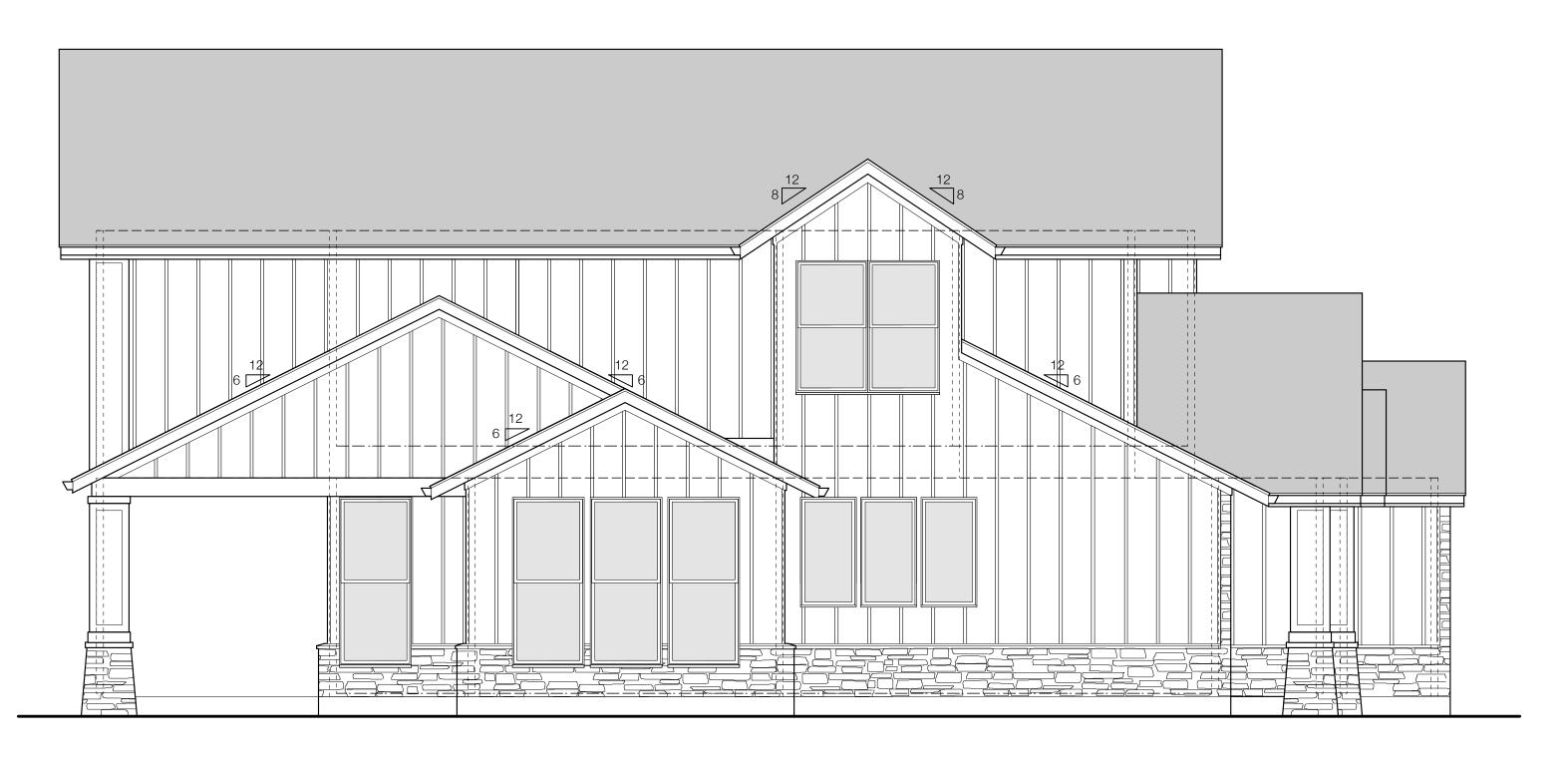


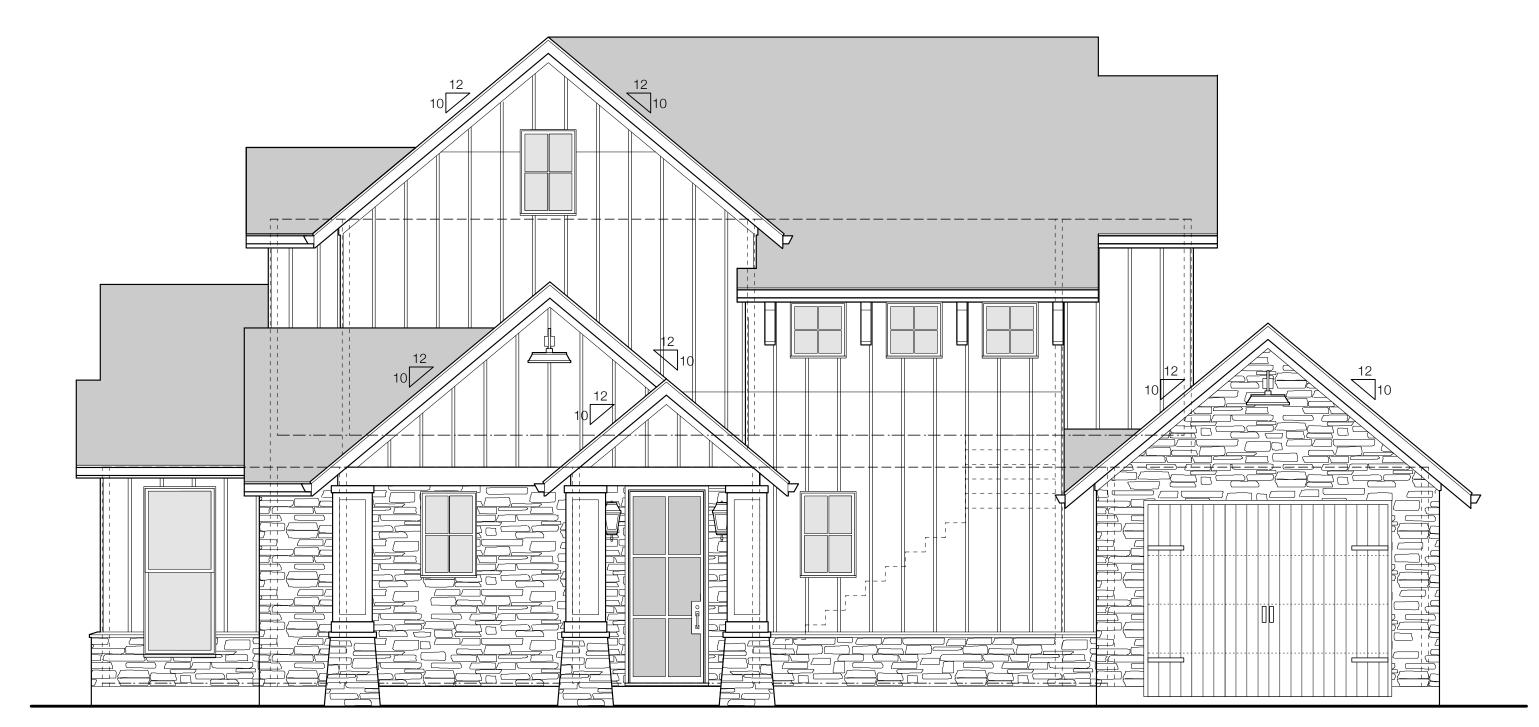
EXTERIOR ELEVATIONS

O2 CABANA EXTERIOR ELEVATION - REAR
3.01 Scale: 3/16" = 1'-0"

DRAWING ISSUE:



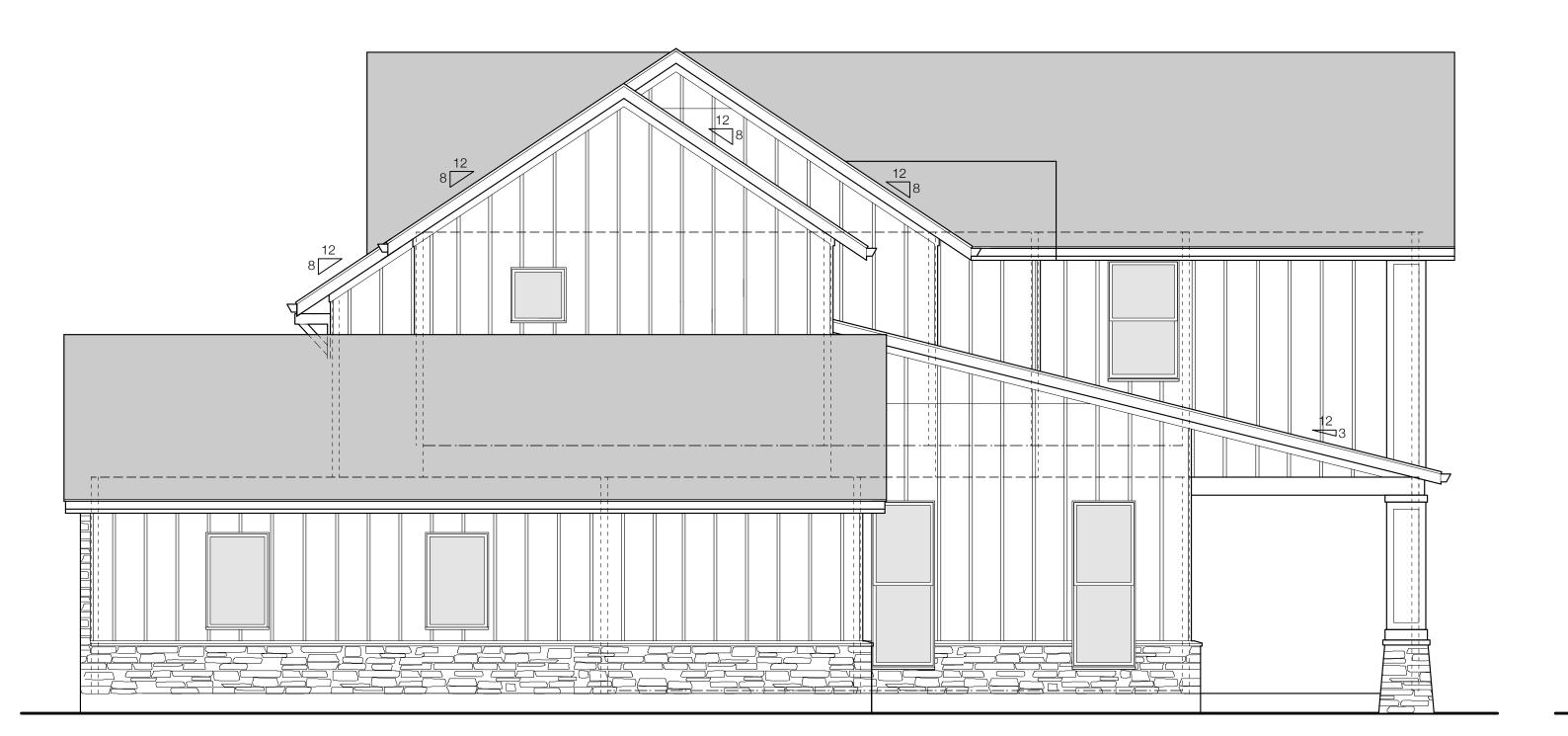




GUEST HOUSE EXTERIOR ELEVATION - LEFT

3.01 Scale: 1/4" = 1'-0"

01 GUEST HOUSE EXTERIOR ELEVATION - FRONT
3.01 Scale: 1/4" = 1'-0"







option 2

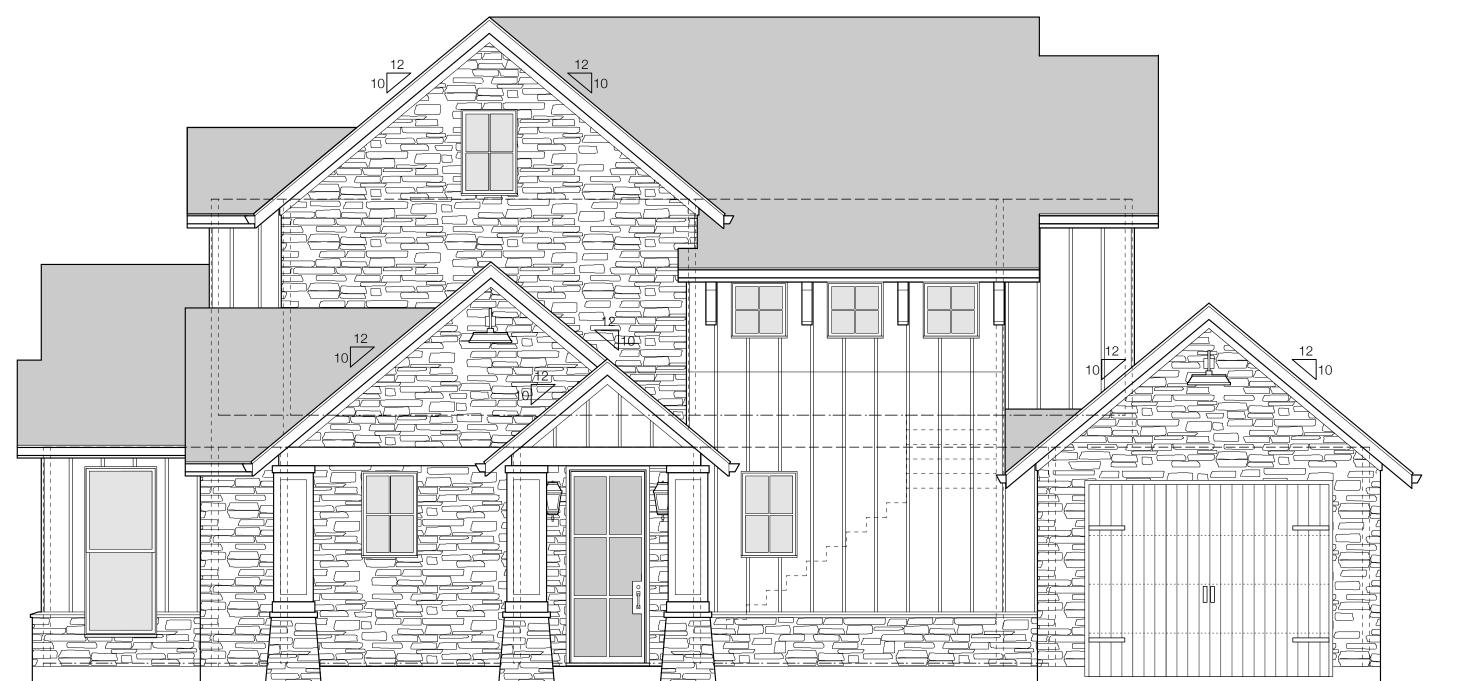
01 GUEST HOUSE EXTERIOR ELEVATION - FRONT
3.01 Scale: 1/4" = 1'-0"

option 1

DRAWING ISSUE:

31, March 2021 : design review

3.01





option 3

option 4 GUEST HOUSE EXTERIOR ELEVATION - FRONT
3.01 Scale: 1/4" = 1'-0"

GUEST HOUSE EXTERIOR ELEVATION - FRONT
3.01 Scale: 1/4" = 1'-0"

GUEST HOUSE EXTERIOR ELEVATION - FRONT
3.01 Scale: 1/4" = 1'-0"



Adjacent Housing Attributes

Address Housing Type		Year Built	House SF	Accessory Building SF	Exterior Materials
550 E. Quail Run Road	RCAD Indicates Vacant		Subject P	roperty	
570 E. Quail Run Road	Single-Family Home	1988	3,257	2215 Brick	(
1244 E. Quail Run Road	Single-Family Home	1975	2,236	6433 Brick	(
Averages:		1982	2.747	4.324	



570 E. Quail Run Road



1244 E. Quail Run Road

CITY OF ROCKWALL

ORDINANCE NO. 21-XX

SPECIFIC USE PERMIT NO. S-2XX

AN ORDINANCE OF THE CITY COUNCIL OF THE CITY OF AMENDING PLANNED DEVELOPMENT ROCKWALL, TEXAS, DISTRICT 5 (PD-5) [ORDINANCE NO. 19-38] AND THE UNIFIED DEVELOPMENT CODE (UDC) [ORDINANCE NO. 20-02] OF THE OF ROCKWALL, ROCKWALL COUNTY, TEXAS, PREVIOUSLY AMENDED, SO AS TO GRANT A SPECIFIC USE PERMIT (SUP) FOR RESIDENTIAL INFILL ADJACENT TO AN ESTABLISHED SUBDIVISION, A GUEST QUARTERS/SECONDARY LIVING UNIT, AND AN ACCESSORY STRUCTURE THAT EXCEEDS **MAXIMUM** ALLOWABLE SIZE TO ALLOW CONSTRUCTION OF A SINGLE-FAMILY HOME, ACCESSORY **DETACHED GUEST** STRUCTURE. GARAGE. AND QUARTERS/SECONDARY LIVING UNIT ON AN 8.011-ACRE TRACT OF LAND, IDENTIFIED AS TRACT 19-2 OF THE S. S. MCCURRY SURVEY, ABSTRACT NO. 146, CITY OF ROCKWALL, ROCKWALL COUNTY, TEXAS, AND MORE SPECIFICALLY DESCRIBED AND DEPICTED IN EXHIBIT 'A' OF THIS ORDINANCE; PROVIDING FOR SPECIAL CONDITIONS: PROVIDING FOR A PENALTY OF FINE NOT TO EXCEED THE SUM OF TWO THOUSAND DOLLARS (\$2,000.00) FOR EACH OFFENSE; PROVIDING FOR A SEVERABILITY CLAUSE; PROVIDING FOR A REPEALER CLAUSE; PROVIDING FOR AN EFFECTIVE DATE.

WHEREAS, the City has received a request from Lance Tyler for the approval of a Specific Use Permit (SUP) for *Residential Infill Adjacent to an Established Subdivision*, a *Guest Quarters/Secondary Living Unit*, and an *accessory structure* that exceeds the maximum allowable size to allow the construction of a single-family home, accessory structure, detached garage, and guest quarters/secondary living unit on an 8.011-acre tract of land being described as Tract 19-2 of the S. S. McCurry Survey, Abstract No. 146, City of Rockwall, Rockwall County, Texas, zoned Planned Development District 5 (PD-5) [*Ordinance No. 19-38*] for Single-Family 8.4 (SF-8.4) District land uses, addressed as 550 E. Quail Run Road, and being more specifically described and depicted in *Exhibit 'A'* of this ordinance, which herein after shall be referred to as the *Subject Property* and incorporated by reference herein; and

WHEREAS, the Planning and Zoning Commission of the City of Rockwall and the governing body of the City of Rockwall, in compliance with the laws of the State of Texas and the ordinances of the City of Rockwall, have given the requisite notices by publication and otherwise, and have held public hearings and afforded a full and fair hearing to all property owners generally, and to all persons interested in and situated in the affected area and in the vicinity thereof, the governing body in the exercise of its legislative discretion has concluded that Planned Development District 5 (PD-5) [Ordinance No. 19-38] the Unified Development Code (UDC) [Ordinance No. 20-02] of the City of Rockwall should be amended as follows:

NOW, THEREFORE, BE IT ORDAINED by the City Council of the City of Rockwall, Texas;

SECTION 1. That the Unified Development Code (UDC) [Ordinance No. 20-02] of the City of

Z2021-008: SUP for 550 E. Quail Run Road Ordinance No. 21-XX; SUP # S-2XX

Rockwall, as heretofore amended, be and the same is hereby amended so as to grant a Specific Use Permit (SUP) for *Residential Infill Adjacent to an Established Subdivision*, a *Guest Quarters/Secondary Living Quarters*, and an *accessory structure* that exceeds the maximum size to allow for the construction of a single-family home, accessory structure, detached garage, and guest quarters/secondary living unit in accordance with Article 04, *Permissible Uses*, the Unified Development Code (UDC) [*Ordinance No. 20-02*] on the *Subject Property*; and,

SECTION 2. That the Specific Use Permit (SUP) shall be subject to the requirements set forth in Subsection 03.01, *General Residential District Standards*, and Subsection 03.08, *Single-Family 8.4 (SF-8.4) District*, of Article 05, *District Development Standards*, of the Unified Development Code (UDC) [*Ordinance No. 20-02*] and to the requirements set forth in Planned Development District 5 (PD-5) [*Ordinance No. 19-38*] -- as heretofore amended and may be amended in the future -- and with the following conditions:

2.1 OPERATIONAL CONDITIONS

The following conditions pertain to the construction of a single-family home, guest quarters/secondary living unit, and accessory building on the *Subject Property* and conformance to these operational conditions are required:

- 1) Development of the *Subject Property* shall generally conform to the *Residential Plot Plan* as depicted in *Exhibit 'B'* of the draft ordinance.
- 2) Construction of a single-family home on the *Subject Property* shall generally conform to the *Building Elevations* depicted in *Exhibit 'C'* of the draft ordinance.
- 3) The construction of the guest quarters/secondary living unit on the *Subject Property* shall generally conform to the *Building Elevations* depicted in *Exhibit 'D'* of the draft ordinance.
- 4) The construction of an accessory structure on the *Subject Property* shall generally conform to the *Building Elevations* depicted in *Exhibit 'E'* of the draft ordinance.
- 5) The accessory structure shall not exceed a maximum size of 620 SF.
- 6) The guest quarters/secondary living unit shall not exceed a maximum size of 3,150 SF.
- 7) The subject property shall be limited to three (3) accessory structures (*i.e.* a detached garage, accessory building, and guest quarters/secondary living unit) as depicted in Exhibit 'B' of the draft ordinance.
- 8) The guest quarters/secondary living unit may be conveyed as a separate housing unit if the property is subdivided -- in accordance with the Unified Development Code (UDC) and Planned Development District 5 (PD-5) -- prior to conveyance; however, should the guest quarters/secondary living unit be modified to not meet the zoning requirements for a single-family home -- prior to the subdivision of land --, the guest quarters/secondary living unit may not be conveyed separately from the primary structure

2.2 COMPLIANCE

Approval of this ordinance in accordance with Subsection 02.02, *Specific Use Permits (SUP)* of Article 11, *Development Applications and Review Procedures*, of the Unified Development Code (UDC) will require the *Subject Property* to comply with the following:

Z2021-008: SUP for 550 E. Quail Run Road Ordinance No. 21-XX; SUP # S-2XX City of Rockwall, Texas

1) Upon obtaining a Building Permit, should the contractor operating under the guidelines of this ordinance fail to meet the minimum operational requirements set forth herein and outlined in the Unified Development Code (UDC), the City may (after proper notice) initiate proceedings to revoke the Specific Use Permit (SUP) in accordance with Subsection 02.02(F), Revocation, of Article 11, Development Applications and Revision Procedures, of the Unified Development Code (UDC) [Ordinance No. 20-02].

SECTION 3. That the official zoning map of the City be corrected to reflect the changes in zoning described herein.

SECTION 4. That all ordinances of the City of Rockwall in conflict with the provisions of this ordinance be, and the same are hereby repealed to the extent of that conflict.

SECTION 5. Any person, firm, or corporation violating any of the provisions of this ordinance shall be deemed guilty of a misdemeanor and upon conviction shall be punished by a penalty of fine not to exceed the sum of *TWO THOUSAND DOLLARS* (\$2,000.00) for each offence and each and every day such offense shall continue shall be deemed to constitute a separate offense.

SECTION 6. If any section or provision of this ordinance or the application of that section or provision to any person, firm, corporation, situation or circumstance is for any reason judged invalid, the adjudication shall not affect any other section or provision of this ordinance or the application of any other section or provision to any other person, firm, corporation, situation or circumstance, and the City Council declares that it would have adopted the valid portions and applications of the ordinance without the invalid parts and to this end the provisions of this ordinance shall remain in full force and effect.

SECTION 7. That this ordinance shall take effect immediately from and after its passage.

PASSED AND APPROVED BY THE CITY COUNCIL OF THE CITY OF ROCKWALL, TEXAS, THIS THE 7^{TH} DAY OF JUNE, 2021.

	Kevin Fowler, <i>Mayor</i>
ATTEST:	
Kristy Cole, City Secretary	
APPROVED AS TO FORM:	
Frank J. Garza, City Attorney	

1st Reading: <u>May 17, 2021</u>

2nd Reading: *June 7, 2021*

Exhibit 'A' Location Map and Survey

<u>Address:</u> 550 E. Quail Run Road <u>Legal Description:</u> Tract 19-2 of the S. S. McCurry Survey, Abstract No. 146



Exhibit 'B':
Residential Plot Plan
QUAIL RUN ROAD

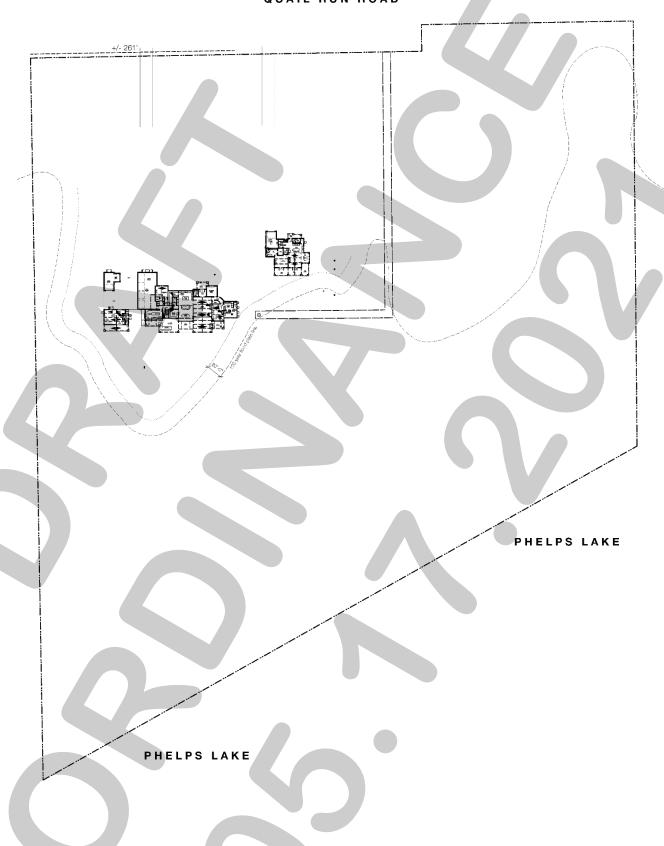
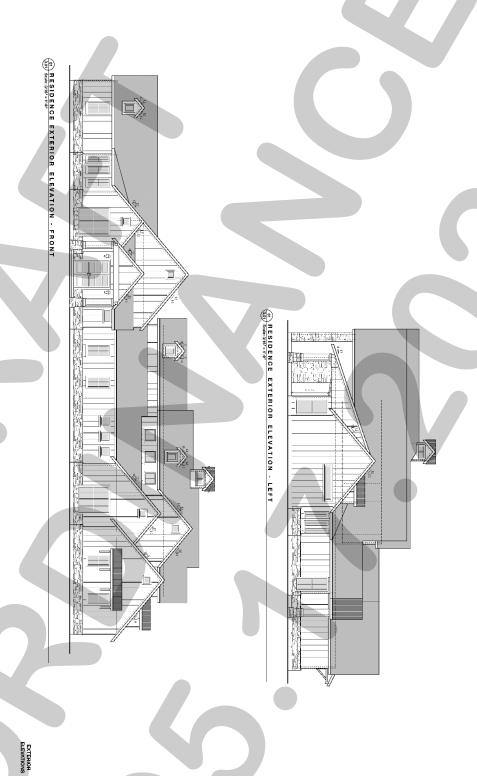


Exhibit 'C': Building Elevations

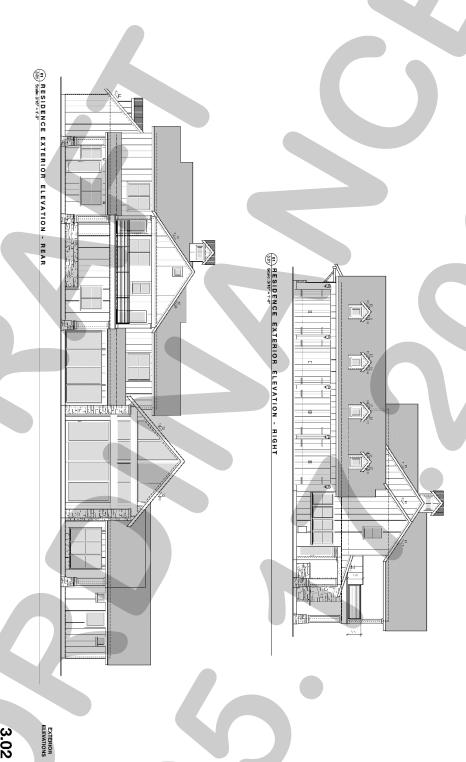


Z2021-008: SUP for 550 E. Quail Run Road Ordinance No. 21-XX; SUP # S-2XX

3.01

Page | 7

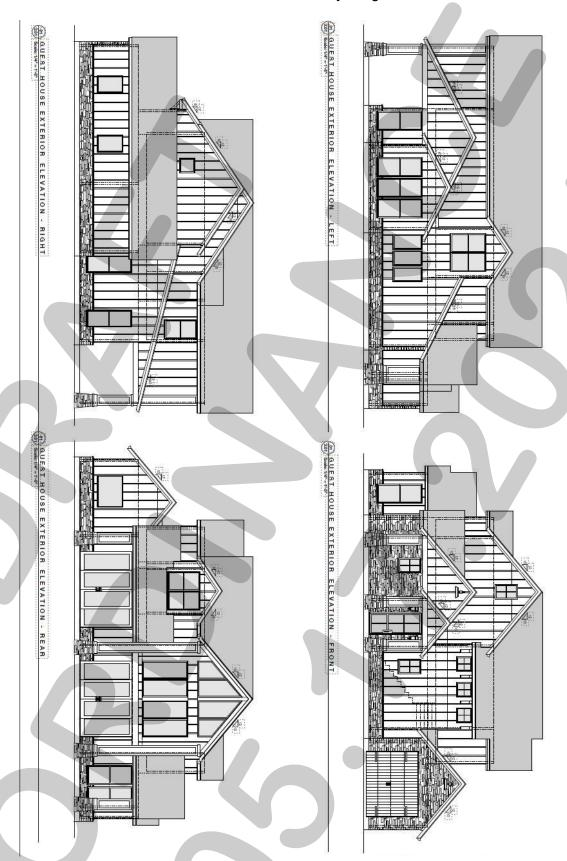
Exhibit 'C': Building Elevations



Z2021-008: SUP for 550 E. Quail Run Road Ordinance No. 21-XX; SUP # S-2XX

Page | 8

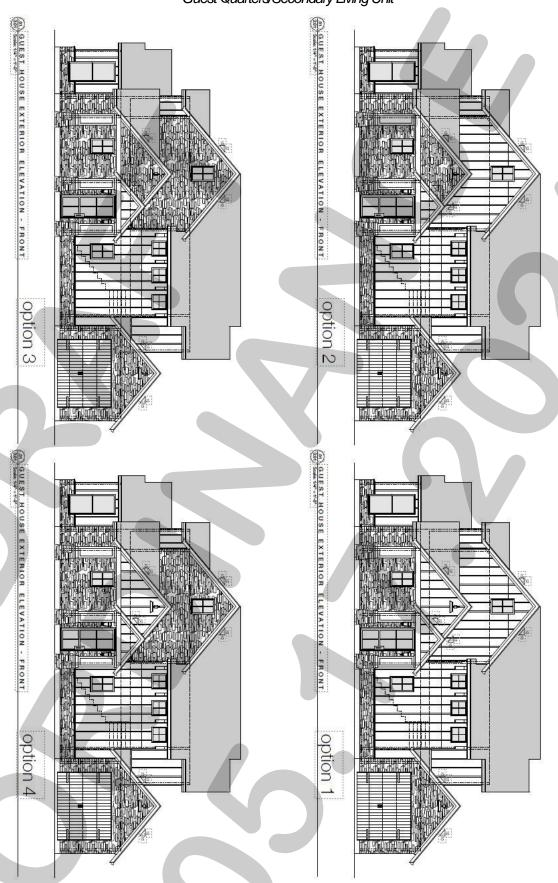
Exhibit 'D':Guest Quarters/Secondary Living Unit



Z2021-008: SUP for 550 E. Quail Run Road Ordinance No. 21-XX; SUP # S-2XX

Page | 9

Exhibit 'D':Guest Quarters/Secondary Living Unit

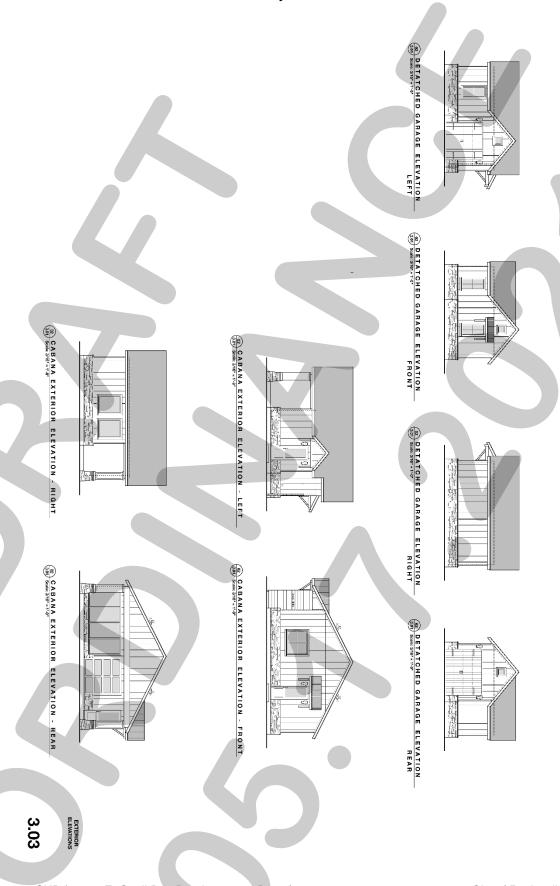


Z2021-008: SUP for 550 E. Quail Run Road Ordinance No. 21-XX; SUP # S-2XX

Page | 10

City of Rockwall, Texas

Exhibit 'E':
Accessory Structure



Z2021-008: SUP for 550 E. Quail Run Road Ordinance No. 21-XX; SUP # S-2XX

Page | 11



MEMORANDUM

TO: Mary Smith, Interim City Manager

CC: Honorable Mayor and City Council

FROM: Ryan Miller, Director of Planning and Zoning

DATE: May 17, 2021

SUBJECT: Z2021-009; SPECIFIC USE PERMIT (SUP) FOR A RESIDENTIAL INFILL

FOR 704 PARKS AVENUE

Attachments

Case Memo

Development Application

Location Map

HOA Notification Map

Neighborhood Notification Email

Property Owner Notification Map

Property Owner Notification List

Public Notice

Survey

Residential Plot Plan

Building Elevations

Building Rendering

Housing Analysis

Draft Ordinance

Summary/Background Information

Hold a public hearing to discuss and consider a request by Michael Morgan on behalf of the owner Gary Scott Barron for the approval of an ordinance for a *Specific Use Permit (SUP)* allowing *Residential Infill in an Established Subdivision* for the purpose of constructing a single-family home on a 0.16-acre parcel of land identified as Lot 9, Block D, Foree Addition, City of Rockwall, Rockwall County, Texas, zoned Single-Family 7 (SF-7) District, addressed as 704 Parks Avenue, and take any action necessary (1st Reading).

Action Needed

The City Council is being asked to approve, approve with condition, or deny the proposed Specific Use Permit (SUP).



PHONE: (972) 771-7745 • EMAIL: PLANNING@ROCKWALL.COM

TO: Mayor and City Council

DATE: May 17, 2021
APPLICANT: Michael Morgan

CASE NUMBER: Z2021-009; Specific Use Permit (SUP) for a Residential Infill for 704 Parks Avenue

SUMMARY

Hold a public hearing to discuss and consider a request by Michael Morgan on behalf of the owner Gary Scott Barron for the approval of a Specific Use Permit (SUP) for Residential Infill in an Established Subdivision for the purpose of constructing a singlefamily home on a 0.16-acre parcel of land identified as Lot 9, Block D, Foree Addition, City of Rockwall, Rockwall County, Texas, zoned Single-Family 7 (SF-7) District, addressed as 704 Parks Avenue, and take any action necessary.

BACKGROUND

The subject property is located within the Foree Subdivision, which was filed with Rockwall County on February 7, 1913. According to Rockwall Central Appraisal District (RCAD), a single-family home was constructed on Lots 7, 8, & 9, Block D, Foree Addition in 1980; however, these properties were never assembled or replatted. Staff should note that these three (3) parcels of land are considered to be *Lots of Record* or "...parcel[s] of land which is [are] part of a subdivision, the map or plat of which has been recorded in the office of the County Clerk of Rockwall County ... prior to the adoption date of the ordinance [1983] from which this [the] Unified Development Code is derived which has not been divided [or assembled] since recording." This means that each of the three (3) parcels could be conveyed individually and developed in accordance with the Single-Family 7 (SF-7) District standards. In 2019, the single-family home situated on these three (3) lots was demolished under *BLD2019-3321*. On April 6, 2020, the City Council approved two (2) Specific Use Permits [Case No.'s Z2020-002 & Z2020-003] for Residential Infill in an Established Subdivision for Lots 7 & 8, Block D, Foree Addition. Following this approval, a single-family home was constructed on each of these lots (*BLD2019-3322 & BLD2020-0172*). Lot 9, Block D, Foree Addition (i.e. the subject property) has remained vacant since the single-family home was demolished.

PURPOSE

The applicant is requesting the approval of a Specific Use Permit (SUP) for the purpose of constructing a single-family home on the subject property in accordance with Subsection 02.03(B)(11), Residential Infill in or Adjacent to an Established Subdivision, of Article 04, Permissible Uses, of the Unified Development Code (UDC).

ADJACENT LAND USES AND ACCESS

The subject property is located at 704 Parks Avenue. The land uses adjacent to the subject property are as follows:

North:

Directly north of the subject property are three (3) single-family homes (706, 708, & 714 Heath Street) followed by Heath Street, which is designated as a R2 (*i.e. residential, two [2] lane, undivided roadway*) on the Master Thoroughfare Plan contained in the OURHometown Vision 2040 Comprehensive Plan. Beyond Heath Street are three (3) residential subdivisions (*i.e. the Pecan Grove, Stark, & Wade Subdivisions*). All of these areas are zoned Single-Family 7 (SF-7) District.

South:

Directly south of the subject property are five (5) residential homes followed by Lillian Street, which is designated as a R2 (*i.e. residential, two [2] lane, undivided roadway*) on the Master Thoroughfare Plan contained in the OURHometown Vision 2040 Comprehensive Plan. Beyond this are four (4) more residential homes followed by Williams Street, which is identified as a *Minor Collector* on the Master Thoroughfare Plan contained in the

OURHometown Vision 2040 Comprehensive Plan. Williams Street is the boundary to the Old Town Rockwall (OTR) Historic District. All of these areas are zoned Single-Family 7 (SF-7) District.

<u>East</u>: Directly east of the subject property is N. Clark Street followed by two (2) rows of single-family homes fronting onto Nash Street. Both of these streets are designated as a R2 (i.e. residential, two [2] lane, undivided roadway) on the Master Thoroughfare Plan contained in the OURHometown Vision 2040 Comprehensive Plan. Beyond this is a 6.210-acre parcel of land that is occupied with a house of worship (i.e. Rockwall Assembly of God). All of these properties are zoned Single-Family 7 (SF-7) District.

<u>West</u>: Directly west of the subject property are eight (8) houses fronting onto Parks Avenue, which is designated as a R2 (i.e. residential, two [2] lane, undivided roadway) on the Master Thoroughfare Plan contained in the OURHometown Vision 2040 Comprehensive Plan. All of these properties are zoned Single-Family 7 (SF-7) District.

CHARACTERISTICS OF THE REQUEST AND CONFORMANCE TO THE CITY'S CODES

Article 13, *Definitions*, of the Unified Development Code (UDC) defines *Residential Infill in or Adjacent to an Established Subdivision* as "(t)he new development of a single-family home or duplex on an existing vacant or undeveloped parcel of land or the redevelopment of a developed parcel of land for a new single-family home or duplex within an established subdivision that is mostly or entirely built-out." An *established subdivision* is further defined in Subsection 02.03(B)(11) of Article 04, Permissible Uses, of the UDC as "...a subdivision that consists of five (5) or more lots, that is 90% developed, and that has been in existence for more than ten (10) years." As stated above the Foree Subdivision has been in existence since February 7, 1913 and is considered to be more than 90% developed. The *Permissible Use Charts* contained in Article 04, *Permissible Uses*, of the UDC, requires a Specific Use Permit (SUP) for *Residential Infill in or Adjacent to an Established Subdivision* in all single-family zoning districts, the Two-Family (2F) District, the Downtown (DT) District, and the Residential-Office (RO) District. This property being in a Single-Family 7 (SF-7) District requires a Specific Use Permit (SUP).

In addition, according to Subsection 02.03(B)(11) of Article 04, *Permissible Uses*, of the UDC states that, "...the Planning and Zoning Commission and City Council shall consider the proposed size, location, and architecture of the home compared to the existing housing ... [and] (a)ll housing proposed under this section [i.e. Residential Infill in or Adjacent to an Established Subdivision] shall be constructed to be architecturally and visually similar or complimentary to the existing housing ..." The following is a summary of observations concerning the housing on Parks Street compared to the house proposed by the applicant:

Housing Design and Characteristics	Existing Housing on Parks Avenue and the Subject Property	Proposed Housing
Building Height	Majority One (1) Story with One (1), Two (2) Story	Two (2) Story (32'-9" to the Peak of the Roof)
Building Orientation	All homes face towards Parks Street with the exception of 601 Parks Street, which faces onto Lillian Street.	The front elevation of the home will face on to Parks Street.
Year Built	1929-2020	N/A
Building SF on Property	946 SF – 3,912 SF	4,004 SF (2,390 SF of Air-Conditioned Space)
Building Architecture	Various [Minimal Traditional, Tudor, Ranch, etc.]	Comparable Architecture to the Surrounding Single-Family Homes
Building Setbacks:		,
Front	The front setbacks range from 20-feet to 25-feet along Parks Street.	20-Feet
Side	The side yard setbacks appear to be between five (5) and six (6) feet.	6-Feet
Rear	The rear yard setbacks appear to be greater than ten (10) feet, with the exception of accessory structures which appear to be between zero (0) and three (3) feet.	44-Feet, 5-Inches
Building Materials	Wood, Masonite, and/or Aluminum Siding and Brick	Hardi Board Siding, Composition Roof Shingles, and Standing Seam Metal Roof
Paint and Color	Pink, Yellow, White, and Tan	Tan
Roofs	Composite Shingles and Standing Seam Metal	Composite Shingle and Standing Seam Metal Roof

Driveways/Garages	A mixture of front entry garages/driveways. Some	
	houses do not have a garage and one (1) house has	
	a carport.	

Staff should note that the proposed single-family home meets all of the density and dimensional requirements for the Single Family 7 (SF-7) District as stipulated by the Unified Development Code (UDC). For the purpose of comparing the proposed home to the existing single-family housing located adjacent to or in the vicinity of the *subject property*, staff has provided photos of the properties along Parks Avenue and the proposed building elevations in the attached packet. The approval of this request is a discretionary decision to the Planning and Zoning Commission and City Council pending a finding that the proposed house will not have a negative impact on the existing subdivision.

NOTIFICATIONS

On April 26, 2021, staff mailed 114 notices to property owners and occupants within 500-feet of the subject property. Staff also notified the Caruth Lakes (*i.e. Caruth Ridge Estates*) Homeowners Association (HOA), which is the only HOA/Neighborhood Organization within 1,500-feet of the subject property participating in the Neighborhood Notification Program. Additionally, staff posted a sign on the subject property, and advertised the public hearings in the Rockwall Herald Banner as required by the Unified Development Code (UDC). At the time this report was drafted staff had not received any notices.

CONDITIONS OF APPROVAL

If the City Council chooses to approve the applicant's request for a <u>Specific Use Permit (SUP)</u> for Residential Infill in an Established Subdivision, then staff would propose the following conditions of approval:

- (1) The applicant shall be responsible for maintaining compliance with the operational conditions contained in the Specific Use Permit (SUP) ordinance and which are detailed as follows:
 - (a) Development of the *Subject Property* shall generally conform to the <u>Residential Plot Plan</u> as depicted in *Exhibit 'B'* of the draft ordinance.
 - (b) Construction of a single-family home on the *Subject Property* shall generally conform to the *Building Elevations* depicted in *Exhibit 'C'* of the draft ordinance; and,
 - (c) Once construction of the single-family home has been completed, inspected, and accepted by the City, the Specific Use Permit (SUP) shall expire, and no further action by the property owner shall be required.
- (2) Any construction resulting from the approval of this Specific Use Permit (SUP) shall conform to the requirements set forth by the Unified Development Code (UDC), the International Building Code (IBC), the Rockwall Municipal Code of Ordinances, city adopted engineering and fire codes and with all other applicable regulatory requirements administered and/or enforced by the state and federal government.

PLANNING AND ZONING COMMISSION

On May 11, 2021, the Planning and Zoning Commission approved a motion to recommend approval of the Specific Use Permit (SUP) by a vote of 5-0, with Commissioners Moeller and Conway absent.



Platting Application Fees:

[] Master Plat (\$100.00 + \$15.00 Acre) ¹ [] Preliminary Plat (\$200.00 + \$15.00 Acre) ¹

DEVELOPMENT APPLICATION

City of Rockwall Planning and Zoning Department 385 S. Goliad Street Rockwall, Texas 75087

- STAFF USE ONLY	
PLANNING & ZONING CASE NO.	22021-009
NOTE: THE APPLICATION IS NOT CO	ONSIDERED ACCEPTED BY THE

<u>NOTE:</u> THE APPLICATION IS NOT CONSIDERED ACCEPTED BY THE CITY UNTIL THE PLANNING DIRECTOR AND CITY ENGINEER HAVE SIGNED BELOW.

DIRECTOR OF PLANNING:

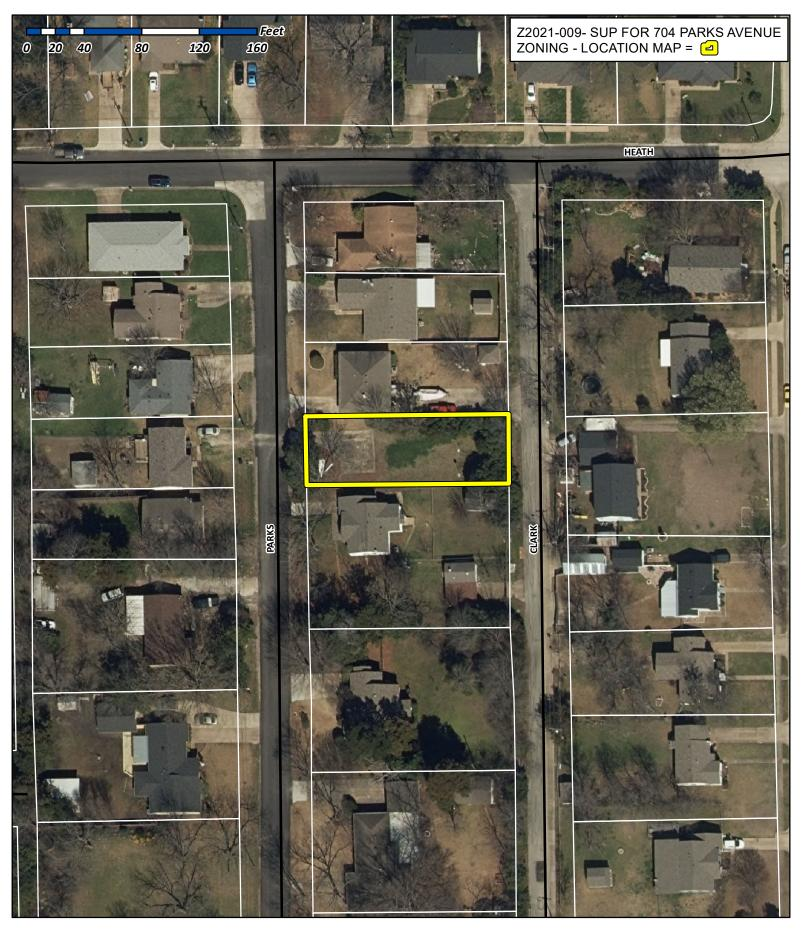
[] Zoning Change (\$200.00 + \$15.00 Acre) ¹ [X] Specific Use Permit (\$200.00 + \$15.00 Acre) ¹

CITY ENGINEER:

Zoning Application Fees:

Please check the appropriate box below to indicate the type of development request	[SELECT ONLY ONE BOX]:
--	------------------------

[] Replat (\$300. [] Amending or [] Plat Reinstate Site Plan Applica [] Site Plan (\$25	00.00 + \$20.00 Acre) ¹ 00 + \$20.00 Acre) ¹ Minor Plat (\$150.00) ement Request (\$100.00) tion Fees: 60.00 + \$20.00 Acre) ¹ e Plan/Elevations/Landscaping	Plan (\$100.00)	[] PD Developm Other Applicatio [] Tree Remova [] Variance Req Notes: 1: In determining th per acre amount. For	n Fees: I (\$75.00) uest (\$100.00)	ne exact acreage	e when multip	
DDODEDTY INIC	ORMATION [PLEASE PRINT]						
	704 Parl	15 Avo					
Subdivision	Force A	ddition		Lot	9	Block	D
	Parles Ave		SH				
	PLAN AND PLATTING IN						
Current Zoning			Current Use	Pas -	denta	l	
Proposed Zoning			Proposed Use	THE RESERVE AND PROPERTY OF	dent	CONCRETE SOUR SERVICE OF	
Acreage	0.161	Lots [Current]		Lots [I	Proposed]	0.1	61
	D PLATS: By checking this box you					with regard	
	fure to address any of staff's comm CANT/AGENT INFORM.				• •		.,
	Gary Scott Be		[V] Applicant	Michae	/ Ma	CA A	<i>1</i>]
Contact Person	Gary Scott	Race	Contact Person	Michae	1 Ma	can.	
Address	1385 Tangle	Dayror		14 Kes			
	1303 121/312	VINE		, , , , , , ,	,,,,,		
City, State & Zip	Rockwall,	TX 75087	City, State & Zip	Heath	TX	750	32
Phone	325-864-6	-1130	Phone	469.6	00.9.	861	
E-Mail	scottbarrong	eld gmail.com	M E-Mail	nichael	e bi	rildno	im. cen
NOTARY VERIF Before me, the undersi	ICATION [REQUIRED] gned authority, on this day person ue and certified the following:						
cover the cost of this ap that the City of Rockwo permitted to reproduce information."	om the owner for the purpose of the polication, has been paid to the City all (i.e. "City") is authorized and per any copyrighted information subm	y of Rockwall on this the ermitted to provide informa nitted in conjunction with th	day of tion contained within th	, 20 _ is application to th	. By sign he public. The international	ning this appl City is also	ication, I agree authorized and auest for public
Given under my hand a	nd seal of office on this the $\underline{\mathcal{S}}$	day of April	, 20 <u>21</u> .		Notar	ry ID #6816: nmission Ex	369
		Deg 5. B.		The of		ıly 28, 2024	
Notary Public in	and for the State of Texas	Al Yola	tans	My Comm	nission Expires	7-2	18-24
DEVELOPM	ENT APPLICATION . CITY OF ROCK	WALL . 385 SOUTH GOLIAD	STREET * ROCKWALL, T	X 75087 • [P] (972	!) 771-7745 • [





City of Rockwall Planning & Zoning Department 385 S. Goliad Street

Planning & Zoning Department 385 S. Goliad Street Rockwall, Texas 75032 (P): (972) 771-7745 (W): www.rockwall.com The City of Rockwall GIS maps are continually under development and therefore subject to change without notice. While we endeavor to provide timely and accurate information, we make no guarantees. The City of Rockwall makes no warranty, express or implied, including warranties of merchantability and fitness for a particular purpose. Use of the information is the sole responsibility of the user.

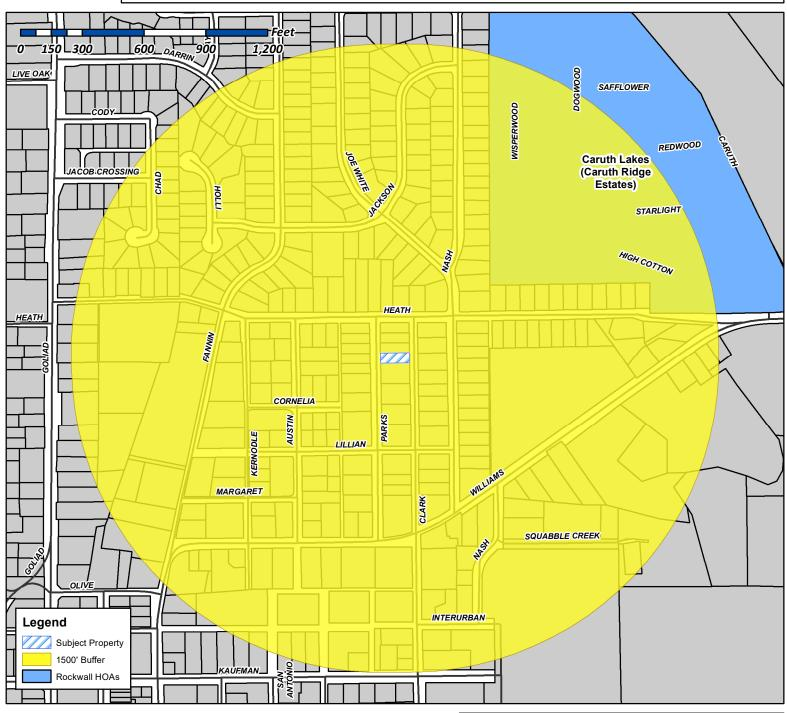




City of Rockwall

Planning & Zoning Department 385 S. Goliad Street Rockwall, Texas 75087 (P): (972) 771-7745 (W): www.rockwall.com The City of Rockwall GIS maps are continually under development and therefore subject to change without notice. While we endeavor to provide timely and accurate information, we make no guarantees. The City of Rockwall makes no warranty, express or implied, including warranties of merchantability and fitness for a particular purpose. Use of the information is the sole responsibility of the user.





Case Number: Z2021-009

Case Name: SUP for Residential Infill

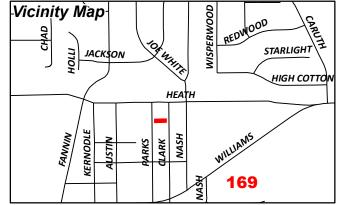
Case Type: Zoning

Zoning: Single-Family 7 (SF-7) District

Case Address: 704 Parks Avenue

Date Created: 4/15/2021

For Questions on this Case Call (972) 771-7745



Lee, Henry

From: Gamez, Angelica

Sent: Friday, April 23, 2021 3:34 PM

Cc: Miller, Ryan; Gonzales, David; Lee, Henry

Subject: Neighborhood Notification Program [Z2021-009]

Attachments: Public Notice (04.27.2021).pdf; HOA Map Z2021-009.pdf

HOA/Neighborhood Association Representative:

Per your participation in the <u>Neighborhood Notification Program</u>, you are receiving this notice to inform your organization that a zoning case has been filed with the City of Rockwall that is located within 1,500-feet of the boundaries of your neighborhood. As the contact listed for your organization, you are encouraged to share this information with the residents of your subdivision. Please find the attached map detailing the property requesting to be rezoned in relation to your subdivision boundaries. Additionally, below is the summary of the zoning case that will be published in the Rockwall Herald Banner on <u>April 23, 2021</u>. The Planning and Zoning Commission will hold a public hearing on <u>Tuesday, May 11, 2021 at 6:00 PM</u>, and the City Council will hold a public hearing on <u>Monday, May 17, 2021 at 6:00 PM</u>. Both hearings will take place at 6:00 PM at City Hall, 385 S. Goliad, Rockwall, TX 75087.

All interested parties are encouraged to submit public comments via email to Planning@rockwall.com at least 30 minutes in advance of the meeting. Please include your name, address, and the case number your comments are referring to. These comments will be read into the record during each of the public hearings. Additional information on all current development cases can be found on the City's website:

https://sites.google.com/site/rockwallplanning/development/development-cases.

Z2021-009 SUP for Residential Infill

Hold a public hearing to discuss and consider a request by Michael Morgan on behalf of the owner Gary Scott Barron for the approval of a <u>Specific Use Permit (SUP)</u> for <u>Residential Infill in an Established Subdivision</u> for the purpose of constructing a single-family home on a 0.16-acre parcel of land identified as Lot 9, Block D, Foree Addition, City of Rockwall, Rockwall County, Texas, zoned Single-Family 7 (SF-7) District, addressed as 704 Parks Avenue, and take any action necessary.

Thank you,

Angelica Gamez

Planning & Zoning Coordinator City of Rockwall 972.771.7745 Office 972.772.6438 Direct http://www.rockwall.com/planning/

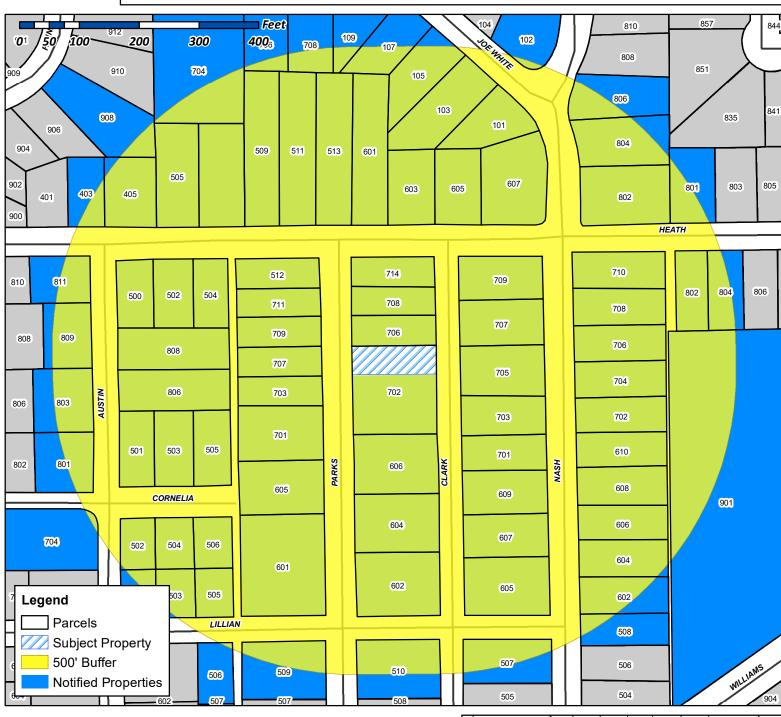
This email was scanned by Bitdefender



City of Rockwall

Planning & Zoning Department 385 S. Goliad Street Rockwall, Texas 75087 (P): (972) 771-7745 (W): www.rockwall.com The City of Rockwall GIS maps are continually under development and therefore subject to change without notice. While we endeavor to provide timely and accurate information, we make no guarantees. The City of Rockwall makes no warranty, express or implied, including warranties of merchantability and fitness for a particular purpose. Use of the information is the sole responsibility of the user.





Case Number: Z2021-009

Case Name: SUP for Residential Infill

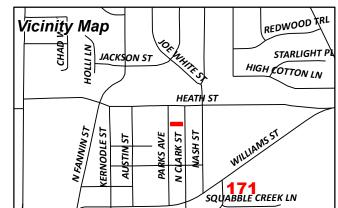
Case Type: Zoning

Zoning: Single-Family 7 (SF-7) District

Case Address: 704 Parks Avenue

Date Created: 4/15/2021

For Questions on this Case Call (972) 771-7745



ROLAND RANDY C AND ANDREA B 101 JOE WHITE ST ROCKWALL, TX 75087 PYLAND KENNETH C & MELANIE M 102 JOE WHITE ST ROCKWALL, TX 75087 GLASS JERRY R 103 JOE WHITEST ROCKWALL, TX 75087

SILVA MANUEL 1041 E FM 552 ROCKWALL, TX 75087 WARDELL JOHN P & JULIE C 105 JOE WHITE ST ROCKWALL, TX 75087 KRIZAN RASTISLAV 107 JOE WHITE ROCKWALL, TX 75087

PEOPLES JIMMIE DALE 109 JOE WHITE ST ROCKWALL, TX 75087 SABRSULA MELISSA 1571 ANNA CADE RD ROCKWALL, TX 75087

KINSEY TARI L AND DONALD H 2 MANOR CT HEATH, TX 75032

HENRY AMANDA A 205 S CLARK ROCKWALL, TX 75087 RICHARD HARRIS AND JUDY HARRIS FAMILY TRUST RICHARD AND JUDY HARRIS- TRUSTEES 210 GLENN AVENUE ROCKWALL, TX 75087

REDDEN POLLY PEOPLES 213 SOVEREIGN CT ROCKWALL, TX 75032

PARK ALLEN 2301 LAFAYETTE DR HEATH, TX 75032 BLAZEK ALVIN F & DOROTHY H 2614 W 10TH ST DALLAS, TX 75211 GLASS JERRY R 301 MEADOWDALE DR ROCKWALL, TX 75087

BREWER SHERI RENEE 30113 TROUTDALE SCENIC DR EVERGREEN, CO 80439 LASKY KRISTINE ELIZABETH 3021 RIDGE RD STE A-66 ROCKWALL, TX 75032 ZYLKA JOE AND BONNIE 3021 RIDGE RD STE A-66 ROCKWALL, TX 75032

VANHORN PENNI AND JOE ZYLKA AND BONNIE ZYLKA 3021 RIDGE RD STE A-66 ROCKWALL, TX 75032

WALLS JEFFREY V & NATALIE ANN 3115 CHINESE FIR DR HEATH, TX 75126 RICHARD HARRIS AND JUDY HARRIS FAMILY TRUST RICHARD AND JUDY HARRIS- TRUSTEES 403 E HEATH ST ROCKWALL, TX 75087

PARK ALLEN 405 E HEATH ST ROCKWALL, TX 75087 HODGES PATRICK L 481 ARCADIA WAY ROCKWALL, TX 75087 KIRKPATRICK DAVID S & RHONDA D 500 E HEATH ST ROCKWALL, TX 75087

HOLZHEIMER THOMAS R AND NICOLE M 501 CORNELIA ST ROCKWALL, TX 75087 GREENAWALT PATRICK ALAN 501 LILLIAN ST ROCKWALL, TX 75087 BARNETT GEORGE S 502 CORNELIA ST ROCKWALL, TX 75087

MCINTIRE J M & ERLINDA 502 E HEATH ST ROCKWALL, TX 75087 ALSOBROOK HAROLD DAVID JR 503 CORNELIA ROCKWALL, TX 75087 AWAJA PROPERTIES LLC 503 LILLIANST ROCKWALL, TX 75087

ALSOBROOK HAROLD DAVID JR TANTON MELVIN V JR ALSOBROOK HAROLD DAVID JR **504 CORNELIA** 504 E HEATH ST **505 CARRIAGE TR** ROCKWALL, TX 75087 ROCKWALL, TX 75087 ROCKWALL, TX 75087 VANHORN PENNI AND SCHMIDT JERRY LEE AND BARBARA JEAN **BARRON GILDARDO** JOE ZYLKA AND BONNIE ZYLKA **505 CORNELIA 505 LILLIAN ST** 505 E HEATH ST ROCKWALL, TX 75087 ROCKWALL, TX 75087 ROCKWALL, TX 75087 **BUTLER JOSEPH DAVID AND ROSE LOUISE** ALSOBROOK HAROLD DAVID JR UC RUBEN & EDITH CORTE DE **506 CORNELIA** 506 LILLIAN ST 507 NASH ST ROCKWALL, TX 75087 ROCKWALL, TX 75087 ROCKWALL, TX 75087 **CAWTHON RICK** DOROTIK DAVID W REDDEN POLLY PEOPLES **509 PARKS AVE** 509 E HEATH ST 508 NASH ST ROCKWALL, TX 75087 ROCKWALL, TX 75087 ROCKWALL, TX 75087 RICHARDSON PATRICE ALLEGRETTO RICHARD JR AND SARAH ANN RICHARDSON PATRICE 510 COVE RIDGE RD 510 PARKS AVE 511 E HEATH ST HEATH, TX 75032 ROCKWALL, TX 75087 ROCKWALL, TX 75087 **COATS LOIS LOUISE** GREENAWALT PATRICK AND COURTNEY TROWBRIDGE PATRICK A & ELIZABETH 512 E HEATH ST 513 E HEATH ST 601 PARKS AVE ROCKWALL, TX 75087 ROCKWALL, TX 75087 ROCKWALL, TX 75087 STEGALL VENTURES LLC STARK ROBERT C SIMMONS APRIL R **601 SUNSET HILL DRIVE** 601 E HEATH ST **602 NASH STREET** ROCKWALL, TX 75087 ROCKWALL, TX 75087 ROCKWALL, TX 75087 **LEAL ROLAND & CAROL** SUTTON JUDITH A HOWARD DEBORAH K **602 PARKS AVENUE** 603 E HEATH ST 604 NASH ST ROCKWALL, TX 75087 ROCKWALL, TX 75087 ROCKWALL, TX 75087

ESTATE OF SUSAN ELAINE BYRD DAVIS 605 STORRS ROCKWALL, TX 75087

FUQUA MATTHEW

604 PARKS AVE

ROCKWALL, TX 75087

STARK ROBERT S & TINA J 605 E HEATH ST ROCKWALL, TX 75087

LINDSAY WILLIAM & JULIA

605 NASH ST

ROCKWALL, TX 75087

GALASSI TORI D 606 NASH ST ROCKWALL, TX 75087

DINGWELL MARGUERITE NASH & ADAM

605 PARKS AVE

ROCKWALL, TX 75087

WALLS JEFFREY V & NATALIE ANN 606 PARKS AVE ROCKWALL, TX 75087 SPERLING SANDY 607 E HEATH ST ROCKWALL, TX 75087 KINSEY TARI L AND DONALD H 607 NASH ST ROCKWALL, TX 75087

STARK ROBERT S & TINA J 607 SAINT MARY ST ROCKWALL, TX 75087 OGDEN BRANDON & LIDIA 608 NASH ST ROCKWALL, TX 75087 TORRES ROSIE 609 NASH ST ROCKWALL, TX 75087

RICHARD HARRIS AND JUDY HARRIS FAMILY TRUST RICHARD AND JUDY HARRIS- TRUSTEES 610 NASH ST ROCKWALL, TX 75087

CASTRO RENE & BETSY 700 WINDSONG LN ROCKWALL, TX 75032 BLAZEK ALVIN F & DOROTHY H 701 NASH ST ROCKWALL, TX 75087

CASTILLO AGAPITO & ESTELA 701 PARKS AVE ROCKWALL, TX 75087 TEMPLETON LORRAINE BIEGLER 702 NASH ST ROCKWALL, TX 75087 HENRY AMANDA A 702 PARKS AVE ROCKWALL, TX 75087

ELLISTON REBECCA S 703 NASH STREET ROCKWALL, TX 75087 HANSON BRANDON R 703 PARKS AVE ROCKWALL, TX 75087 FRASIER MICHAEL & MARY GRACE 704 JACKSON ST ROCKWALL, TX 75087

THOMAS TRACY 704 KERNODLE ST ROCKWALL, TX 75087 GRIFFIN PATTY JEAN CORNELIUS 704 NASH ST ROCKWALL, TX 75087 RUSHING BRIAN AND CHANEL KENTOPP 705 NASH ST ROCKWALL, TX 75087

ZYLKA PENNI R 706 JACKSON ST ROCKWALL, TX 75087 ARELLANO JESUS L & CYNTHIA A HERRERA 706 NASH ST ROCKWALL, TX 75087

PECINA JOE & LORETHIA ANN 706 PARKS AVE ROCKWALL, TX 75087

MCCLAIN LOUETTA 707 NASH ST ROCKWALL, TX 75087 BELANGER CORKY 707 PARKS AVE ROCKWALL, TX 75087 LASKY KRISTINE ELIZABETH 708 JACKSON ST ROCKWALL, TX 75087

SABRSULA MELISSA 708 NASH ST ROCKWALL, TX 75087 KOLWINSKA GERALDINE D 708 PARKS AVE ROCKWALL, TX 75087 BREWER SHERI RENEE 709 NASH ST ROCKWALL, TX 75087

BARRON ARMANDO 709 PARKS AVE ROCKWALL, TX 75087 STARK ROBERT C 710 AGAPE ST ROCKWALL, TX 75087 KING MISTY 710 NASH STREET ROCKWALL, TX 75087

NIXON ALBERT PALMER LINDA C **BEASLEY GEORGE** 711 PARKS AVE 714 PARKS AVE **801 AUSTIN ST** ROCKWALL, TX 75087 ROCKWALL, TX 75087 ROCKWALL, TX 75087 WIMPEE TYLER **COLUNGA MAXIMO & MARGARITA** STEGALL VENTURES LLC 801 E HEATH STREET 802 E HEATH ST 802 NASH ST ROCKWALL, TX 75087 ROCKWALL, TX 75087 ROCKWALL, TX 75087 **BROWN REBECCA AND THOMAS ESTATE OF SUSAN ELAINE BYRD DAVIS** SILVA MANUEL 803 AUSTIN ST 804 E HEATH ST 804 NASH ST ROCKWALL, TX 75087 ROCKWALL, TX 75087 ROCKWALL, TX 75087 **AUSTIN TRENTON C** HODGES PATRICK L **CASTRO RENE & BETSY** 806 AUSTIN ST 806 NASH ST 808 AUSTIN ST ROCKWALL, TX 75087 ROCKWALL, TX 75087 ROCKWALL, TX 75087 KINDRED ROBERT M JENNINGS AMANDA L MCCLAIN LOUETTA 809 AUSTIN ST 811 AUSTIN ST 8309 TURNBERRY ST ROCKWALL, TX 75087 ROCKWALL, TX 75087 ROWLETT, TX 75089 **ROCKWALL ASSEMBLY OF GOD** WARDELL JOHN P & JULIE C ABEAR HOMES LLC SERIES 3 C/O DAVID SPIEGEL 880 IVY LN 8916 MEADOW KNOLL 901 WILLIAMS ST ROCKWALL, TX 75087 DALLAS, TX 75243 ROCKWALL, TX 75087 KINDRED ROBERT M ABEAR HOMES LLC SERIES 3 **BELANGER CORKY** 908 N FANNIN ST P.O. BOX 261638 921 N ALAMO RD ROCKWALL, TX 75087 ROCKWALL, TX 75087 PLANO, TX 75026

GRIFFIN PATTY JEAN CORNELIUS

PO BOX 511

FATE, TX 75087

ROCKWALL ASSEMBLY OF GOD

C/O DAVID SPIEGEL

PO BOX 33

ROCKWALL, TX 75087

AWAJA PROPERTIES LLC

PO BOX 811

ROYSE CITY, TX 75189

Property Owner and/or Resident of the City of Rockwall:

You are hereby notified that the City of Rockwall Planning and Zoning Commission and City Council will consider the following application:

Case No. Z2021-009: Specific Use Permit for Residential Infill

Hold a public hearing to discuss and consider a request by Michael Morgan on behalf of the owner Gary Scott Barron for the approval of a Specific Use Permit (SUP) for Residential Infill in an Established Subdivision for the purpose of constructing a single-family home on a 0.16-acre parcel of land identified as Lot 9, Block D, Foree Addition, City of Rockwall, Rockwall County, Texas, zoned Single-Family 7 (SF-7) District, addressed as 704 Parks Avenue, and take any action necessary.

For the purpose of considering the effects of such a request, the Planning and Zoning Commission will hold a public hearing on <u>Tuesday, May 11, 2021 at 6:00 PM</u>, and the City Council will hold a public hearing on <u>Monday, May 17, 2021 at 6:00 PM</u>. These hearings will be held in the City Council Chambers at City Hall, 385 S. Goliad Street.

As an interested property owner, you are invited to attend these meetings. If you prefer to express your thoughts in writing please return the form to:

Henry Lee

Rockwall Planning and Zoning Dept. 385 S. Goliad Street Rockwall, TX 75087

You may also email your comments to the Planning Department at planning@rockwall.com. If you choose to email the Planning Department please include your name and address for identification purposes.

Your comments must be received by Monday, May 17, 2021 at 4:00 PM to ensure they are included in the information provided to the City Council.

Sincerely,

Ryan Miller, AICP

Director of Planning & Zoning





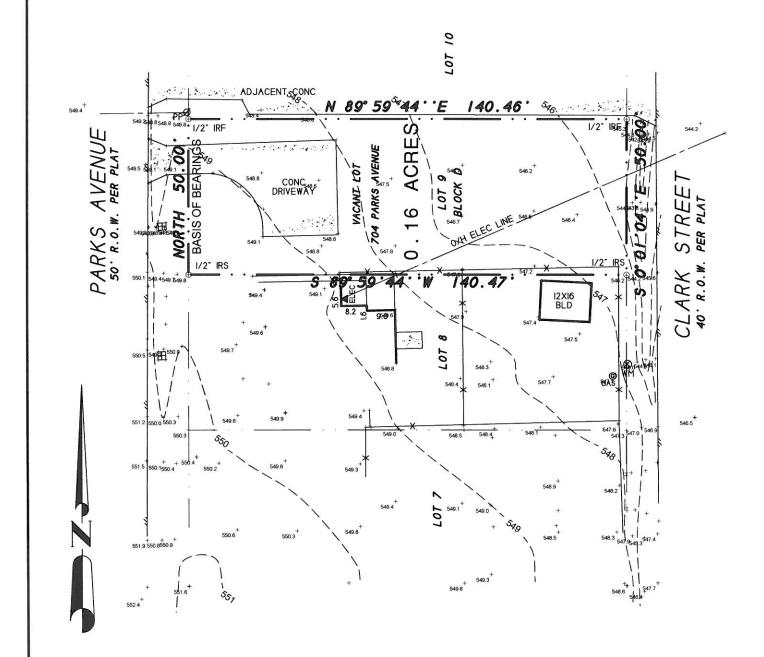
MORE INFORMATION ON THIS CASE CAN BE FOUND AT: https://sites.google.com/site/rockwallplanning/development/development-cases

- · - PLEASE RETURN THE BELOW FORM - · - · - · - · - · - · - · - · - · -
Case No. Z2021-009: Specific Use Permit for Residential Infill
Please place a check mark on the appropriate line below:
☐ I am in favor of the request for the reasons listed below.
☐ I am opposed to the request for the reasons listed below.
Name:
Address:

Tex. Loc. Gov. Code, Sec. 211.006 (d) If a proposed change to a regulation or boundary is protested in accordance with this subsection, the proposed change must receive, in order to take effect, the affirmative vote of at least three-fourths of all members of the governing body. The protest must be written and signed by the owners of at least 20 percent of either: (1) the area of the lots or land covered by the proposed change; or (2) the area of the lots or land immediately adjoining the area covered by the proposed change and extending 200 feet from that area.

PLEASE SEE LOCATION MAP OF SUBJECT PROPERTY ON THE BACK OF THIS NOTICE

PLAT OF SURVEY



SURVEY ACCEPTED BY:

DESCRIPTION

BEING Lot 9, Block D, Forees Addition, an Addition to the City of Rockwall, Rockwall County, Texas, according to the Map thereof recorded in Volume 12, Page 568, of the Map Records of Rockwall County,

- 1) According to F.E.M.A. Flood Insurance Rate Map. Community Panel No. 48397C0040 L dated Sept. 26, 2008, this property lies in Zone X. This property does not appear to lie within a 100-year flood plain.
- 2) BEARING SOURCE: RECORDED PLAT.
- 3) ALL 1/2" IRS ARE CAPPED WITH YELLOW PLASTIC CAPS "RPLS 5034."

SURVEYOR'S CERTIFICATE

I, Harold D. Fetty, III, Registered Professional Land Surveyor No. 5034, do hereby certify that the above plat of the property surveyed for Allegiance Title Company, Old Republic National Title Insurance Company, Inwood National Bank, John P. and Julie Ann C. Wardell at 704 Parks Avenue, Rockwall, Rockwall County, Texas, is the result of a careful collection of the best evidence available to me and my opinion is based on the facts as found at the time of survey. This survey meets the requirements of the Minimum Standards of Practice as approved and published by the Texas Board of Professional Land Surveying, effective September 1, 1992 and subsequent revisions, and the same was surveyed under my supervision on the ground this the 1st day of October, 2018.

Harold D. Fetty III, R.P.L.S. No. 5034

H.D. Fetty Land Surveyor, LLC Firm Registration no. 101509-00

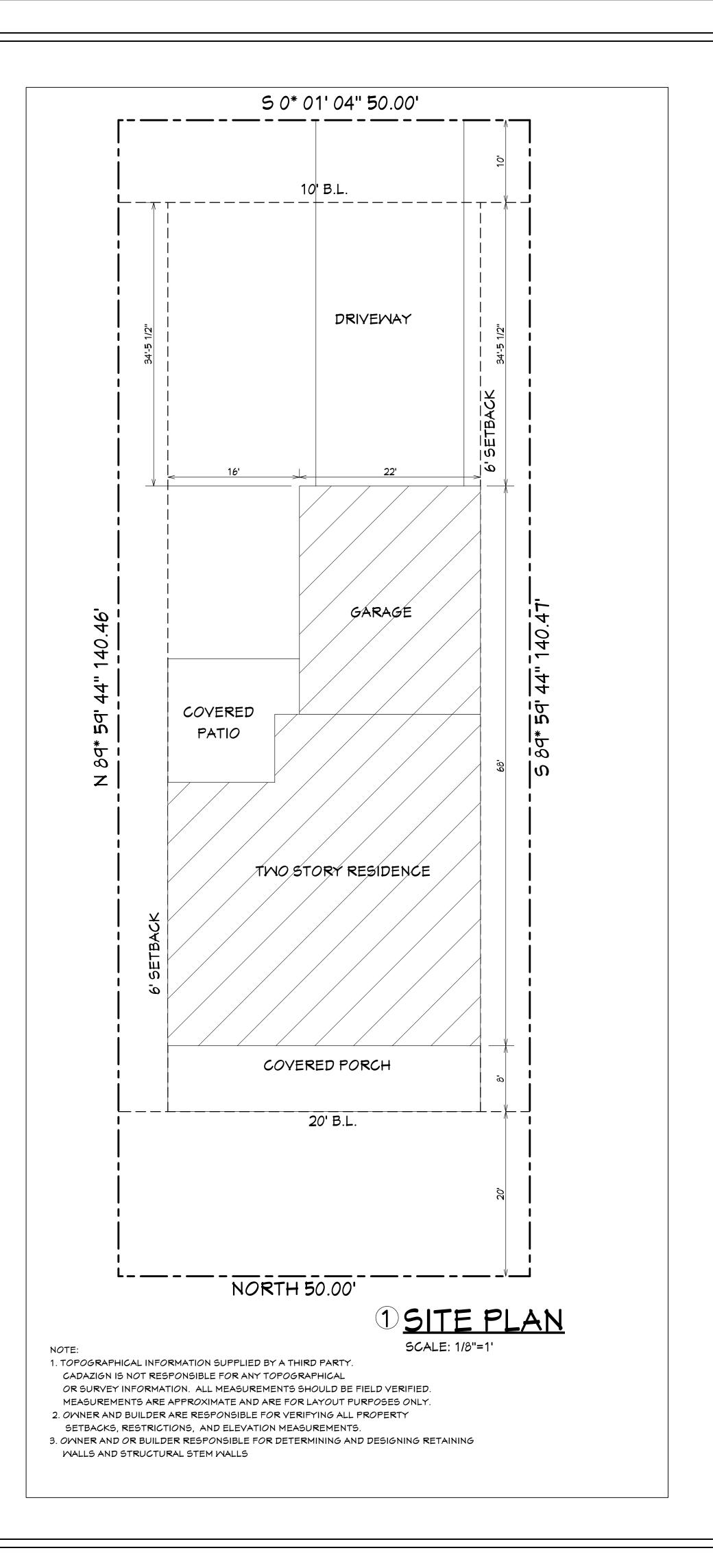
GAS METER PHONE

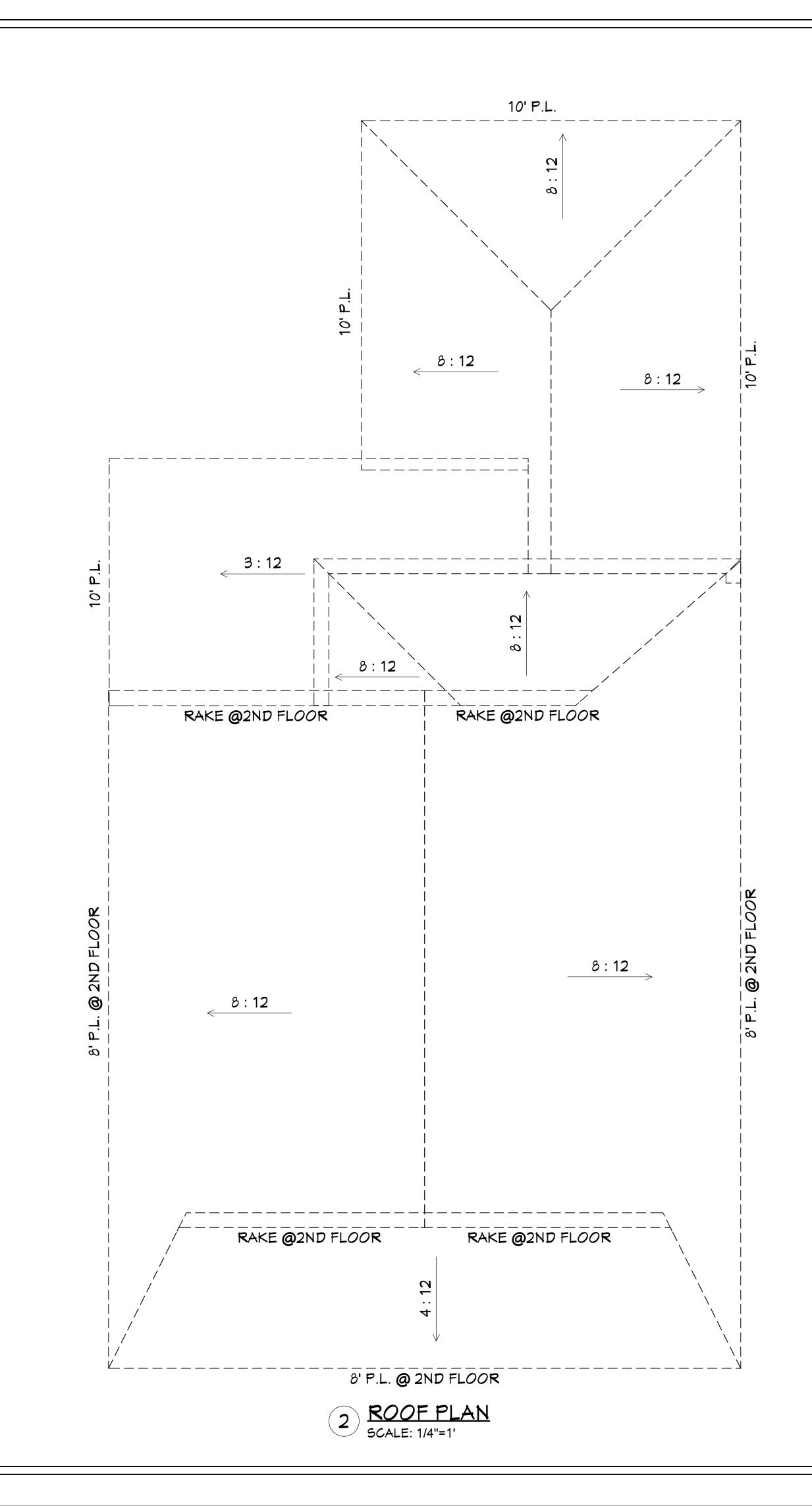
SURVEY DATE OCTOBER 1. 2018 SCALE 1 - 30 FILE# 20180297-9 CLIENT WARDELL GF# 1884847-10GH

6770 FM 1565 ROYSE CITY, TX 75189 972-635-2255 PHONE tracy@hdfetty.com

HAROLD D. FETTY III 5034

POFESS10





DRAWN BY:

DATE:

4/29/2021

SCALE:

SHEET:

AS SHOWN

A-2





2 REAR ELEVATION SCALE: 1/4"=1"

5 FOR: BARRON RESIDENCE SCOTT AND SHEVAWN BARRON 704 PARKS AVENUE ROCKWALL, TEXAS 15081

PLANS FOR:

TITLE: FRONT AND REAR ELEVATIONS

SHANNON NEWSOM MARK NEWSOM

ROYSE CITY, TEXAS 75189

469-338-9863

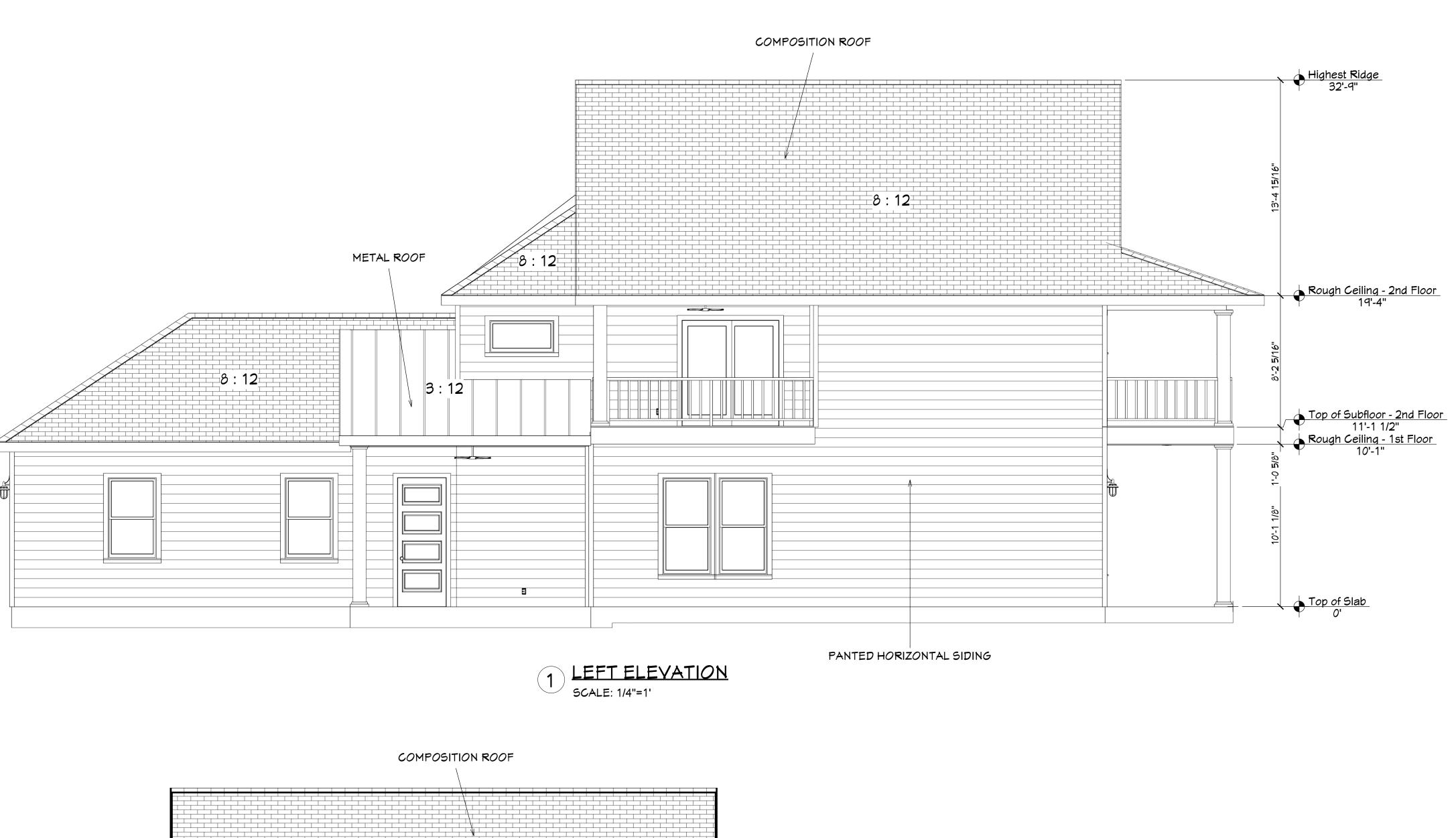
DATE:

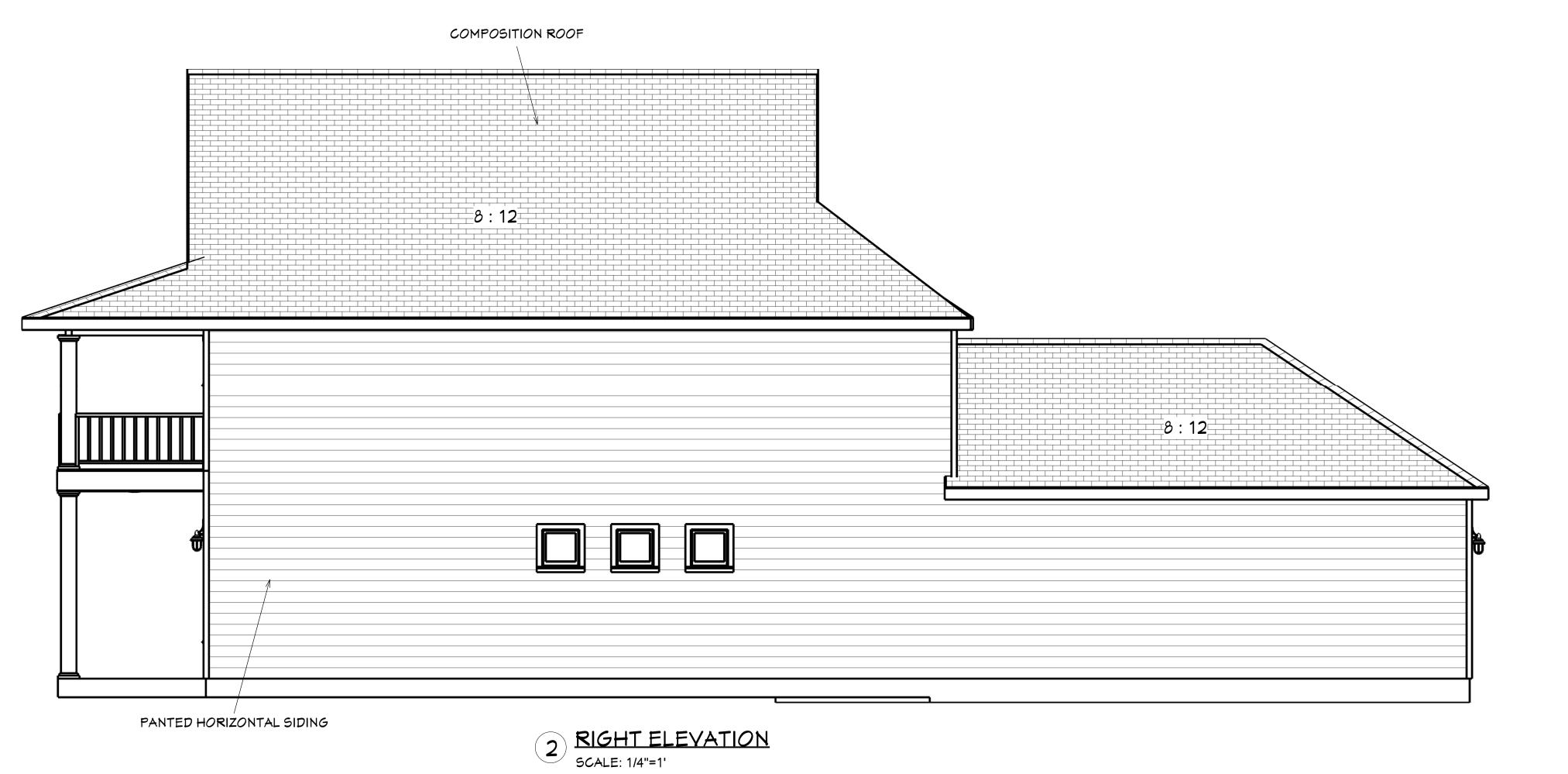
1/25/2021

SCALE:

SHEET:

A-3





A-4

SHEET:

BARRON RESIDENCE



PERSPECTIVE VIEW NTS

GENERAL NOTES:

- GENERAL NOTES:

 1. THESE DESIGN DOCUMENTS ARE INTENDED TO BE A REPRESENTATION OF THE DESIGN INTENT AND ARE SUPPLIED TO ILLUSTRATE THE GENERAL TYPE OF CONSTRUCTION DESIRED. THE DRAWINGS ARE INTENDED TO IMPLY A PREMIUM QUALITY OF WORKHAMSHIP THROUGHOUSE, ERRORS, OMISSIONS, AND ANY QUESTIONS REGARDING THE INTENT OF THE PLANS, SPECIFICATIONS, OR CONTRACTORS OR SUBCONTRACTORS SHALL BE REFERRED TO THE GENERAL CONTRACTOR FOR CLARINCATION.

 2. CONTRACTORS OR SUBCONTRACTORS SHALL VERIEY ALL DIMENSIONS OR CLEARANCES AND SHALL BE REFONSIBLE FOR THE VERIFICATION AND PREMITED TO INSURE COMPLIANCE PAINT LED TO THE CALARANCES AND SHALL BE REPONSIBLE FOR THE VERIFICATION AND PERTINENT CODES, DIMENSIONS OF ANY EXISTING CONDITIONS MUST BE VERIFIED AT THE JOB SITE AND ANY DISCREPANCIES REPORTED TO THE GENERAL CONTRACTORS OR SUBCONTRACTORS SHALL IMMEDIATELY WITH ANY PACET OF THE DRAWINGS, DECIDING INTENT, OR SCHEDULING

 4. CONTRACTORS OR SUBCONTRACTORS SHALL IMMEDIATELY WITH ANY FACET OF THE DRAWINGS, DOCUMENTS, DESIGN INTENT, OR SCHEDULING

 5. ALL WORK AND MATERIAL LISTED OR IMPLIED IN THESE DRAWINGS SHALL BE SUPPLIED AND INSTALLED BY THE CONTRACTORS OR SUBCONTRACTORS RESPONSIBLE. ANY YORK ADVERSELY AFFECTING ANOTHER TRADE SHALL BE IMMEDIATELY BROUGHT TO THE ATTENTION TO THE CENERAL CONTRACTOR. SHALL DISPOSE OF CONSTRUCTION DEBRIS IN A TIMELY MANNER IN THE DUMPISTER PROVIDED BY THE GENERAL CONTRACTOR. EVER REFORM SHALL BE SUPPLIED AND HON AND THE MATERIAL SHALL BE IMMEDIATELY BROUGHT TO THE ATTENTION TO THE CENERAL CONTRACTOR. EVER REFORM SHALL BE SUPPLIED AND INSTALLED BY THE DUMPISTER PROVIDED BY THE GENERAL CONTRACTOR. EVER REFORM SHALL BE PORTED BY THE PARTY REPORTSIBLE.

 1. CONTRACTORS OR SUBCONTRACTORS. COURSENING SHALL BE PORTED BY THE PARTY REPORTSIBLE.

 1. CONTRACTORS OR SUBCONTRACTORS. SHALL DISPOSE OF AND THE PARTY RESPONSIBLE.

 1. CONTRACTORS OR SUBCONTRACTORS. OR SUBCONTRACTORS WILL BE RESPONSIBLE FOR REPARRIMG ANY DAMAGE RESULTING FROM THEIR CONSTRUCTION. ONTRACTORS OR SUBCONTRACTORS WILL BE REPORTSIBLE PORTION FINI

- SURPACES.

 4. SAFETY RESTI CONTRACTORS OR SUBCONTRACTORS SHALL FURNISH ANY EQUIPMENT OR SUPPLIES NECESSARY TO PERFORM THEIR WORK IN A MANNER THAT SHALL MEET OR EXCEED OSHA REQUIREMENTS.

 10. CONTRACTORS OR SUBCONTRACTORS SHALL PROVIDE ANY TEMPORARY BARRIERS, LIGHTING, COVERINGS, FIRE PROTECTION, AND ANY OTHER EQUIPMENT OF PROTECT THE SAFETY OF ALL PERSONS AND PROPERTY THROUGHOUT THE ENTIRE PERSOD OF THEIR PORTION OF THE CONSTRUCTION CONTRACT FOR ANY AREA PERTINENT TO THE SUBCONTRACTORS SEALC DORDINATE WITH THE GENERAL CONTRACTOR FOR ANY SOUPMENT, PROTECTION, ETC., THAT MUST REMAIN IN FLACE AFTER COMPLETION OF THE SUBCONTRACTOR FOR ANY SOUPMENT, PROTECTION, ETC., THAT MUST REMAIN IN FLACE AFTER COMPLETION OF THE SUBCONTRACTOR FOR ANY SOUPMENT, PROTECTION, ETC., THAT MUST

BUILDING CODE ANALYSIS:

ALL CONSTRUCTION SHALL BE IN ACCORDANCE MITH ALL
APPLICABLE LOCAL, COUNTY, STATE OR FEDERAL LAM
AND APPLICABLE CONSTRUCTION CODES AS CURRENT
RECOGNIZED BY THE CITY OF ROCKMALL, ROCKMALL COUNTY, TEXAS.

CONTRACTOR NOTES:

- 1. ALL EXTERIOR PAULS SHALL BE 2.44

 2. ALL INTERIOR PAULS SHALL BE 2.44

 2. ALL INTERIOR PAULS SHALL BE 2.44 U.O.

 3. ALL PINISHED PAULS SHALL BE 7.42 U.O.

 3. ALL PINISHED PAULS SHALL BE FIELD VERIFIED PRIOR TO ANY CUSTOM CABINETRY.

 4. ALL DIMENSIONS TO BE VERIFIED AT JORSITE.

 5. SLIGHT ADJUSTMENT IN WAIL LOCATIONS UP TO 1.5 SHALL BE MADE IN ORDER TO GET FLUSHING IN WAILS, SO LONG AS IT DOES NOT AFFECT THE FUNCTION OF FLOOR OR ROOF TRUSSES. THIS DOES NOT RELIEVE THE PLUMBER OF LIABILITY IN NOT DOES.

 6. UNDER NO CIRCUMSTRACES SHALL ANY DIMENSIONS BE SCALED PROM THESE PRANNINGS. ANY CRITICAL DIMENSIONS BOT GIVEN SHALL BE BROUGHT TO THE ATTENTION OF THE BULL DER PRIOR TO CONSTRUCTION.

 1. DOOR AND WINDOWN ROUSE OF DEPRINS SHALL BE SULCH TLAT OUTSIDE FLOORS OF
- ATTENTION OF THE BUILDER PRIOR TO CONSTRUCTION.

 1 DOOR AND INTRODOY ROUGH OFFININGS SHALL BE SUCH THAT OUTSIDE EDGES OF ADJACENT DOOR, WINDOW, AND TRANSON TRIM IS ALIGNED U.M.O.

 5 NINDOW SLESS OFFEN ARE APPROXIMATE UNIT SUEES. YERIPY ACTUAL SIZES AND ROUGH OPENINGS WITH MANUFACTURER.

 1 FRAME ALL DOORS 5 FROM CORNERS WHERE POSSIBLE.

Layout Page Table				
Label	Title	Description	Comments	
A-1	COVER SHEET			
A-1 A-2 A-3	SITE PLAN / ROOF PLAN			
A-3	FRONT AND REAR ELEVATIONS			
A-4 A-5 A-6 A-7	LEFT AND RIGHT ELEVATIONS	Annual Scale Company		
A-5	FLOOR PLAN W DIMENSIONS			
A-6	DOOR & WINDOW SCHEDULE			
A-7	ELECTRICAL PLAN			

BARRON RESIDENCE SCOTT AND SHEVANN BARRON 104 PARKS AVENUE ROCKWALL, TEXAS 15081

PLANS

SHEET OVER

ON NEWSOM MARK NEWSOM

ADAZIGN

SE CITY, TEXAS 15189

469-338-9863

DRAWN BY:

DATE: 1/25/2021

SCALE: AS SHOWN

SHEET:

A-1

Adjacent Housing Attributes

Address	Housing Type	Year Built	House SF	Accessory Building SF	Exterior Materials
601 Parks Avenue	Single-Family Home	1929	2,264	N/A	Brick
602 Parks Avenue	Single-Family Home	1940	2,192	360	Siding
604 Parks Avenue	Single-Family Home	1955	1,873	480	Brick
605 Parks Avenue	Single-Family Home	1948	1,759	400	Siding
606 Parks Avenue	Single-Family Home	1990	1,468	100	Siding
610 Parks Avenue	Single-Family Home	2020	2,727	N/A	Siding
701 Parks Avenue	Single-Family Home	1980	1,269	240	Brick
702 Parks Avenue	Single-Family Home	2020	3,636	N/A	Siding
703 Parks Avenue	Single-Family Home	1990	960	240	Siding
704 Parks Avenue	RCAD Indicates Vacant		Subject P	roperty	
706 Parks Avenue	Single-Family Home	1981	1,087	100	Brick
707 Parks Avenue	Single-Family Home	1995	946	255	Siding
708 Parks Avenue	Single-Family Home	1985	1,361	120	Brick
709 Parks Avenue	Single-Family Home	1992	1,081	160	Siding
711 Parks Avenue	Single-Family Home	1975	1,164	100	Siding
712 Parks Avenue	Single-Family Home	1961	1,120	N/A	Brick
714 Parks Avenue	Single-Family Home	1981	1,361	N/A	Brick
	Averages:	1978	1,642	240	



601 Parks Avenue



602 Parks Avenue



604 Parks Avenue



605 Parks Avenue



606 Parks Avenue



610 Parks Avenue



701 Parks Avenue



702 Parks Avenue



703 Parks Avenue





707 Parks Avenue



708 Parks Avenue



709 Parks Avenue



711 Parks Avenue



712 Parks Avenue



714 Parks Avenue

CITY OF ROCKWALL

ORDINANCE NO. 21-XX

SPECIFIC USE PERMIT NO. S-2XX

AN ORDINANCE OF THE CITY COUNCIL OF THE CITY OF ROCKWALL, TEXAS, **AMENDING** THE UNIFIED DEVELOPMENT CODE (UDC) [ORDINANCE NO. 20-02] OF THE CITY OF ROCKWALL, ROCKWALL COUNTY, TEXAS, AS PREVIOUSLY AMENDED, SO AS TO GRANT A SPECIFIC USE PERMIT (SUP) FOR RESIDENTIAL INFILL AN **ESTABLISHED** SUBDIVISION TO ALLOW THE CONSTRUCTION OF A SINGLE-FAMILY HOME ON A 0.16-ACRE PARCEL OF LAND, IDENTIFIED AS LOT 9, BLOCK D, FOREE ADDITION, CITY OF ROCKWALL, ROCKWALL COUNTY, TEXAS, AND MORE SPECIFICALLY DESCRIBED AND DEPICTED IN EXHIBIT 'A' OF THIS ORDINANCE; PROVIDING FOR SPECIAL CONDITIONS: PROVIDING FOR A PENALTY OF FINE NOT TO EXCEED THE SUM OF TWO THOUSAND DOLLARS (\$2,000.00) FOR EACH OFFENSE; PROVIDING FOR A SEVERABILITY CLAUSE; PROVIDING FOR A REPEALER CLAUSE: PROVIDING FOR AN EFFECTIVE DATE.

WHEREAS, the City has received a request from Michael Morgan for the approval of a Specific Use Permit (SUP) for *Residential Infill in an Established Subdivision* to allow the construction of a single-family home on a 0.16-acre parcel of land being described as Lot 9, Block D, Foree Addition, City of Rockwall, Rockwall County, Texas, zoned Single-Family 7 (SF-7) District, addressed as 704 Parks Avenue, and being more specifically described and depicted in *Exhibit 'A'* of this ordinance, which herein after shall be referred to as the *Subject Property* and incorporated by reference herein; and

WHEREAS, the Planning and Zoning Commission of the City of Rockwall and the governing body of the City of Rockwall, in compliance with the laws of the State of Texas and the ordinances of the City of Rockwall, have given the requisite notices by publication and otherwise, and have held public hearings and afforded a full and fair hearing to all property owners generally, and to all persons interested in and situated in the affected area and in the vicinity thereof, the governing body in the exercise of its legislative discretion has concluded that the Unified Development Code (UDC) [Ordinance No. 20-02] of the City of Rockwall should be amended as follows:

NOW, THEREFORE, BE IT ORDAINED by the City Council of the City of Rockwall, Texas;

SECTION 1. That the Unified Development Code (UDC) [*Ordinance No. 20-02*] of the City of Rockwall, as heretofore amended, be and the same is hereby amended so as to grant a Specific Use Permit (SUP) for *Residential Infill in an Established Subdivision* to allow for the construction of a single-family home in an established subdivision in accordance with Article 04, *Permissible Uses*, the Unified Development Code (UDC) [*Ordinance No. 20-02*] on the *Subject Property*; and,

SECTION 2. That the Specific Use Permit (SUP) shall be subject to the requirements set forth in Subsection 03.01, *General Residential District Standards*, and Subsection 03.09, *Single-Family 7 (SF-7) District*, of Article 05, *District Development Standards*, of the Unified Development Code (UDC) [Ordinance No. 20-02] -- as heretofore amended and may be amended in the future -- and

with the following conditions:

2.1 OPERATIONAL CONDITIONS

The following conditions pertain to the construction of a single-family home on the *Subject Property* and conformance to these operational conditions are required:

- 1) The development of the *Subject Property* shall generally conform to the <u>Residential Plot Plan</u> as depicted in *Exhibit 'B'* of this ordinance.
- 2) The construction of a single-family home on the *Subject Property* shall generally conform to the *Building Elevations* depicted in *Exhibit 'C'* of this ordinance.
- 3) Once construction of the single-family home has been completed, inspected, and accepted by the City of Rockwall, this Specific Use Permit (SUP) shall expire, and no further action by the property owner shall be required.

2.2 COMPLIANCE

Approval of this ordinance in accordance with Subsection 02.02, *Specific Use Permits (SUP)* of Article 11, *Development Applications and Review Procedures*, of the Unified Development Code (UDC) will require the *Subject Property* to comply with the following:

- 1) Upon obtaining a *Building Permit*, should the contractor operating under the guidelines of this ordinance fail to meet the minimum operational requirements set forth herein and outlined in the Unified Development Code (UDC), the City may (*after proper notice*) initiate proceedings to revoke the Specific Use Permit (SUP) in accordance with Subsection 02.02(F), *Revocation*, of Article 11, *Development Applications and Revision Procedures*, of the Unified Development Code (UDC) [*Ordinance No. 20-02*].
- **SECTION 3.** That the official zoning map of the City be corrected to reflect the changes in zoning described herein.
- **SECTION 4.** That all ordinances of the City of Rockwall in conflict with the provisions of this ordinance be, and the same are hereby repealed to the extent of that conflict.
- **SECTION 5.** Any person, firm, or corporation violating any of the provisions of this ordinance shall be deemed guilty of a misdemeanor and upon conviction shall be punished by a penalty of fine not to exceed the sum of *TWO THOUSAND DOLLARS* (\$2,000.00) for each offence and each and every day such offense shall continue shall be deemed to constitute a separate offense.
- **SECTION 6.** If any section or provision of this ordinance or the application of that section or provision to any person, firm, corporation, situation or circumstance is for any reason judged invalid, the adjudication shall not affect any other section or provision of this ordinance or the application of any other section or provision to any other person, firm, corporation, situation or circumstance, and the City Council declares that it would have adopted the valid portions and applications of the ordinance without the invalid parts and to this end the provisions of this ordinance shall remain in full force and effect.

Page | 2

SECTION 7. That this ordinance shall take effect immediately from and after its passage.

PASSED AND APPROVED BY THE CITY COUNCIL OF THE CITY OF ROCKWALL, TEXAS, THIS THE 7^{TH} DAY OF JUNE, 2021.

	Kevin Fowler, <i>Mayor</i>
ATTEST:	
ATTEST.	
Kristy Cole, City Secretary	
APPROVED AS TO FORM:	
	
Frank J. Garza, City Attorney	

1st Reading: <u>May 17, 2021</u>

2nd Reading: June 7, 2021

Exhibit 'A' Location Map and Survey

<u>Address:</u> 704 Parks Avenue <u>Legal Description:</u> Lot 9, Block D, Foree Addition



Exhibit 'B': Residential Plot Plan 5 0* 01' 04" 50.00'

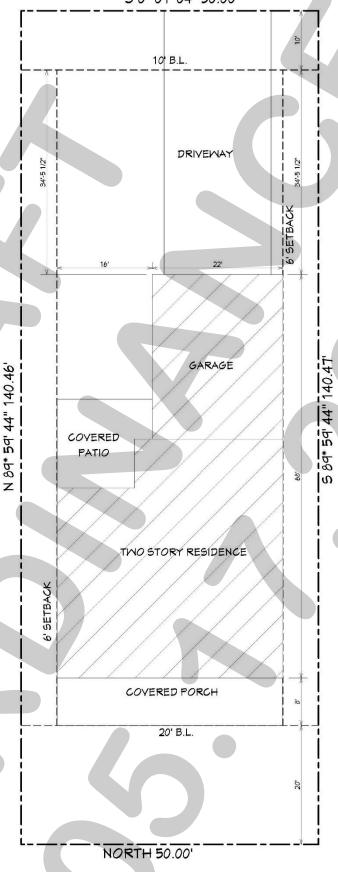
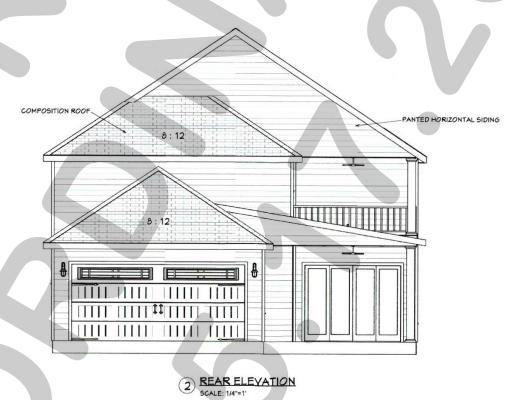
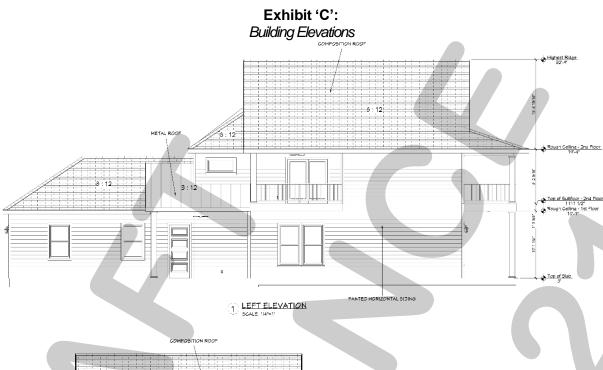
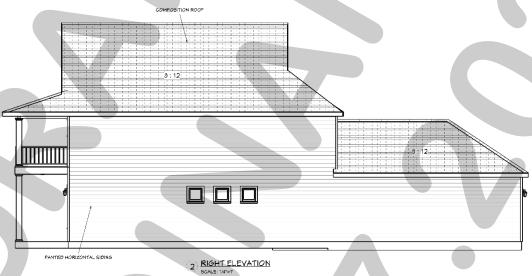


Exhibit 'C':
Building Elevations











MEMORANDUM

TO: Mary Smith, Interim City Manager

CC: Honorable Mayor and City Council

FROM: Ryan Miller, Director of Planning and Zoning

DATE: May 17, 2021

SUBJECT: Z2021-010; SPECIFIC USE PERMIT FOR AN ACCESSORY BUILDING AT

1748 LAKE BREEZE DRIVE

Attachments

Case Memo

Development Application

Location Map

HOA Notification Map

Neighborhood Notification Email

Property Owner Notification Map

Property Owner Notification List

Property Owner Notifications

Site Plan

Building Elevations

Applicants Photos

Approved Building Permit

Pictures and Measurements from the Building Inspections Department

Approved SUP Ordinance (S-231)

City Council Packet from August 17, 2020

Planning and Zoning Commission Meeting Minutes from August 11, 2020

City Council Minutes from August 17, 2020

City Council Minutes from September 8, 2020

Draft Ordinance

Summary/Background Information

Hold a public hearing to discuss and consider a request by Mark Klecha for the approval of an ordinance for a *Specific Use Permit (SUP)* superseding *Ordinance No. 20-34* and allowing an accessory building that does not conform to *S-231* [*Ordinance No. 20-34*] on a 0.2297-acre parcel of land identified as Lot 6, Block O, Hillcrest Shores Addition, City of Rockwall, Rockwall County, Texas, zoned Planned Development District 11 (PD-11) for Single-Family 10 (SF-10) District land uses, addressed as 1748 Lake Breeze Drive, and take any action necessary (1st Reading).

Action Needed

The City Council is being asked to approve, approve with condition, deny the proposed Specific Use Permit (SUP). The City Council also has the ability to deny and direct staff to revoke S-231.



385 S. GOLIAD STREET • ROCKWALL, TX 75087 PHONE: (972) 771-7745 • EMAIL: PLANNING@ROCKWALL.COM

TO: Mayor and City Council

DATE: May 17, 2021
APPLICANT: Mark Klecha

CASE NUMBER: Z2021-010; Specific Use Permit for an Accessory Building at 1748 Lake Breeze Drive

SUMMARY

Hold a public hearing to discuss and consider a request by Mark Klecha for the approval of a <u>Specific Use Permit (SUP)</u> superseding *Ordinance No. 20-34* and allowing an accessory building that does not conform to *S-231* [*Ordinance No. 20-34*] on a 0.2297-acre parcel of land identified as Lot 6, Block O, Hillcrest Shores Addition, City of Rockwall, Rockwall County, Texas, zoned Planned Development District 11 (PD-11) for Single-Family 10 (SF-10) District land uses, addressed as 1748 Lake Breeze Drive, and take any action necessary.

BACKGROUND

The subject property was originally annexed into the City of Rockwall on February 6, 1961 by *Ordinance No. 61-02*. According to the City's historic zoning maps the subject property was zoned Multi-Family 1 (MF-1) District as of January 3, 1972. By May 16, 1983, this designation had changed to Planned Development District 11 (PD-11) [*Ordinance No. 80-13*] for Single-Family 2 (SF-2) District land uses. On June 7, 1993, *Ordinance No. 93-11* changed the designation of the subject property within Planned Development District 11 (PD-11) to an area designated for Single-Family 10 (SF-10) District land uses [*Case No. PZ1993-020-01*]. The subject property was platted as Lot 6, Block O, Hillcrest Shores Addition on August 12, 1993 by *Case No. PZ1993-030-01*. According to the Rockwall Central Appraisal District (RCAD), situated on the subject property is a 2,649 SF single-family home that was constructed in 1995.

On July 16, 2020, the applicant -- *Mark Klecha* -- submitted an application requesting a Specific Use Permit (SUP) [Case No. Z2020-030] for an accessory building that was to exceed the maximum permissible size for an accessory structure. This application was required by the Building Inspections Department after the applicant began constructing a fence, concrete slab and retaining wall without receiving the proper building permits. Staff should note that the applicant did request the building permits [i.e. BLD2020-0824, BLD2020-0951, BLD2020-0952, and RES2020-1870], but commenced construction prior to being issued the approved building permits. The proposed accessory building was approved by the City Council on September 8, 2020 [i.e. Ordinance No. 20-34, SUP No. S-231] and allowed the construction of an accessory building that exceeded the maximum permissible size by 215 SF. As part of this approval, the applicant agreed to adhere to the following operational conditions, which were approved by the City Council and incorporated into the Specific Use Permit (SUP) ordinance: [1] the accessory building was to conform to the conceptual building elevations, [2] the accessory building was to be a maximum size of 360 SF, and [3] the applicant would only be permitted to have one (1) accessory building on the property. In addition, the applicant also agreed to: [1] remove existing accessory structure on the subject property, and [2] provide a letter from a structure engineer certifying that the recently built retaining wall was built to hold the weight of the accessory building, and that the retaining wall posed no structural risk to the existing three (3) foot retaining wall on the adjacent property. Staff should note that Mr. Klecha did remove the accessory building and provide the requested engineers letter.

Following the approval of the Specific Use Permit (SUP), the applicant was issued a building permit [i.e. Permit No. RES2020-1870] on October 26, 2020. The approved building permit (provided in the attached packet) specifically stated the applicable construction codes required to build the accessory building, minimum separation from other structures, maximum height for accessory buildings, and the minimum setbacks required for the construction of the accessory building. Additionally, the building permit included a statement that stated that the "... building is to be built per approved plans from the Planning & Zoning Commission & City Council ... ", and included a copy of the approved site plan and building elevations for reference. These were the same plans that were provided by Mr. Klecha, and that were incorporated into the Specific Use Permit (SUP)



385 S. GOLIAD STREET • ROCKWALL, TX 75087 PHONE: (972) 771-7745 • EMAIL: PLANNING@ROCKWALL.COM

TO: Mayor and City Council

DATE: May 17, 2021
APPLICANT: Mark Klecha

CASE NUMBER: Z2021-010; Specific Use Permit for an Accessory Building at 1748 Lake Breeze Drive

SUMMARY

Hold a public hearing to discuss and consider a request by Mark Klecha for the approval of a <u>Specific Use Permit (SUP)</u> superseding *Ordinance No. 20-34* and allowing an accessory building that does not conform to *S-231* [*Ordinance No. 20-34*] on a 0.2297-acre parcel of land identified as Lot 6, Block O, Hillcrest Shores Addition, City of Rockwall, Rockwall County, Texas, zoned Planned Development District 11 (PD-11) for Single-Family 10 (SF-10) District land uses, addressed as 1748 Lake Breeze Drive, and take any action necessary.

BACKGROUND

The subject property was originally annexed into the City of Rockwall on February 6, 1961 by *Ordinance No. 61-02*. According to the City's historic zoning maps the subject property was zoned Multi-Family 1 (MF-1) District as of January 3, 1972. By May 16, 1983, this designation had changed to Planned Development District 11 (PD-11) [*Ordinance No. 80-13*] for Single-Family 2 (SF-2) District land uses. On June 7, 1993, *Ordinance No. 93-11* changed the designation of the subject property within Planned Development District 11 (PD-11) to an area designated for Single-Family 10 (SF-10) District land uses [*Case No. PZ1993-020-01*]. The subject property was platted as Lot 6, Block O, Hillcrest Shores Addition on August 12, 1993 by *Case No. PZ1993-030-01*. According to the Rockwall Central Appraisal District (RCAD), situated on the subject property is a 2,649 SF single-family home that was constructed in 1995.

On July 16, 2020, the applicant -- *Mark Klecha* -- submitted an application requesting a Specific Use Permit (SUP) [Case No. Z2020-030] for an accessory building that was to exceed the maximum permissible size for an accessory structure. This application was required by the Building Inspections Department after the applicant began constructing a fence, concrete slab and retaining wall without receiving the proper building permits. Staff should note that the applicant did request the building permits [i.e. BLD2020-0824, BLD2020-0951, BLD2020-0952, and RES2020-1870], but commenced construction prior to being issued the approved building permits. The proposed accessory building was approved by the City Council on September 8, 2020 [i.e. Ordinance No. 20-34, SUP No. S-231] and allowed the construction of an accessory building that exceeded the maximum permissible size by 215 SF. As part of this approval, the applicant agreed to adhere to the following operational conditions, which were approved by the City Council and incorporated into the Specific Use Permit (SUP) ordinance: [1] the accessory building was to conform to the conceptual building elevations, [2] the accessory building was to be a maximum size of 360 SF, and [3] the applicant would only be permitted to have one (1) accessory building on the property. In addition, the applicant also agreed to: [1] remove existing accessory structure on the subject property, and [2] provide a letter from a structure engineer certifying that the recently built retaining wall was built to hold the weight of the accessory building, and that the retaining wall posed no structural risk to the existing three (3) foot retaining wall on the adjacent property. Staff should note that Mr. Klecha did remove the accessory building and provide the requested engineers letter.

Following the approval of the Specific Use Permit (SUP), the applicant was issued a building permit [i.e. Permit No. RES2020-1870] on October 26, 2020. The approved building permit (provided in the attached packet) specifically stated the applicable construction codes required to build the accessory building, minimum separation from other structures, maximum height for accessory buildings, and the minimum setbacks required for the construction of the accessory building. Additionally, the building permit included a statement that stated that the "... building is to be built per approved plans from the Planning & Zoning Commission & City Council ... ", and included a copy of the approved site plan and building elevations for reference. These were the same plans that were provided by Mr. Klecha, and that were incorporated into the Specific Use Permit (SUP)

ordinance [i.e. Ordinance No. 20-34]. A copy of the approved ordinance was also sent to Mr. Klecha with the approval letter from the Specific Use Permit (SUP) case.

Upon inspection of the accessory building by Building Inspection Department, it was noted that the accessory building was not built in compliance with the approved building permit or Specific Use Permit (SUP) ordinance. Specifically, the building inspector noted that the accessory building exceeded the maximum height requirements of 15-feet, a second floor had been incorporated into the structure increasing the square footage of the building, and the building elevations were different from the approved building elevations. In addition, Mr. Klecha had constructed a temporary accessory building on the east side of the property attached to the primary structure. Based on these improvements, the Building Inspector issued Mr. Klecha a *Stop Work Order*, referred him back to the Planning Department, and instructed him to file an application to amend his Specific Use Permit (SUP). Mr. Klecha was also told that he would have to remove the unpermitted accessory building on the east side of the subject property, which was completed prior to the Planning and Zoning Commission Work Session meeting on April 27, 2020.

PURPOSE

The property owner and applicant -- Mark Klecha -- is requesting the approval of a Specific Use Permit (SUP) that would [1] supersede Ordinance No. 20-34 [i.e. SUP No. S-231] and [2] allow a two (2) story accessory building that exceeds the maximum permissible height and square footage stipulated by Subsection 07.04, Accessory Structure Development Standards, of Article 05, District Development Standards, of the Unified Development Code (UDC).

ADJACENT LAND USES AND ACCESS

The subject property is addressed as 1748 Lake Breeze Drive. The land uses adjacent to the subject property are as follows:

- North: Directly north of the subject property is an alleyway followed by the remainder of the Hillcrest Shores Subdivision, which consists of 67 single-family residential homes on 22.17-acres. Beyond this is Bayhill Drive, which is identified as a R2 (i.e. residential, two [2] lane, roadway) on the City's Master Thoroughfare Plan contained in the OURHometown 2040 Vision Comprehensive Plan. North of this roadway is the Hillcrest Shores, Phase 2 Subdivision, which consists of 113 single-family residential homes on 53.24-acres. All of these properties are zoned Planned Development District 11 (PD-11) for Single-Family 10 (SF-10) District land uses.
- South: Directly south of the subject property is Lake Breeze Drive, which is identified as a R2 (i.e. residential, two [2] lane, roadway) on the City's Master Thoroughfare Plan contained in the OURHometown Vision 2040 Comprehensive Plan. Beyond this is the remainder of the Hillcrest Shores Subdivision. South of this is the Northshore, Phase 2B Subdivision, which consists of 76 single-family residential homes on 25.04-acres. This subdivision is zoned Single-Family 10 (SF-10) District.
- <u>East</u>: Directly east of the subject property is the remainder of the Hillcrest Shores Subdivision followed by N. Lakeshore Drive, which is identified as a M4D (*i.e. major collector, four [4] lane, divided roadway*) on the City's Master Thoroughfare Plan contained in the OURHometown Vision 2040 Comprehensive Plan. This area is zoned Planned Development District 11 (PD-11) for Single Family 10 (SF-10) District land uses. Beyond this is the Preserve, Phase 2 Subdivision, which consists of 82 single-family residential lots on 33.02-acres. This property is zoned Planned Development District 41 (PD-41) for Single-Family 10 (SF-10) District land uses.
- <u>West</u>: Directly west of the subject property is the remainder of the Hillcrest Shores Subdivision, which is zoned Planned Development District 11 (PD-11) for Single-Family 10 (SF-10) District. Beyond this is the *Lake Ray Hubbard Takeline* followed by the corporate limits of the City of Rockwall. Beyond this is Lake Ray Hubbard.

CHARACTERISTICS OF THE REQUEST

The applicant has submitted an application, letter, and updated drawings requesting to permit an existing 570 SF (i.e. 330 SF first floor and 240 SF second floor) accessory building. Per the drawings provided by the applicant (and the pictures taken by the Building Inspections Department) the accessory building has a pitched/shed roof, and stands a total of 16-feet, 6-inches in height. The exterior of the accessory building is clad in a composite siding (i.e. smart siding), and the roof is constructed with

a composite shingle similar to that of the primary structure. The proposed building is situated on the side of the property, adjacent to the western property line, behind an existing eight (8) foot board-on-board wood fence.

CONFORMANCE WITH THE CITY'S CODES

According to Subsection 07.04, Accessory Structure Development Standards, of Article 05, District Development Standards, of the Unified Development Code (UDC), the Single-Family 10 (SF-10) District allows a total of two (2) accessory buildings each being 144 SF in size or one (1) accessory building at 144 SF in size and one (1) detached garage at 625 SF in size. In addition, accessory buildings are limited to a maximum height of 15-feet and a minimum setback of three (3) feet from the rear property line and six (6) feet from the side property line. In addition, accessory buildings are required to have a minimum of six (6) feet of separation from any other primary or accessory structure. This section of the code goes on to state, "(a)ccessory buildings and structures shall be architecturally compatible with the primary structure, and be situated behind the front façade of the primary structure ... [and] (a)ccessory buildings and structures not meeting the size requirements stipulated by this section shall require a Specific Use Permit (SUP)."

STAFF ANALYSIS

In this case, the applicant's request does not conform to the Specific Use Permit [i.e. Ordinance No. 20-34, SUP No. S-231] that was approved by the City Council on September 8, 2020, nor the building permit [i.e. Permit No. RES2020-1870] that was issued to Mr. Klecha. The applicant has exceeded the maximum height for an accessory structure by one (1)-foot, six (6)inches (i.e. 16'6" Overall Height), has increased the allowable square footage by 210 SF (i.e. Total Square Footage = 570 SF), and has added a second floor to the accessory structure. It should be noted that according to Subsection 07.04(9), Accessory Structure Development Standards, of Article 05. District Development Standards, of the Unified Development Code (UDC), "(t)wo (2) story accessory buildings or structures shall be prohibited." Approval of this request would effectively revoke Ordinance No. 20-34 [i.e. SUP No. S-231] and establish operational conditions consistent with what was actually constructed by the applicant. With this being said, the approval of this Specific Use Permit (SUP) request is a discretionary decision for the City Council pending a recommendation from the Planning and Zoning Commission. Staff should note that the Planning and Zoning Commission and City Council have the ability to [1] approve the request, [2] deny the request (which would require the applicant to modify the building to conform to the current Specific Use Permit [SUP] ordinance), or [3] deny the request and direct staff to begin revocation of the existing Specific Use Permit (SUP) ordinance (which would require the applicant to remove the structure). Regardless of the Planning and Zoning Commission and City Council's action the applicant will need to modify the structure to remove the connection of the roofline to the fence, and to also conform to the International Building Code (IBC) -- which it currently does not conform.

NOTIFICATIONS

On April 27, 2021, staff mailed 96 notices to property owners and occupants within 500-feet of the subject property. Staff also notified the Hillcrest at the Shores and the Preserve Homeowner's Associations (HOA's), which are the only HOA/Neighborhood Organizations within 1,500-feet of the subject property participating in the Neighborhood Notification Program. Additionally, staff posted a sign on the subject property, and advertised the public hearings in the Rockwall Herald Banner as required by the Unified Development Code (UDC). At the time this report was drafted, staff had received the following:

- (1) Two (2) property owner notifications from property owners within the notification area (*i.e.* within the 500-foot buffer) opposed to the applicant's request.
- (2) One (1) property owner notification from property owners within the notification area (*i.e.* within the 500-foot buffer) in favor of the applicant's request.

CONDITIONS OF APPROVAL

If the Planning and Zoning Commission chooses to recommend approval of the applicant's request to revoke *Ordinance No.* 20-34 and approve Specific Use Permit (SUP) for a two (2) story accessory building exceeds the maximum permissible size and height for accessory buildings, then staff would propose the following conditions of approval:

- (1) The applicant shall be responsible for maintaining compliance with the operational conditions contained in the SUP ordinance and which are detailed as follows:
 - (a) The Accessory Building shall generally conform to the concept plan and the conceptual building elevations depicted in Exhibits 'B' & 'C' of this ordinance.
 - (b) The Accessory Building shall not exceed a maximum size of 570 SF (i.e. 330 SF 1st floor & 240 SF 2nd floor).
 - (c) The Accessory Building shall not exceed a height of more than 16-feet, 6-inches.
 - (d) The Accessory Building shall not be used as a guest quarters/secondary living unit.
 - (e) The subject property shall not have more than one (1) accessory building.
- (2) The applicant will be required face the existing smooth face concrete retaining wall in rock or stone.
- (3) Any construction resulting from the approval of this Specific Use Permit (SUP) shall conform to the requirements set forth by the Unified Development Code (UDC), the International Building Code (IBC), the Rockwall Municipal Code of Ordinances, city adopted engineering and fire codes and with all other applicable regulatory requirements administered and/or enforced by the state and federal government.

PLANNING AND ZONING COMMISSION

On May 11, 2021, the Planning and Zoning Commission approved a motion to recommend denial of the applicants request to amend Specific Use Permit (SUP) No. S-231 [Ordinance No. 20-34] by a vote of 5-0, with Commissioners Moeller and Conway absent. The recommendation to deny the request effectively requires the applicant to conform to SUP No. S-231 [Ordinance No. 20-34], which will require the applicant to reduce the size and height of the accessory building complying with the approved building plans. According to Subsection 02.03(G), Protest of Zoning Change, of Article 11, of the Unified Development Code (UDC), "if such change is recommended for denial by the Planning and Zoning Commission, such zoning change or Specific Use Permit (SUP) shall require a supermajority vote (i.e. a three-fourths vote of those members present), with a minimum of four (4) votes in the affirmative required for approval."




DEVELOPMENT APPLICATION

City of Rockwall Planning and Zoning Department 385 S. Goliad Street Rockwall, Texas 75087

PLANNING NING CASE NO. 22021-010
NOTE: THE APPLICATION IS NOT CONSIDERED ACCEPTED BY THE CITY UNTIL THE PLANNING DIRECTOR AND CITY ENGINEER HAVE SIGNED BELOW.
DIRECTOR OF PLANNING:
CITY ENGINEER:

PLEASE CHECK THE APPROPRIATE BOX BELOW TO INDICATE THE TYPE OF DEVELOPMENT REQUEST [SELECT ONLY ONE BOX

PLEASE CHECK THE APPROPRIATE BOX BELOW TO INDICATE THE TYPE OF DEVELOPMENT REQUEST [SELECT ONLY ONE BOX]:					
PLATTING APPLICATION FEES: ☐ MASTER PLAT (\$100.00 + \$15.00 ACRE) 1 ☐ PRELIMINARY PLAT (\$200.00 + \$15.00 ACRE) 1 ☐ FINAL PLAT (\$300.00 + \$20.00 ACRE) 1 ☐ REPLAT (\$300.00 + \$20.00 ACRE) 1 ☐ AMENDING OR MINOR PLAT (\$150.00) ☐ PLAT REINSTATEMENT REQUEST (\$100.00) SITE PLAN APPLICATION FEES: ☐ SITE PLAN (\$250.00 + \$20.00 ACRE) 1 ☑ AMENDED SITE PLAN/ELEVATIONS/LANDSCAPING PLAN (\$100.00)		ZONING APPLICATION FEES: ZONING CHANGE (\$200.00 + \$15.00 ACRE) SPECIFIC USE PERMIT (\$100.00 + \$15.00 ACRE) SPECIFIC USE PERMIT (\$100.00) SPECIFIC USE PERMIT (\$1			
PROPERTY INFO	ORMATION [PLEASE PRINT]				
ADDRES		OR.			
SUBDIVISIO	N Hillcrest Shores		LOT 6 BLOCK 0		
GENERAL LOCATIO	N 1748 Lake Breeze				
ZONING, SITE P	LAN AND PLATTING INFORMATION [PLEAS	SE PRINT]			
CURRENT ZONIN		CURRENT USE	Residential		
PROPOSED ZONIN	G	PROPOSED USE	Residential		
ACREAG	E 0.2297 LOTS [CURRENT]	LOTS [PROPOSED]		
SITE PLANS AND PLATS: BY CHECKING THIS BOX YOU ACKNOWLEDGE THAT DUE TO THE PASSAGE OF <u>HB3167</u> THE CITY NO LONGER HAS FLEXIBILITY WITH REGARD TO ITS APPROVAL PROCESS, AND FAILURE TO ADDRESS ANY OF STAFF'S COMMENTS BY THE DATE PROVIDED ON THE DEVELOPMENT CALENDAR WILL RESULT IN THE DENIAL OF YOUR CASE.					
OWNER/APPLIC	ANT/AGENT INFORMATION [PLEASE PRINT/CH	ECK THE PRIMARY CONTA	ACT/ORIGINAL SIGNATURES ARE REQUIRED]		
☑ OWNER	MARK KLECHA	☐ APPLICANT	SAME		
CONTACT PERSON		CONTACT PERSON			
ADDRESS	1748 LAKE BREEZE DR.	ADDRESS			
	P				
CITY, STATE & ZIP	ROCKWALL, TX 75487	CITY, STATE & ZIP			
PHONE	(402) 315·8387	PHONE			
E-MAIL	markklecha@hotmail.com	E-MAIL			
NOTARY VERIFICATION [REQUIRED] BEFORE ME, THE UNDERSIGNED AUTHORITY, ON THIS DAY PERSONALLY APPEARED MARK KLECHA [OWNER] THE UNDERSIGNED, WHO STATED THE INFORMATION ON THIS APPLICATION TO BE TRUE AND CERTIFIED THE FOLLOWING:					
"I HEREBY CERTIFY THAT I AM THE OWNER FOR THE PURPOSE OF THIS APPLICATION; ALL INFORMATION SUBMITTED HEREIN IS TRUE AND CORRECT; AND THE APPLICATION FEE OF S, TO COVER THE COST OF THIS APPLICATION, HAS BEEN PAID TO THE CITY OF ROCKWALL ON THIS THE, DAY OF, 20_21. BY SIGNING THIS APPLICATION, I AGREE THAT THE CITY OF ROCKWALL (I.E. "CITY") IS AUTHORIZED AND PERMITTED TO PROVIDE INFORMATION CONTAINED WITHIN THIS APPLICATION TO THE PUBLIC. THE CITY IS ALSO AUTHORIZED AND PERMITTED TO REPRODUCE ANY COPYRIGHTED INFORMATION SUBMITTED IN CONJUNCTION WITH THIS APPLICATION, IF SUCH REPRODUCTION IS ASSOCIATED OR IN RESPONSE TO A REQUIRE THE ORIGINAL OF THE PUBLIC OF THE ORIGINAL OF THE PUBLIC OF THE ORIGINAL ORIGINAL OF THE ORIGINAL ORIGI					
GIVEN UNDER MY HAND AND SEAL OF OFFICE ON THIS THE 16 DAY OF April 2021 My Notary ID # 126778218 Expires March 8, 2023					
OWNER'S SIGNATURE Plants					
NOTARY PUBLIC IN AND FOR THE STATE OF TEXAS Vicky Morten MY COMMISSION EXPIRES March 8, 202					





City of Rockwall Planning & Zoning Department 385 S. Goliad Street

Planning & Zoning Department 385 S. Goliad Street Rockwall, Texas 75032 (P): (972) 771-7745 (W): www.rockwall.com The City of Rockwall GIS maps are continually under development and therefore subject to change without notice. While we endeavor to provide timely and accurate information, we make no guarantees. The City of Rockwall makes no warranty, express or implied, including warranties of merchantability and fitness for a particular purpose. Use of the information is the sole responsibility of the user.

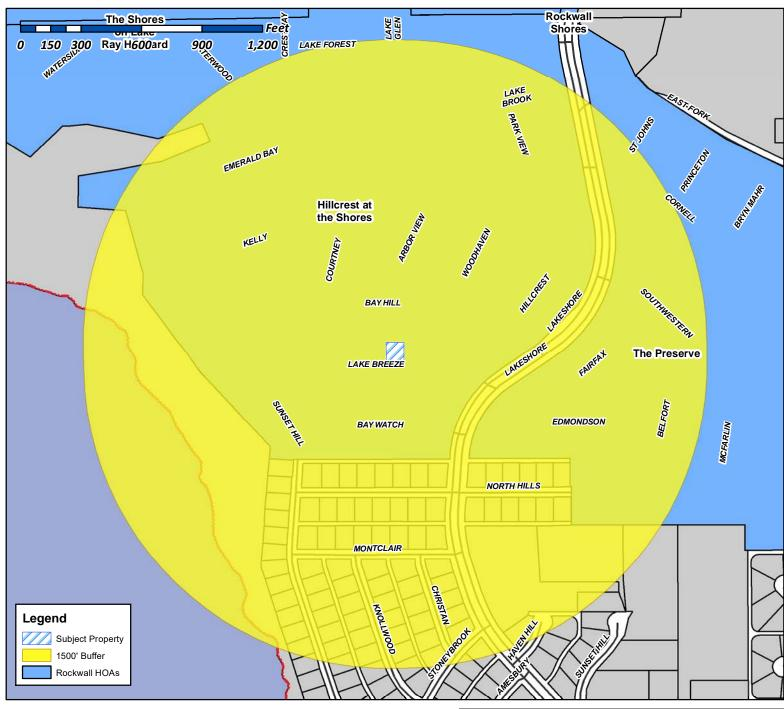




City of Rockwall

Planning & Zoning Department 385 S. Goliad Street Rockwall, Texas 75087 (P): (972) 771-7745 (W): www.rockwall.com The City of Rockwall GIS maps are continually under development and therefore subject to change without notice. While we endeavor to provide timely and accurate information, we make no guarantees. The City of Rockwall makes no warranty, express or implied, including warranties of merchantability and fitness for a particular purpose. Use of the information is the sole responsibility of the user.





Case Number: Z2021-010

Case Name: SUP for Accessory Structure

Case Type: Zoning

Zoning: Planned Development District 11

(PD-11)

Case Address: 1748 Lake Breeze Drive

Date Created: 4/16/2021

For Questions on this Case Call (972) 771-7745



Gonzales, David

From: Gamez, Angelica

Sent: Friday, April 23, 2021 3:34 PM

Cc: Miller, Ryan; Gonzales, David; Lee, Henry

Subject: Neighborhood Notification Program [Z2021-010]

Attachments: Public Notice (04.27.2021).pdf; HOA Map Z2021-010.pdf

Follow Up Flag: Follow up Flag Status: Flagged

HOA/Neighborhood Association Representative:

Per your participation in the <u>Neighborhood Notification Program</u>, you are receiving this notice to inform your organization that a zoning case has been filed with the City of Rockwall that is located within 1,500-feet of the boundaries of your neighborhood. As the contact listed for your organization, you are encouraged to share this information with the residents of your subdivision. Please find the attached map detailing the property requesting to be rezoned in relation to your subdivision boundaries. Additionally, below is the summary of the zoning case that will be published in the Rockwall Herald Banner on <u>April 23, 2021</u>. The Planning and Zoning Commission will hold a public hearing on <u>Tuesday, May 11, 2021 at 6:00 PM</u>, and the City Council will hold a public hearing on <u>Monday, May 17, 2021 at 6:00 PM</u>. Both hearings will take place at 6:00 PM at City Hall, 385 S. Goliad, Rockwall, TX 75087.

All interested parties are encouraged to submit public comments via email to Planning@rockwall.com at least 30 minutes in advance of the meeting. Please include your name, address, and the case number your comments are referring to. These comments will be read into the record during each of the public hearings. Additional information on all current development cases can be found on the City's website:

https://sites.google.com/site/rockwallplanning/development/development-cases.

Z2021-010 SUP for Accessory Structure

Hold a public hearing to discuss and consider a request by Mark Klecha for the approval of a <u>Specific Use Permit (SUP)</u> superseding <u>Ordinance No. 20-34</u> and allowing an accessory building that does not conform to S-231 [Ordinance No. 20-34] on a 0.2297-acre parcel of land identified as Lot 6, Block O, Hillcrest Shores Addition, City of Rockwall, Rockwall County, Texas, zoned Planned Development District 11 (PD-11) for Single-Family 10 (SF-10) District land uses, addressed as 1748 Lake Breeze Drive, and take any action necessary.

Thank you,

Angelica Gamez

Planning & Zoning Coordinator City of Rockwall 972.771.7745 Office 972.772.6438 Direct http://www.rockwall.com/planning/

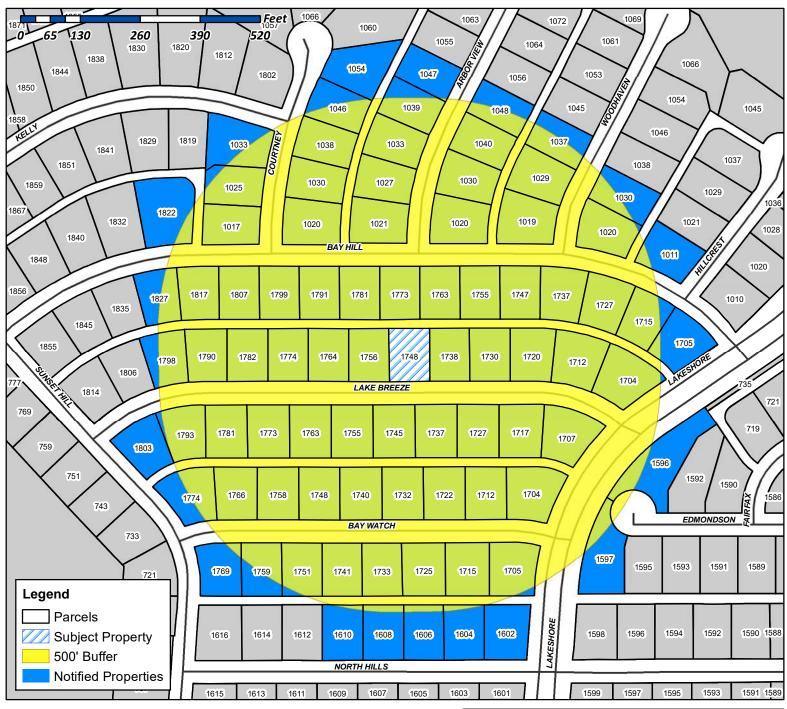
This email was scanned by Bitdefender



City of Rockwall

Planning & Zoning Department 385 S. Goliad Street Rockwall, Texas 75087 (P): (972) 771-7745 (W): www.rockwall.com The City of Rockwall GIS maps are continually under development and therefore subject to change without notice. While we endeavor to provide timely and accurate information, we make no guarantees. The City of Rockwall makes no warranty, express or implied, including warranties of merchantability and fitness for a particular purpose. Use of the information is the sole responsibility of the user.





Case Number: Z2021-010

Case Name: SUP for Accessory Structure

Case Type: Zoning

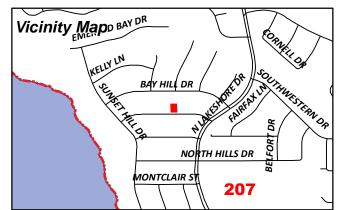
Zoning: Planned Development District 11

(PD-11)

Case Address: 1748 Lake Breeze Drive

Date Created: 4/16/2021

For Questions on this Case Call (972) 771-7745





MATHIAS ERIC J & ROBIN A 1011 HILLCREST CIR ROCKWALL, TX 75087 ANDERSON SALLY LESIL & STEVE 1017 COURTNEY CIRCLE ROCKWALL, TX 75087 BAUCHMAN NANCY 1019 WOODHAVEN CIR ROCKWALL, TX 75087

DORN KEITH 1020 ARBOR VIEW PL ROCKWALL, TX 75087 SANDMAN DAVID & VALERIE 1020 COURTNEY CIR ROCKWALL, TX 75087 HAUER MELVIN C & VIRGINIA L 1020 WOODHAVEN CIRCLE ROCKWALL, TX 75087

LOGAN WINFRED BART & TRACEY 1021 ARBOR VIEW PL ROCKWALL, TX 75087 MAURHOFF MARGARET L AND MICHAEL J VEREB 1025 COURTNEY CIRCLE ROCKWALL, TX 75087

WEBER MATTHEW J AND THERESA M 1027 ARBOR VIEW PL ROCKWALL, TX 75087

HOVERMAN BRYAN AND KELLIE 1029 WOODHAVEN CIRCLE ROCKWALL, TX 75087 BENAVIDES RAPHAEL G & MARY A 1030 ARBOR VIEW PL ROCKWALL, TX 75087 MULLINAX STEVE WAYNE & DEBBIE S 1030 COURTNEY CIR ROCKWALL, TX 75087

CORRIGAN DERRICK & STEFANIE 1030 WOODHAVEN CIRCLE ROCKWALL, TX 75087 ABRAMSKY SAMUEL & CHRISTI 1033 ARBOR VIEW PL ROCKWALL, TX 75087 FLEMING ERIC AND DEIDRE 1033 COURTNEY CIR ROCKWALL, TX 75087

WARD PATRICK C 1037 WOODHAVEN CIRCLE ROCKWALL, TX 75087 BEATY SUSAN J 1038 COURTNEY CR ROCKWALL, TX 75087 MATSUMOTO SHINTARO C/O OPEN HOUSE CO., LTD 1039 ARBOR VIEW PL ROCKWALL, TX 75087

MAY RICHARD A & LISA A 1040 ARBOR VIEW PL ROCKWALL, TX 75087 SMETANA JOSEPH JR & ANGEL P 1046 COURTNEY CIR ROCKWALL, TX 75087 RESTER J TREVER & MICHELLE 1047 ARBOR VIEW PL ROCKWALL, TX 75087

PETTIT PAUL & PAMELA 1048 ARBOR VIEW PL ROCKWALL, TX 75087 WRIGHT LARRY G & JENNIFER 1054 COURTNEY CIRCLE ROCKWALL, TX 75087 MATHIAS ERIC J & ROBIN A 1514 MALLARD HVN SAN ANTONIO, TX 78260

LAGRANGE DONALD AND AMY C 1596 EDMONDSON TRAIL ROCKWALL, TX 75087 JONES LALANII 1597 EDMONDSON TRAIL ROCKWALL, TX 75087 LAZY DALE PARTNERS LP 1602 NORTH HILLSDR ROCKWALL, TX 75087

KLUTTS BEN A JR & JULIE C 1604 N HILLS DR ROCKWALL, TX 75087 WATSON MATTHEW W & JAMIE D 1606 NORTH HILLS DRIVE ROCKWALL, TX 75087 CONNALLY DAVID & VICKIE 1608 N HILLS DR ROCKWALL, TX 75087

CONFIDENTIAL JOHNSON CLARENCE R & CASANDRA L SIMS DAVID E AND ANITA L 1610 NORTH HILLS DRIVE 1704 BAY WATCH DR 1704 LAKE BREEZE DR ROCKWALL, TX 75087 ROCKWALL, TX 75087 ROCKWALL, TX 75087 LYNCH CHRISTOPHER J RYAN JEFFREY & DARLA CONFIDENTIAL 1707 LAKE BREEZE DRIVE 1705 BAY WATCH DRIVE 1705 BAYHILL DR ROCKWALL, TX 75087 ROCKWALL, TX 75087 ROCKWALL, TX 75087 PAULSEN LOGAN & BRANDI A VAUGHN STEPHEN MICHAEL WHITAKER MARTIN & DORIS 1712 BAY WATCH DRIVE 1712 LAKE BREEZE DR 1715 BAY WATCH DR ROCKWALL, TX 75087 ROCKWALL, TX 75087 ROCKWALL, TX 75087 **REPMAN MARK &** TAYLOR MICHAEL JOSEPH JR AND HEATHER L PEDDIE STACIE MICHELLE BASTIDAS 1717 LAKE BREEZE DRIVE 1720 LAKE BREEZE DRIVE 1715 BAYHILL DR ROCKWALL, TX 75087 ROCKWALL, TX 75087 ROCKWALL, TX 75087 **KEETON KENNETH W & REBECCA** HIETBRINK BERNARD D & MELISSA L VILLARREAL GLORIA M & JOSE C 1722 BAY WATCH DR 1725 BAY WATCH DR 1727 BAY HILL DR ROCKWALL, TX 75087 ROCKWALL, TX 75087 ROCKWALL, TX 75087 HIGGINS BRADI FY STEPHEN AND **KETON JAMES H & JEANNETTE S BREEN ROBERT AND LAURA** AMANDA JO BURT HIGGINS 1727 LAKE BREEZE DR 1732 BAY WATCH DR 1730 LAKE BREEZE DR ROCKWALL, TX 75087 ROCKWALL, TX 75087 ROCKWALL, TX 75087 WHALIN GREGORY L & TERRI B LOCKWOOD CHARLES DOUGLAS **BOWEN RONALD L & DEANNA K** 1733 BAY WATCH DR 1737 BAYHILL DR 1737 LAKE BREEZE DR ROCKWALL, TX 75087 ROCKWALL, TX 75087 ROCKWALL, TX 75087 LANZONE FAMILY LIVING TRUST BYROM JOHNNY R & LYNETTE TUBBS LAJUAN C CHRIS A LANZONE AND DIANE M LANZONE-1738 LAKE BREEZE DR 1740 BAY WATCH DR **TRUSTEES** ROCKWALL, TX 75087 ROCKWALL, TX 75087 1741 BAY WATCH DRIVE ROCKWALL, TX 75087 **GEHRING CAROLYN S** PHILLIPS JACOB AND CAREEN NAKHLEH HARRINGTON VIOLET A 1747 BAYHILL DRIVE 1745 LAKE BREEZE DR 1748 BAYWATCH DR ROCKWALL, TX 75087 ROCKWALL, TX 75087 ROCKWALL, TX 75087 THOMPSON RONALD G & CAROLYN E KLECHA MARK AND ANGELA AKARD ARTHUR F & DANA D 1748 LAKE BREEZE DR 1751 BAY WATCH DR 1755 BAYHILL DR

ROCKWALL, TX 75087

ROCKWALL, TX 75087

ROCKWALL, TX 75087

BARKER MARK A 1755 LAKE BREEZE DR ROCKWALL, TX 75087 BOONE WILLIAM R JR & KYOKO N 1756 LAKE BREEZE DR ROCKWALL, TX 75087 OH SINEUI 1758 BAY WATCHDR ROCKWALL, TX 75087

WITTIG MILTON G & CYNTHIA J 1759 BAY WATCH DR ROCKWALL, TX 75087 LOWNDES ROBERT 1763 BAYHILL DR ROCKWALL, TX 75087 LONDON REV TR 1763 LAKE BREEZE DR ROCKWALL, TX 75087

AMERICAN HOMES 4 RENT PROPERTIES TWO LLC 1764 LAKE BREEZE DR ROCKWALL, TX 75087

RAY WILLIAM JACKSON AND DAWN MARIE 1766 BAY WATCH DRIVE ROCKWALL, TX 75087 JACOBSON BRUCE ALLEN & MARGARET 1769 BAY WATCH DR ROCKWALL, TX 75087

SMITH JAMES & JULIE 1773 BAYHILL DR ROCKWALL, TX 75087 MEYN RICHARD B & CATHERINE MEYN FAMILY TRUST 1773 LAKE BREEZE DR ROCKWALL, TX 75082

HAMILTON DOUGLAS C & JANET K 1774 BAY WATCH DR ROCKWALL, TX 75087

GUZMAN PATRICIA MARGARITA & THANH NGUYEN HOANG 1774 LAKE BREEZE DRIVE ROCKWALL, TX 75087

MOORE KERMIT T & GWENDOLYN R 1781 BAYHILL DR ROCKWALL, TX 75087 PERALES LIVING TRUST 1781 LAKE BREEZE DRIVE ROCKWALL, TX 75087

HOLCOMB RICHARD & KATHY 1782 LAKE BREEZE DR ROCKWALL, TX 75087 CUTLER ELDON GEORGE & THALIA LONE 1790 LAKE BREEZE DR ROCKWALL, TX 75087 BARBER TRUMAN JOSEPH & BARBARA 1791 BAYHILL DR ROCKWALL, TX 75087

KING DOROTHY 1793 LAKE BREEZE DRIVE ROCKWALL, TX 75087 DAVENPORT JAMES & MARYBETH 1798 LAKE BREEZE DR ROCKWALL, TX 75087 VESTAL JEANETTE & ALSON 1799 BAYHILL DR ROCKWALL, TX 75087

Daniel R. Tapia
CRETTI DANIEL AND MARTHA TRUST
1803 LAKE BREEZE DR
ROCKWALL, TX 75087

TOM MANLEY PROPERTIES INC 1807 BAY HILL DR ROCKWALL, TX 75087 DAVIS JIMMY GOLAN AND TATIANA KAPOUSTINA-DAVIS 1817 BAYHILL DRIVE ROCKWALL, TX 75087

ARAKI YU 1822 BAY HILL DR ROCKWALL, TX 75087 KHABAZ ALLEN BLEEDO 1827 BAYHILL DR ROCKWALL, TX 75087 LAZY DALE PARTNERS LP 202 N SAN JACINTO ST ROCKWALL, TX 75087

AMERICAN HOMES 4 RENT PROPERTIES TWO LLC 30601 AGOURA ROAD SUITE 200 AGOURA HILLS, CA 91301

CUTLER ELDON GEORGE & THALIA LONE 40161 E 179TH STREET KINGSVILLE, MO 64061 VILLARREAL GLORIA M & JOSE C 4914 W 106TH ST OAK LAWN, IL 60453 OH SINEUI 5050 QUORUM DRIVE SUITE 610 DALLAS, TX 75254 MATSUMOTO SHINTARO C/O OPEN HOUSE CO., LTD 5050 QUORUM DRIVE SUITE 610 DALLAS, TX 75254

ARAKI YU 5050 QUORUM DRIVE SUITE 610 DALLAS, TX 75254

CRETTI DANIEL AND MARTHA TRUST 550 S SILVERADO WAY ANAHEIM, CA 92807 BREEN ROBERT AND LAURA 661 JUSTIN RD ROCKWALL, TX 75087 TOM MANLEY PROPERTIES INC 915 SUNSET HILL DRIVE ROCKWALL, TX 75087

Case No. Z2021-010: Specific Use Permit for Accessory Structure	
Please place a check mark on the appropriate line below:	
☐ I am in favor of the request for the reasons listed below.	
am opposed to the request for the reasons listed below.	
ABUSE OF EXISTING CODE	
Name: CATHERINE AND RICHARD MEY,	

Tex. Loc. Gov. Code, Sec. 211.006 (d) If a proposed change to a regulation or boundary is protested in accordance with this subsection, the proposed change must receive, in order to take effect, the affirmative vote of at least three-fourths of all members of the governing body. The protest must be written and signed by the owners of at least 20 percent of either: (1) the area of the lots or land covered by the proposed change; or (2) the area of the lots or land immediately adjoining the area covered by the proposed change and extending 200 feet from that area.

Address: 1773 LAKE BREEZE DR ROCKWALL TX 75087

PLEASE SEE LOCATION MAP OF SUBJECT PROPERTY ON THE BACK OF THIS NOTICE

Case No.	Z2021-010: Specific Use Permit for Accessory	Structure		
Please pla	ace a check mark on the appropriate line b	elow:		
am in	favor of the request for the reasons listed be	low.		
☐ I am op	posed to the request for the reasons listed b	elow.		
				100
Name:	DANIEL RITAPIA			
Address:	LANIEL RITAPIA 1803 LAKE BREEJE OR	78287		

Tex. Loc. Gov. Code, Sec. 211.006 (d) If a proposed change to a regulation or boundary is protested in accordance with this subsection, the proposed change must receive, in order to take effect, the affirmative vote of at least three-fourths of all members of the governing body. The protest must be written and signed by the owners of at least 20 percent of either: (1) the area of the lots or land covered by the proposed change; or (2) the area of the lots or land immediately adjoining the area covered by the proposed change and extending 200 feet from that area.

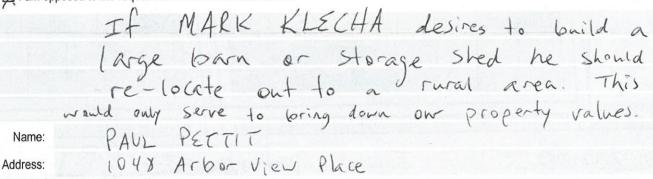
PLEASE SEE LOCATION MAP OF SUBJECT PROPERTY ON THE BACK OF THIS NOTICE

Case No. Z2021-010: Specific Use Permit for Accessory Structure

Please place a check mark on the appropriate line below:

☐ I am in favor of the request for the reasons listed below.

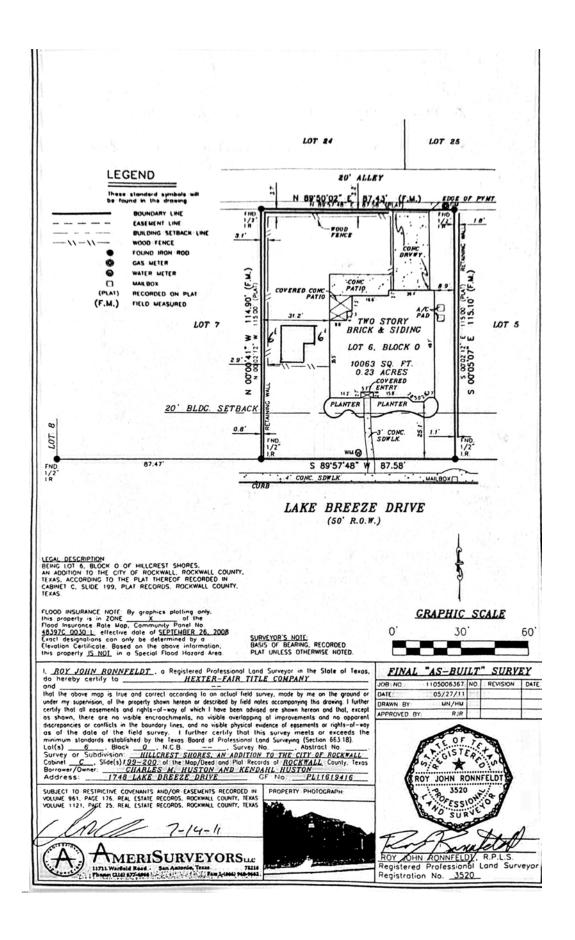
I am opposed to the request for the reasons listed below.

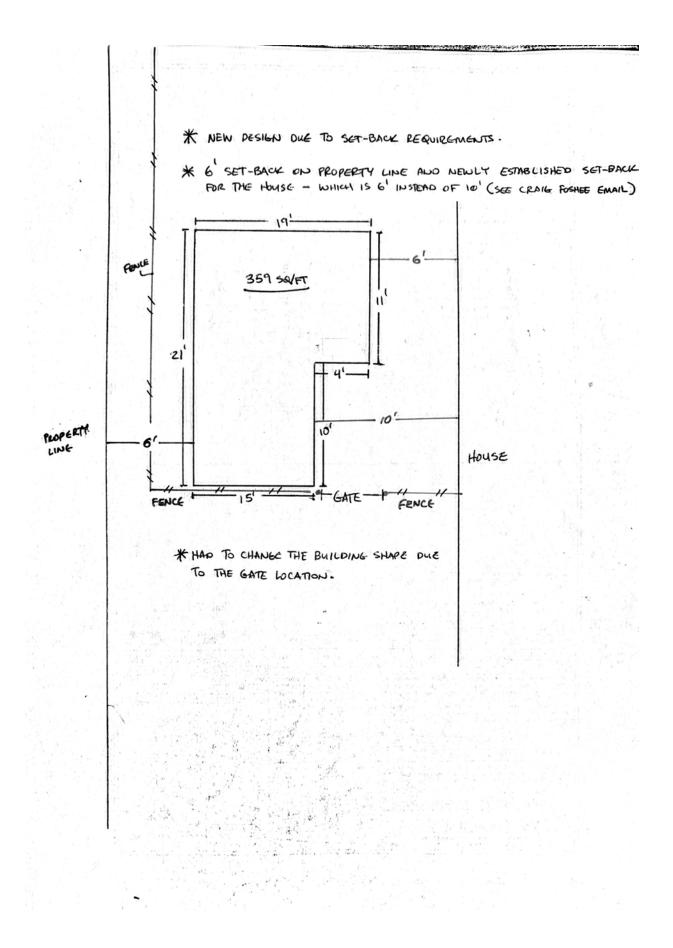


Tex. Loc. Gov. Code, Sec. 211.006 (d) If a proposed change to a regulation or boundary is protested in accordance with this subsection, the proposed change must receive, in order to take effect, the affirmative vote of at least three-fourths of all members of the governing body. The protest must be written and signed by the owners of at least 20 percent of either: (1) the area of the lots or land covered by the proposed change; or (2) the area of the lots or land immediately adjoining the area covered by the proposed change and extending 200 feet from that area.

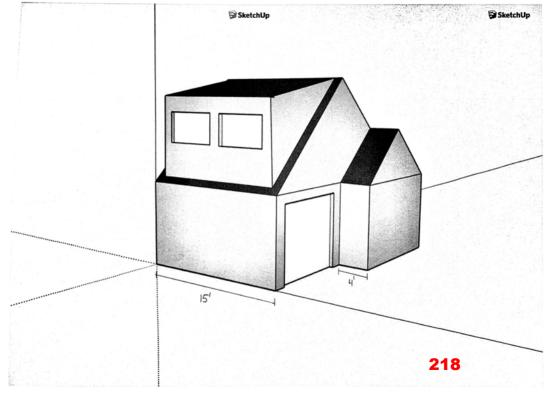
PLEASE SEE LOCATION MAP OF SUBJECT PROPERTY ON THE BACK OF THIS NOTICE

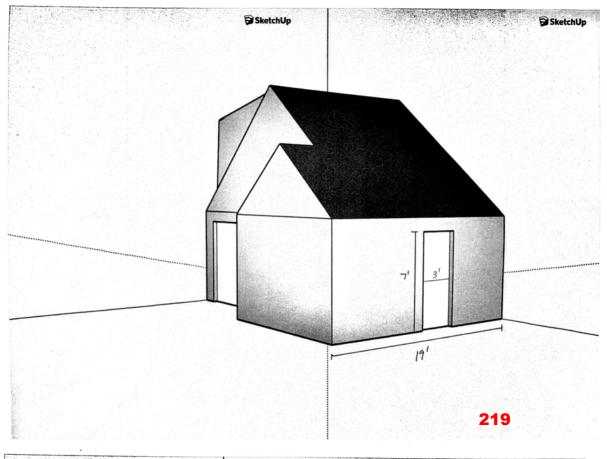


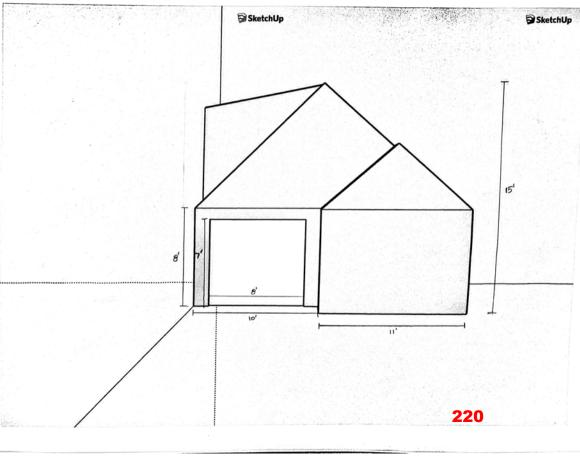




BUILDING WILL BE CONSTRUCTED USING 2×4 FRAMING (16" OU CENTER) WITH SMART SIDING OUTER PANELING. THE ROOF WILL BE A METAL STANDING SCAM ROOF OVER OSB PLYMOUD SHEETING AND 3016 ROOFING FEET. THE ROOF TRUSSES WILL BE CONSTRUCTED WITH A 2XIX 15 LUL RIDGE !! BEAM AND 2X6 RAFTERS 16" ON CENTER USING RAFTER HANGERS. THE STRUCTURE WILL CONNECT TO THE CONCRETE SLAB USING PRESSURE TREATED LUMBER AND 1/2 x 5" SLEEVE ANCHORS. THE GARAGE DOOR WILL BE POLL-UP WIND PATED DOOR (8×7') AND THERE WILL BE A STANDARD 3 X7 GXTERIOR DOOR.









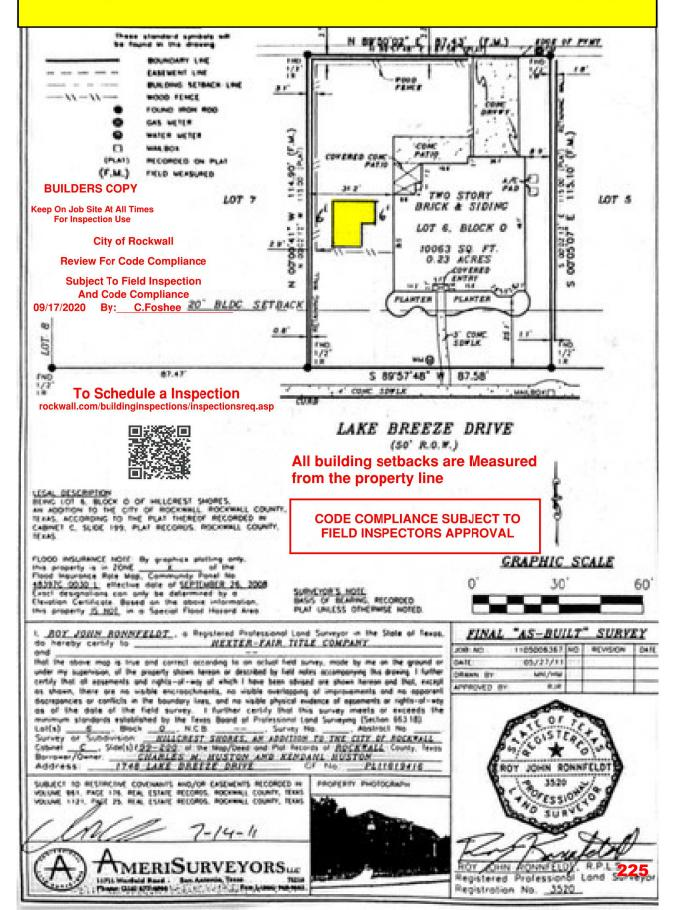


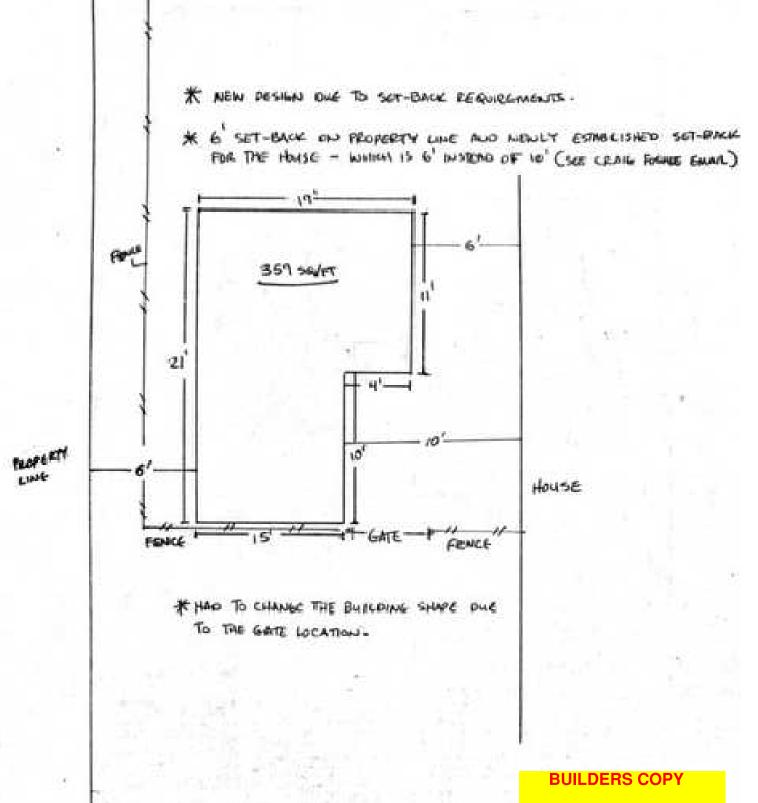




CONSTRUCTION CODES – 2015 International Residential Code & 2014 NEC Code and local amendments. ELECTRICAL PERMIT WILL BE REQUIRED FOR ANY NEW INSTALLATIONS. Minimum separation from other structures 6 ft. Maximum height of structure 15 ft. Minimum side setback 6 feet. Minimum rear setback 3 feet. Building is to be built per approved plans from the Planning & Zoning Commission & City Council.

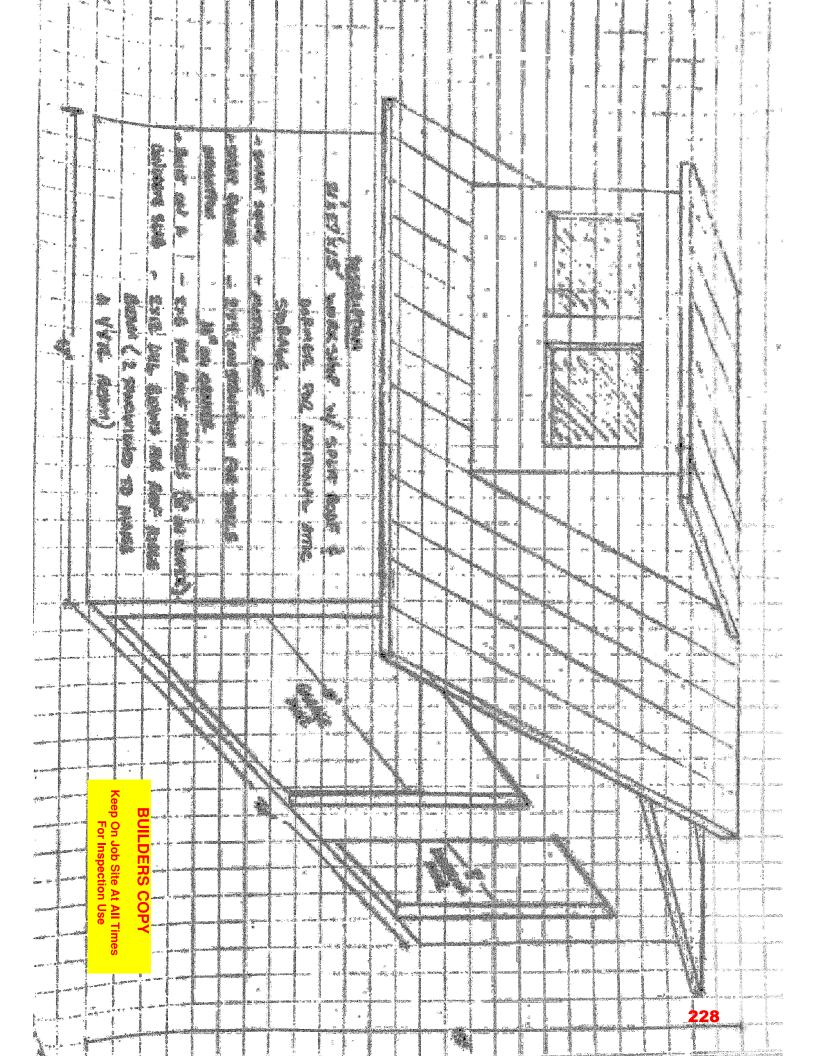
For inspection www.rockwall.com/buildinginspections/inspectionreq.asp.





Keep On Job Site At All Times For Inspection Use

- 1	Control processor (Application of the Control of th		
PAO ON TOP.		21'	with 3 unvelscound) -
I STRUCTURE WITH THE CONCRETE		RETAINING WALL	GOUND @ 21 +
CONCRETE TO MAKE ONE SOLID		1	WALL ABOVE
CONNECTED WITH REEDENIC TRY			GENESI TOIN
	and the second s		Illimated Police
THE LOAD. ALL OF IT WILL BE			
RETAINING WALL TO RELEVE			
PARACLEZ AN EXISTING 3			
SIDE OF MY YARD. IT WILL			
15' ABONE GROUND AT THE LOW	_		
BE 3 UNDERGEOUND AND 3' (6701A)			7771
THE SLOPE OF MY YARD. 1			19
31 UNDER GROUND MOVING WITH	777	<i>A</i>	900
THE RETAINING WALL WILL BE	AIAT		-
	37J		(32)
EMER SIDE.			
THE RETAINING WALLS ON			YARD SLOPE
OF THE SLAB CONNECTING TO	10'		GROUND LEVELT
12" POSTER THROUGH THE MIDDLE			
ON TOP). THERE WILL BE A			
THE 5" THICK CONCRGTE PAO		12" FOOTEK	
ENTIRE STRUCTURE (INCLUDING			+ T
CONSTRUCTION CONNECTING THE			
THICK WITH 1/2" REBAR FRAME	For Inspection Use	CSPRED 16" APART FOR SLAB)	
CONCRETE RETAINING WALL 12"	Keep On Job Site At All Times	- 1/2" REBAR THROUGHOUT	
THIS STRUCTURE WILL BE A SOLICE	BUILDERS COPY	- 3,000 PSI CONCRETE	
DETAILS:		1	
	WAUC	CONCRETE PAO W/ RETAINING I	



• w. Section 2 (Section 2) Keep On Job Site At All Times For Inspection Use **BUILDERS** Ŷ COPY

	-											ļ							· f				3.1
					1															17	3		
Bu	الما	NG	W	Iu	ВЕ	COL	JSTI	euc	160	u	SINC	- :	2×4	F	RAN	NIN	6	(11	011	ou	CE	UTET	2)
اس	74	SMI	her	5	OIL	16	ou	TER	P	ANE	LIN	6.	-						1.1		, i *	6	
-1.	100							-				70.7											
TA	EI	200F	h	JILL	BE	A	ME	TAL	5	TAN	DIK	6	SEM	m	Roc	F	DUE	R	058	P	eyn	סטט	5
5	HEET	TINC	- A	NO	30	16	ROO!	PNG	FR	CT		1		- 4		1.00				1			
						1									100		3.0	The consideration of				1	
74	E P	OUF	TRI	SSE	5	wil	L	BE	con	STR	407	30	W	771	A	2×12	x 15	ابل	レレ	RI	066	124	1
E	6AT	n	42	0		2 %	6	PAFT	EXS	10	611	on	CE	NTE	12	1151K	16	RAF	TER	HA	MEE	æs.	
														4									
11	4E 5	TRY	AU,	ez	WIL		COM	NEC	- 1	0 7	ME	co	NCA	2016	5	LA	3 u	SIM	IG-	PRE	SSL	RE	
	4			1 14 11	1		1	1/6	.1	1			1	1	1		1						
											7				10								i i i
7/	HE.	GAR	AGE	00	OR	WIL	11	9E 1	POLI	u	P	WIN	D R	MIZ	p	0000	e (8	7) 41	מע	THE	75
1 0		1		10000	1	13.	.]	, x7		1		1 1											
1 2							1					1.			E	UII	_DE	RS	S C	OP'	Y	<u> </u>	
- P								1,	1														4.1
		1		4	 								2 3		/eet		Job Ins					:5	
-							1.		†								,		1.			1	
V 1		1.		1				1					-	- 4		-			- , 1	-	1	31:	
														, AF-			İ		P.		1.7		= ['
			,			1				-		-		-				-	· ,// .		-		
		13.									1.2		- 1								, h	1	
7	1						1						-		12.1				1.4				ăi
-											2				1. 1.		9. 1			,			· ·
1			, ,		7								1			4							
			3.		14-7		5				-		7.	1					, ,				
		-, -,					3			1						-			* 4				
									1 2	1					-					2	30	1	
		7						1	T					1	1			,			-	-	

SKAGGS ENGINEERING

1018 Meadow Green Court Princeton, TX 75407 skapgsengineering@yahoo.com Cell: 972.369.2194

August 23, 2020

BUILDERS COPY

Keep On Job Site At All Times For Inspection Use

City of Rockwall Building Inspections 385 S. Goliad Street Rockwall, TX

Re: New Workshop Pad/Retaining Walls

1748 Lake Breeze Drive

Rockwall, TX

To Whom It May Concern:

I have reviewed the proposed workshop at the above referenced residence. The new workshop will be approximately 400 sf and constructed with wood stud bearing walls and wood rafters. The workshop will be located adjacent to an existing retaining wall along the property line. The workshop will be supported by a 5" concrete slab reinforced with #4 bars @ 16" OC each way and retaining walls on each side. The retaining walls are 12" wide, reinforced with #4 bars @ 16" OC each way, and set 36" into the ground. The walls vary in height and are a maximum of 3'-0" above grade.

After reviewing the information, in my opinion, the retaining walls and slab were constructed in accordance with the 2015 International Residential Code and City of Rockwall requirements. The retaining walls and slab can support the weight of the proposed workshop. The new retaining walls, slab, and proposed workshop will not affect the structural integrity of the existing retaining wall.

If I can be of any further assistance or if there should be any questions, please do not hesitate to call.

Sincerely,

SKAGGS ENGINEERING FIRM NUMBER F-12387

TE OF TELO

MATTHEW R. SKAGGS

Matthew R. Skaggs, P.E. Skaggs Engineering From: Foshee, Craig

Gonzales, David; Miller, Ryan To:

Cc: McDowell, Russell Subject: FW: 1748 Lake breeze

Date: Thursday, April 22, 2021 3:51:25 PM

----Original Message-----From: Yancey, Jared

Sent: Thursday, April 22, 2021 3:51 PM

To: McDowell, Russell <rmcdowell@rockwall.com>; Foshee, Craig <cfoshee@rockwall.com>

Subject: 1748 Lake breeze

The height on the structure is 15'7" from the backyard height. 19'9" from the existing retaining wall on edge of

Square footage is 330 ft.2 for the downstairs, upstairs square footage is 240ft.2 as to which the roofline meets the floor of attic area

Jared Yancey 469-797-3436 **Building Inspections**

This email was scanned by Bitdefender

















CITY OF ROCKWALL

ORDINANCE NO. 20-34

SPECIFIC USE PERMIT NO. S-231

AN ORDINANCE OF THE CITY COUNCIL OF THE CITY OF ROCKWALL, TEXAS, AMENDING THE UNIFIED DEVELOPMENT CODE (UDC) [ORDINANCE NO. 20-02] OF THE CITY OF ROCKWALL AND PLANNED DEVELOPMENT DISTRICT 11 (PD 11), ROCKWALL COUNTY, TEXAS, AS PREVIOUSLY AMENDED, SO AS TO GRANT A SPECIFIC USE PERMIT (SUP) TO ALLOW AN ACCESSORY BUILDING THAT EXCEEDS THE MAXIMUM ALLOWABLE SIZE ON A 0.2297-ACRE PARCEL OF LAND, IDENTIFIED AS LOT 6, BLOCK O. HILLCREST SHORES ADDITION, CITY OF ROCKWALL, ROCKWALL COUNTY, TEXAS; AND MORE SPECIFICALLY DEPICTED AND DESCRIBED IN EXHIBIT 'A' OF THIS ORDINANCE; PROVIDING FOR SPECIAL CONDITIONS: PROVIDING FOR A PENALTY OF FINE NOT TO EXCEED THE SUM OF TWO THOUSAND DOLLARS (\$2,000.00) FOR EACH OFFENSE: PROVIDING FOR A SEVERABILITY CLAUSE: PROVIDING FOR A REPEALER CLAUSE; PROVIDING FOR AN EFFECTIVE DATE.

WHEREAS, the City has received a request from Mark Klecha for the approval of a Specific Use Permit (SUP) to allow an Accessory Building that exceeds the maximum allowable size on a 0.2297-acre parcel of land being described as Lot 6, Block O, Hillcrest Shores Addition, City of Rockwall, Rockwall County, Texas, zoned Planned Development District 11 (PD-11) for Single-Family 10 (SF-10) District land uses, addressed as 1748 Lake Breeze Drive, and being more specifically depicted and described in *Exhibit 'A'* of this ordinance, which herein after shall be referred to as the *Subject Property* and incorporated by reference herein; and

WHEREAS, the Planning and Zoning Commission of the City of Rockwall and the governing body of the City of Rockwall, in compliance with the laws of the State of Texas and the ordinances of the City of Rockwall, have given the requisite notices by publication and otherwise, and have held public hearings and afforded a full and fair hearing to all property owners generally, and to all persons interested in and situated in the affected area and in the vicinity thereof, the governing body in the exercise of its legislative discretion has concluded that the Unified Development Code (UDC) [Ordinance No. 20-02] and Planned Development District 11 (PD-11) of the City of Rockwall should be amended as follows:

NOW, THEREFORE, BE IT ORDAINED by the City Council of the City of Rockwall, Texas;

SECTION 1. That the Unified Development Code (UDC) [Ordinance No. 20-02] of the City of Rockwall, as heretofore amended, be and the same is hereby amended so as to grant a Specific Use Permit (SUP) allowing an Accessory Building as stipulated by Subsection 07.04, Accessory Structure Development Standards, of Article 05, District Development Standards, of the Unified Development Code (UDC) [Ordinance No. 20-02] on the Subject Property; and,

SECTION 2. That the Specific Use Permit (SUP) shall be subject to the requirements set forth in Subsection 07.04, *Accessory Structure Development Standards*, of Article 05, *District Development Standards*, of the Unified Development Code (UDC) [Ordinance No. 20-20] -- as

heretofore amended and as may be amended in the future --, and with the following conditions:

2.1. OPERATIONAL CONDITIONS

The following conditions pertain to the operation of an *Accessory Building* on the *Subject Property* and conformance to these conditions are required for continued operations:

- (1) The Accessory Building shall generally conform to the concept plan and the conceptual building elevations depicted in Exhibits 'B' & 'C' of this ordinance.
- (2) The Accessory Building shall not exceed a maximum size of 360 SF.
- (3) The subject property shall not have more than one (1) accessory building.

2.2. COMPLIANCE

Approval of this ordinance in accordance with Subsection 02.02, *Specific Use Permits (SUP)*, of Article 11, *Development Applications and Review Procedures*, of the Unified Development Code (UDC) will require compliance to the following:

(1) Upon obtaining a Building Permit, should the homeowner fail to meet the minimum operational requirements set forth herein and outline in the Unified Development Code (UDC), the City Council may (after proper notice) initiate proceedings to revoke the Specific Use Permit (SUP) in accordance with Section 2.02(F), Revocation, of Article 11, Development Applications and Review Procedures, of the Unified Development Code (UDC).

SECTION 3. That the official zoning map of the City be corrected to reflect the changes in zoning described herein.

SECTION 4. That all ordinances of the City of Rockwall in conflict with the provisions of this ordinance be, and the same are hereby repealed to the extent of that conflict.

SECTION 5. Any person, firm, or corporation violating any of the provisions of this ordinance shall be deemed guilty of a misdemeanor and upon conviction shall be punished by a penalty of fine not to exceed the sum of *TWO THOUSAND DOLLARS* (\$2,000.00) for each offence and each and every day such offense shall continue shall be deemed to constitute a separate offense.

SECTION 6. If any section or provision of this ordinance or the application of that section or provision to any person, firm, corporation, situation or circumstance is for any reason judged invalid, the adjudication shall not affect any other section or provision of this ordinance or the application of any other section or provision to any other person, firm, corporation, situation or circumstance, and the City Council declares that it would have adopted the valid portions and applications of the ordinance without the invalid parts and to this end the provisions of this ordinance shall remain in full force and effect.

SECTION 7. That this ordinance shall take effect immediately from and after its passage.

PASSED AND APPROVED BY THE CITY COUNCIL OF THE CITY OF ROCKWALL, TEXAS, THIS THE 8TH DAY OF SEPTEMBER, 2020.

Jim Pruitt, Mayor

Millian Maria

ATTEST:

Kristy Cole, City Secretary

APPROVED AS TO FORM:

Frank J. Garza, City Attorney

1st Reading: August 17, 2020

2nd Reading: September 8, 2020

Z2020-030: SUP for Accessory Building Ordinance No. 20-34; SUP # S-231

Exhibit 'A'
Zoning Exhibit

<u>Address:</u> 1748 Lake Breezy Drive <u>Legal Description:</u> Lot 6, Block O, Hillcrest Shores Addition



Exhibit 'B': Site Plan

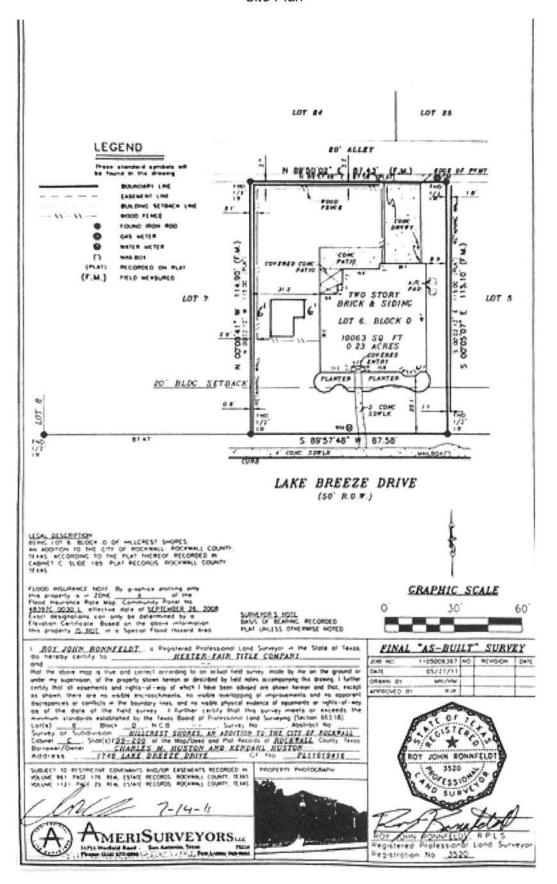


Exhibit 'B': Site Plan

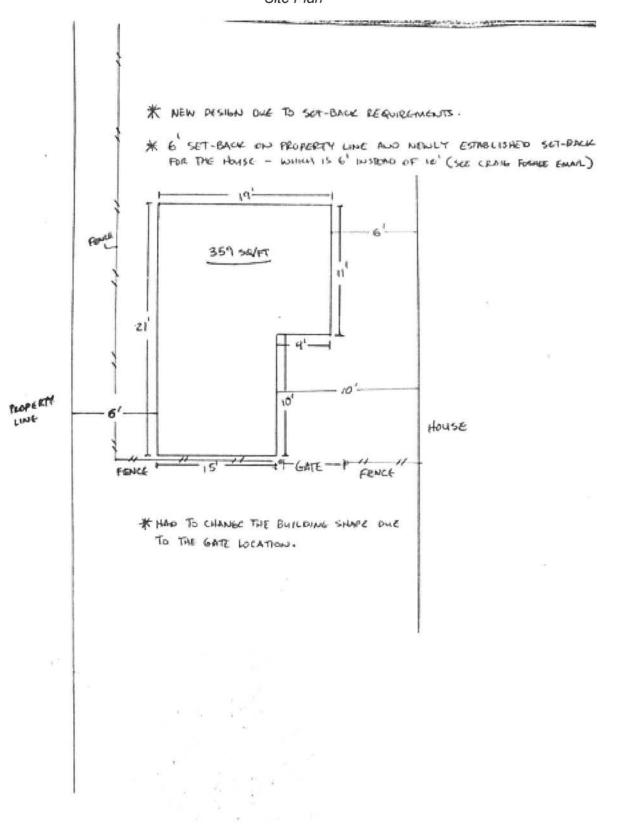


Exhibit 'C': Conceptual Building Elevations

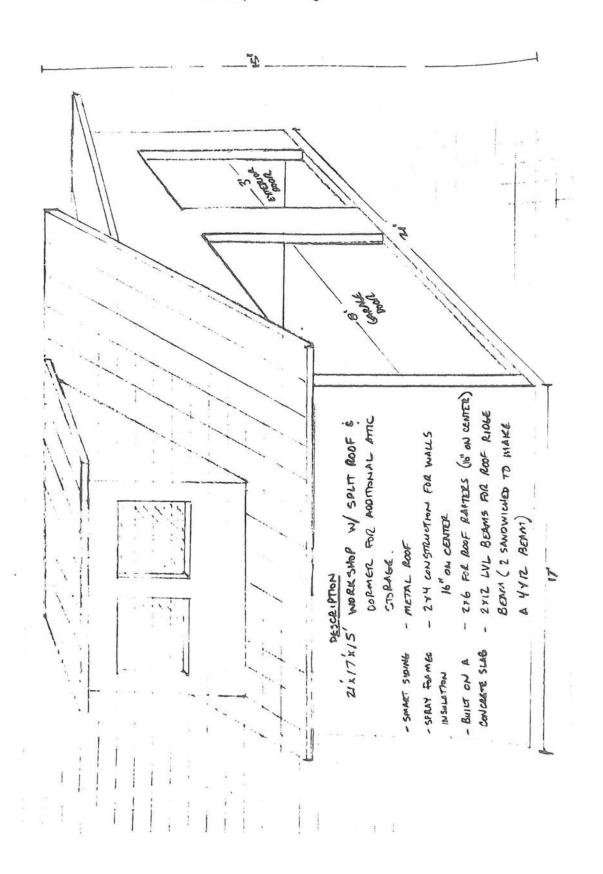
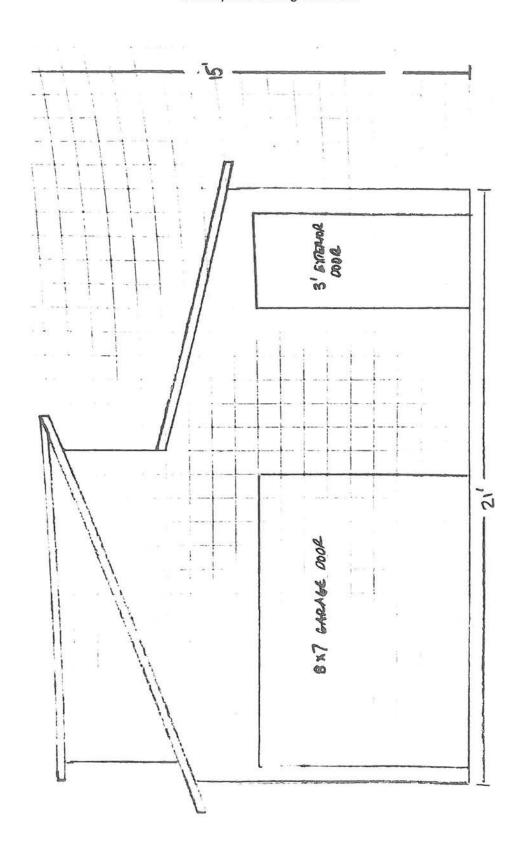


Exhibit 'C': Conceptual Building Elevations





PHONE: (972) 771-7745 • EMAIL: PLANNING@ROCKWALL.COM

TO: Mayor and City Council

DATE: August 17, 2020
APPLICANT: Mark Klecha

CASE NUMBER: Z2020-030; Specific Use Permit for an Accessory Building at 1748 Lake Breeze Drive

SUMMARY

Hold a public hearing to discuss and consider a request by Mark Klecha for the approval of a <u>Specific Use Permit (SUP)</u> for an accessory building that exceeds the maximum square footage on a 0.2297-acre parcel of land identified as Lot 6, Block O, Hillcrest Shores Addition, City of Rockwall, Rockwall County, Texas, zoned Planned Development District 11 (PD-11) for Single-Family 10 (SF-10) District land uses, addressed as 1748 Lake Breeze Drive, and take any action necessary.

BACKGROUND

The subject property was originally annexed into the City of Rockwall on February 6, 1961 by *Ordinance No. 61-02*. According to the City's historic zoning maps the subject property was zoned Multi-Family 1 (MF-1) District as of January 3, 1972. By May 16, 1983, this designation had changed to Planned Development District 11 (PD-11) [*Ordinance No. 80-13*] for Single-Family 2 (SF-2) District land uses. On June 7, 1993, *Ordinance No. 93-11* change the designation of the subject property within Planned Development District 11 (PD-11) to an area designated for Single-Family 10 (SF-10) District land uses [*Case No. PZ1993-020-01*]. The subject property was platted as Lot 6, Block O, Hillcrest Shores Addition on August 12, 1993 by *Case No. PZ1993-030-01*. According to the Rockwall Central Appraisal District (RCAD), situated on the subject property is a 2,649 SF single-family home that was constructed in 1995.

PURPOSE

The property owner and applicant -- *Mark Klecha* -- is requesting the approval of a Specific Use Permit (SUP) to permit the construction of an accessory building that exceeds the maximum square footage permitted for accessory buildings as stipulated by Subsection 07.04, *Accessory Structure Development Standards*, of Article 05, *District Development Standards*, of the Unified Development Code (UDC).

ADJACENT LAND USES AND ACCESS

The subject property is addressed as 1748 Lake Breeze Drive. The land uses adjacent to the subject property are as follows:

North:

Directly north of the subject property is an alleyway followed by the remainder of the Hillcrest Shores Subdivision, which consists of 67 single-family residential homes on 22.17-acres. Beyond this is Bayhill Drive, which is identified as a R2 (*i.e. residential, two [2] lane, roadway*) on the City's Master Thoroughfare Plan contained in the OURHometown 2040 Vision Comprehensive Plan. North of this roadway is the Hillcrest Shores, Phase 2 Subdivision, which consists of 113 single-family residential homes on 53.24-acres. All of these properties are zoned Planned Development District 11 (PD-11) for Single-Family 10 (SF-10) District land uses.

South:

Directly south of the subject property is Lake Breeze Drive, which is identified as a R2 (*i.e. residential, two [2] lane, roadway*) on the City's Master Thoroughfare Plan contained in the OURHometown Vision 2040 Comprehensive Plan. Beyond this is the remainder of the Hillcrest Shores Subdivision. South of this is the Northshore, Phase 2B Subdivision, which consists of 76 single-family residential homes on 25.04-acres. This subdivision is zoned Single-Family 10 (SF-10) District.

<u>East</u>: Directly east of the subject property is the remainder of the Hillcrest Shores Subdivision followed by N. Lakeshore Drive, which is identified as a M4D (*i.e. major collector, four [4] lane, divided roadway*) on the City's Master Thoroughfare Plan contained in the OURHometown Vision 2040 Comprehensive Plan. This area is zoned Planned Development District 11 (PD-11) for Single Family 10 (SF-10) District land uses. Beyond this is the Preserve, Phase 2 Subdivision, which consists of 82 single-family residential lots on 33.02-acres. This property is zoned Planned Development District 41 (PD-41) for Single-Family 10 (SF-10) District land uses.

Directly west of the subject property is the remainder of the Hillcrest Shores Subdivision, which is zoned Planned Development District 11 (PD-11) for Single-Family 10 (SF-10) District. Beyond this is the *Lake Ray Hubbard Takeline* followed by the corporate limits of the City of Rockwall. Beyond this is Lake Ray Hubbard.

CHARACTERISTICS OF THE REQUEST

West:

The applicant has submitted an application, letter, and drawings requesting to permit a proposed 359 SF accessory building. Per the drawings provided by the applicant the accessory building will have a pitched roof with dormer windows, and stand a total of 15-feet in height. The exterior of the accessory building will be clad in a composite siding (*i.e. smart siding*), and the roof will be constructed with standing seam metal. The proposed building will be situated on the side of the property, adjacent to the western property line, behind an existing eight (8) foot board-on-board wood fence. In addition, the applicant has stated in the provided letter that there is a mature live oak tree situated in front of the fence further impairing the view of the structure.

CONFORMANCE WITH THE CITY'S CODES

According to Subsection 07.04, Accessory Structure Development Standards, of Article 05, District Development Standards, of the Unified Development Code (UDC), the Single-Family 10 (SF-10) District allows a total of two (2) accessory buildings each being 144 SF in size or one (1) accessory building at 144 SF in size and one (1) detached garage at 625 SF in size. In addition, accessory buildings are limited to a maximum height of 15-feet and a minimum setback of three (3) feet from the rear property line and six (6) feet from the side property line. In addition, accessory buildings are required to have a minimum of six (6) feet of separation from any other primary or accessory structure. This section of the code goes on to state, "(a)ccessory buildings and structures shall be architecturally compatible with the primary structure, and be situated behind the front façade of the primary structure ... [and] (a)ccessory buildings and structures not meeting the size requirements stipulated by this section shall require a Specific Use Permit (SUP)."

STAFF ANALYSIS

In this case, the applicant's request conforms with the setback and height requirements for accessory buildings; however, the proposed size of the accessory building exceeds the maximum permissible size by 215 SF. Staff did perform a review of the aerial imagery of all of the homes in the Hillcrest Shores Subdivision (*i.e. the 67 single-family homes in the same phase as the subject property*) and determined that there does not appear to be any accessory buildings in this area of a similar size as to what the applicant is proposing. With this being said, there are covered patios and carports that appear to be of a similar size (*i.e.* ~400 SF). With regard to the letter submitted by the applicant, staff should note that a residential garage is clearly defined by Subsection 02.02(7) of Article 13, *Definitions*, of the Unified Development Code (UDC) as:

<u>Residential Garage</u>. A residential accessory building used for the storage of motor vehicles. These structures are typically attached to the primary structure; however, they may also be a detached structure.

In the applicant's case, the roll up garage door will face toward the primary structure, and be six (6) feet away from the western wall of the primary structure. This would not make it possible to pull a standard size vehicle into the structure. In addition, the structure is completely enclosed behind an eight (8) foot fence and the applicant is not providing a driveway to the structure (which is characteristic of a detached garage). Based on this staff was required to designate this structure as an accessory building, and not as a detached garage as the applicant has requested.

Staff should note that the structure will only be slightly visible from Lake Breeze Drive and that an existing tree and eight (8) foot fence will impair the view of the structure from right-of-way. With this being said, approval of a Specific Use Permit (SUP) request is a discretionary decision for the City Council pending a recommendation from the Planning and Zoning Commission.

NOTIFICATIONS

On July 23, 2020, staff mailed 100 notices to property owners and occupants within 500-feet of the subject property. Staff also notified the Hillcrest at the Shores and the Preserve Homeowner's Associations (HOA's), which are the only HOA/Neighborhood Organizations that are within 1,500-feet of the subject property participating in the Neighborhood Notification Program. Additionally, staff posted a sign on the subject property, and advertised the public hearings in the Rockwall Herald Banner as required by the Unified Development Code (UDC). At the time this report was drafted staff had received four (4) notices in favor of the applicant's request and one (1) notice opposed to the applicant's request.

CONDITIONS OF APPROVAL

If the Planning and Zoning Commission chooses to recommend approval of the applicant's request for a Specific Use Permit (SUP) for an accessory building that exceeds the maximum permissible size, then staff would propose the following conditions of approval:

- (1) The applicant shall be responsible for maintaining compliance with the operational conditions contained in the SUP ordinance and which are detailed as follows:
 - (a) The *Accessory Building* shall generally conform to the concept plan and the conceptual building elevations depicted in *Exhibits 'B'* & 'C' of the Specific Use Permit (SUP) ordinance; and
 - (b) The Accessory Building shall not exceed a maximum size of 360 SF; and
 - (c) The subject property shall not have more than one (1) accessory building.
- (2) The applicant will need to submit a letter from a structural engineer certifying that the recently built retaining wall was built to hold the weight of the proposed accessory structure, and that the retaining wall poses no structural risk to the existing three (3) foot retaining wall on the adjacent property; and
- (3) The applicant will need to apply for a building permit from the Building Inspections Department; and
- (4) Any construction resulting from the approval of this zoning change shall conform to the requirements set forth by the Unified Development Code (UDC), the International Building Code (IBC), the Rockwall Municipal Code of Ordinances, city adopted engineering and fire codes and with all other applicable regulatory requirements administered and/or enforced by the state and federal government.

PLANNING AND ZONING COMMISSION

On August 11, 2020, the Planning and Zoning Commission approved a motion to recommend approval of the Specific Use Permit (SUP) with the conditions of approval by a vote of 4-2, with Commissioners Logan and Womble dissenting and Commissioner Welch absent.



DEVELOPMENT APPLICATION

City of Rockwall Planning and Zoning Department 385 S. Goliad Street Rockwall, Texas 75087

-	STAFF USE ONLY
	PLANNING & ZON CASE NO. 22020 - 630
	NOTE: THE APPLICATION IS NOT CONSIDERED ACCEPTED BY THE
	CITY UNTIL THE PLANNING DIRECTOR AND CITY ENGINEER HAVE
	SIGNED BELOW.
	DIRECTOR OF PLANNING:
	CITY ENGINEER:

Please check the ap	ppropriate box below to indicate the type of dev	elopment request [SEI	ECT ONLY O	NE BOX]:					
[] Preliminary Pl [] Final Plat (\$30 [] Replat (\$300.0 [] Amending or I [] Plat Reinstate Site Plan Applicat [] Site Plan (\$250	100.00 + \$15.00 Acre) ¹ at (\$200.00 + \$15.00 Acre) ¹ 0.00 + \$20.00 Acre) ¹ 00 + \$20.00 Acre) ¹ Minor Plat (\$150.00) ment Request (\$100.00)	Zoning Application Fees: [] Zoning Change (\$200.00 + \$15.00 Acre) ¹ [X] Specific Use Permit (\$200.00 + \$15.00 Acre) ¹ [] PD Development Plans (\$200.00 + \$15.00 Acre) ¹ Other Application Fees: [] Tree Removal (\$75.00) [] Variance Request (\$100.00) Notes: ¹: In determining the fee, please use the exact acreage when multiplying by per acre amount. For requests on less than one acre, round up to one (1) acre							
PROPERTY INFO	DRMATION [PLEASE PRINT]								
Address	1748 LAKE BREEZE D	R. ROCKWAL	L,TX -	75,087					
Subdivision			Lot	6	Block	Φ			
General Location									
ZONING, SITE P	LAN AND PLATTING INFORMATION [PLEA	ASE PRINT]							
Current Zoning	PD-11	Current Use	RESIDE	ENTIAL					
Proposed Zoning	PD-11	Proposed Use	RESID	ENTIAL					
Acreage	Ø.23 Lots [Current]		Lots	[Proposed]					
	PLATS: By checking this box you acknowledge that due ture to address any of staff's comments by the date provided				-	to its approve			
OWNER/APPLIC	CANT/AGENT INFORMATION [PLEASE PRINT,	CHECK THE PRIMARY COM	ITACT/ORIGINA	L SIGNATURES A	RE REQUIRED	o]			
$[\chi]$ Owner	MARK KLECHA	[] Applicant							
Contact Person		Contact Person							
Address	1748 LAKE BREEZE OR.	Address							
City, State & Zip	ROCKWALL, TX 75087	City, State & Zip							
Phone	402-315-8387	Phone							
E-Mail	markklecha@hotmail.com	E-Mail							
Before me, the undersig	CATION [REQUIRED] gned authority, on this day personally appeared MARK ue and certified the following:	KLEGHA	[<i>Owner</i>] the un	dersigned, who	stated the i	nformation o			
permitted to reproduce	m the owner for the purpose of this application; all informal plication, has been paid to the City of Rockwall on this the all (i.e. "City") is authorized and permitted to provide information submitted in conjunction with	this application, if such rep		ociated or in res		ruest for publ			
	ond seal of office on this the 16th day of July Owner's Signature		* 5	NOTAL MY	RY PUBLIC STA COMM. EXP. (OTARY ID 130	TE OF TEXAS 08/28/2023			
Notary Public in	Owner's Signature Much Mediand for the State of Texas Paula Into a	lear	My Cor	mmission Expires		************			





City of Rockwall Planning & Zoning Department 385 S. Goliad Street

Planning & Zoning Department 385 S. Goliad Street Rockwall, Texas 75032 (P): (972) 771-7745 (W): www.rockwall.com The City of Rockwall GIS maps are continually under development and therefore subject to change without notice. While we endeavor to provide timely and accurate information, we make no guarantees. The City of Rockwall makes no warranty, express or implied, including warranties of merchantability and fitness for a particular purpose. Use of the information is the sole responsibility of the user.

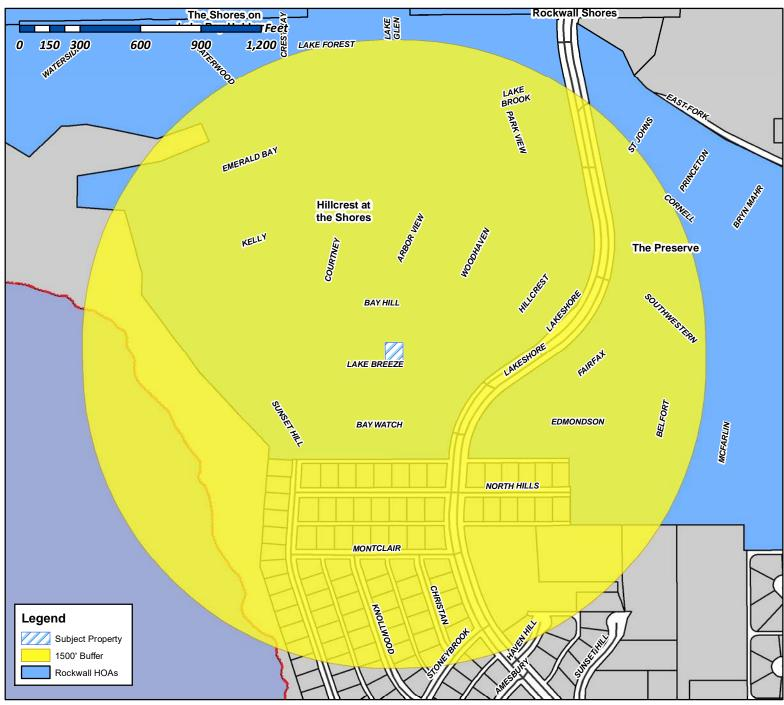




City of Rockwall

Planning & Zoning Department 385 S. Goliad Street Rockwall, Texas 75087 (P): (972) 771-7745 (W): www.rockwall.com The City of Rockwall GIS maps are continually under development and therefore subject to change without notice. While we endeavor to provide timely and accurate information, we make no guarantees. The City of Rockwall makes no warranty, express or implied, including warranties of merchantability and fitness for a particular purpose. Use of the information is the sole responsibility of the user.





Case Number: Z2020-030

Case Name: SUP for 1748 Lake Breeze Drive

Case Type: Specific Use Permit

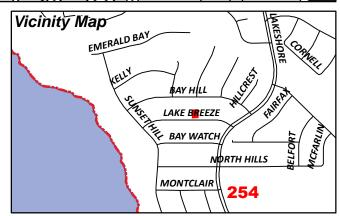
Zoning: Planned Development District 11

(PD-11)

Case Address: 1748 Lake Breeze Drive

Date Created: 7/17/2020

For Questions on this Case Call (972) 771-7745



From: <u>Gamez, Angelica</u>

Cc: Miller, Ryan; Gonzales, David; Henry Lee
Subject: Neighborhood Notification Program
Date: Tuesday, July 21, 2020 10:14:35 AM
Attachments: HOA Map (07.17.2020).pdf

Public Notice (07.20.2020).pdf

HOA/Neighborhood Association Representative:

Per your participation in the <u>Neighborhood Notification Program</u>, you are receiving this notice to inform your organization that a zoning case has been filed with the City of Rockwall that is located within 1,500-feet of the boundaries of your neighborhood. As the contact listed for your organization, you are encouraged to share this information with the residents of your subdivision. Please find the attached map detailing the property requesting to be rezoned in relation to your subdivision boundaries. Additionally, below is the summary of the zoning case that will be published in the Rockwall Herald Banner on <u>Friday</u>, <u>July 31</u>, <u>2020</u>. The Planning and Zoning Commission will hold a public hearing on <u>Tuesday</u>, <u>August 11</u>, <u>2020 at 6:00 PM</u>, and the City Council will hold a public hearing on <u>Monday</u>, <u>August 17</u>, <u>2020 at 6:00 PM</u>. Both hearings will take place at 6:00 PM at City Hall, 385 S. Goliad, Rockwall, TX 75087.

All interested parties are encouraged to submit public comments via email to Planning@rockwall.com at least 30 minutes in advance of the meeting. Please include your name, address, and the case number your comments are referring to. These comments will be read into the record during each of the public hearings. Additional information on all current development cases can be found on the City's website:

https://sites.google.com/site/rockwallplanning/development/development-cases.

Z2020-030: SUP for an Accessory Building at 1748 Lake Breeze Drive
Hold a public hearing to discuss and consider a request by Mark Klecha for the approval of a <u>Specific Use Permit (SUP)</u> for an accessory building that exceeds the maximum square footage on a 0.2297-acre parcel of land identified as Lot 6, Block O, Hillcrest Shores Addition, City of Rockwall, Rockwall County, Texas, zoned Planned Development District 11 (PD-11) for Single-Family 10 (SF-10) District land uses, addressed as 1748 Lake Breeze Drive, and take any action necessary.

Thank you,

Angelica Gamez

Planning & Zoning Coordinator City of Rockwall 972.771.7745 Office 972.772.6438 Direct http://www.rockwall.com/planning/

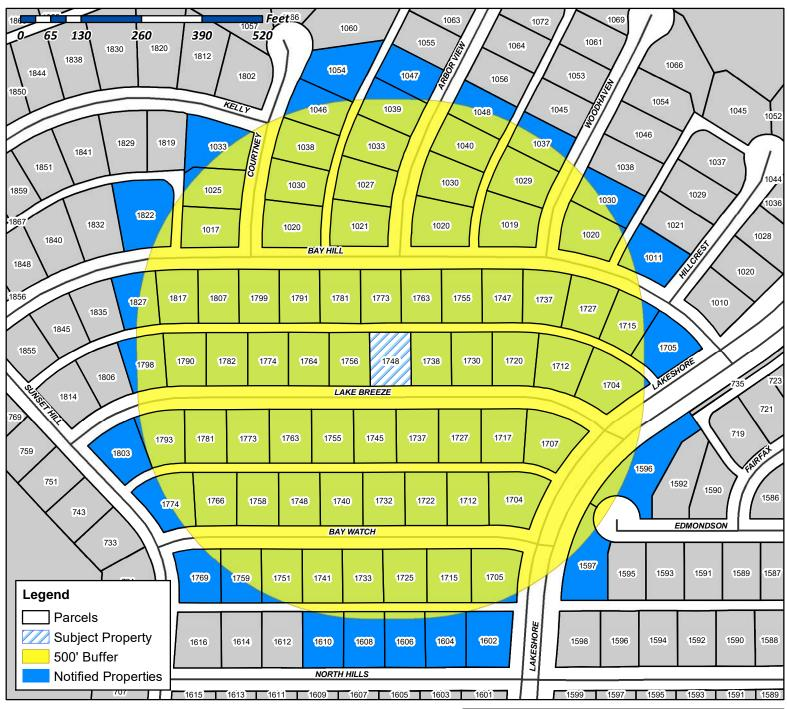
This email was scanned by Bitdefender



City of Rockwall

Planning & Zoning Department 385 S. Goliad Street Rockwall, Texas 75087 (P): (972) 771-7745 (W): www.rockwall.com The City of Rockwall GIS maps are continually under development and therefore subject to change without notice. While we endeavor to provide timely and accurate information, we make no guarantees. The City of Rockwall makes no warranty, express or implied, including warranties of merchantability and fitness for a particular purpose. Use of the information is the sole responsibility of the user.





Case Number: Z2020-030

Case Name: SUP for 1748 Lake Breeze Drive

Case Type: Specific Use Permit

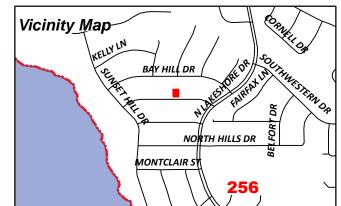
Zoning: Planned Development District 11

(PD-11)

Case Address: 1748 Lake Breeze Drive

Date Created: 7/22/2020

For Questions on this Case Call (972) 771-7745



CURRENT RESIDENT	ANDERSON SALLY LESIL & STEVE	CURRENT RESIDENT		
1011 HILLCREST	1017 COURTNEY CIRCLE	1019 WOODHAVEN		
ROCKWALL, TX 75087	ROCKWALL, TX 75087	ROCKWALL, TX 75087		
DORN KEITH	SANDMAN DAVID & VALERIE	HAUER MELVIN C & VIRGINIA L		
1020 ARBOR VIEW PL	1020 COURTNEY CIR	1020 WOODHAVEN CIRCLE		
ROCKWALL, TX 75087	ROCKWALL, TX 75087	ROCKWALL, TX 75087		
LOGAN WINFRED BART & TRACEY 1021 ARBOR VIEW PL ROCKWALL, TX 75087	MAURHOFF MARGARET L AND MICHAEL J VEREB 1025 COURTNEY CIRCLE ROCKWALL, TX 75087	WEBER MATTHEW J AND THERESA M 1027 ARBOR VIEW PL ROCKWALL, TX 75087		
BEUSELING JOHN MARTIN & GLORIA LYNN	BENAVIDES RAPHAEL G & MARY A	MULLINAX STEVE WAYNE & DEBBIE S		
1029 WOODHAVEN CIR	1030 ARBOR VIEW PL	1030 COURTNEY CIR		
ROCKWALL, TX 75087	ROCKWALL, TX 75087	ROCKWALL, TX 75087		
CORRIGAN DERRICK & STEFANIE	ABRAMSKY SAMUEL & CHRISTI	FLEMING ERIC AND DEIDRE		
1030 WOODHAVEN CIRCLE	1033 ARBOR VIEW PL	1033 COURTNEY CIR		
ROCKWALL, TX 75087	ROCKWALL, TX 75087	ROCKWALL, TX 75087		
WARD PATRICK C	BEATY SUSAN J	CURRENT RESIDENT		
1037 WOODHAVEN CIRCLE	1038 COURTNEY CR	1039 ARBOR VIEW		
ROCKWALL, TX 75087	ROCKWALL, TX 75087	ROCKWALL, TX 75087		
MAY RICHARD A & LISA A	SMETANA JOSEPH JR & ANGEL P	RESTER J TREVER & MICHELLE		
1040 ARBOR VIEW PL	1046 COURTNEY CIR	1047 ARBOR VIEW PL		
ROCKWALL, TX 75087	ROCKWALL, TX 75087	ROCKWALL, TX 75087		
PETTIT PAUL & PAMELA	WRIGHT LARRY G & JENNIFER	MATHIAS ERIC J & ROBIN A		
1048 ARBOR VIEW PL	1054 COURTNEY CIRCLE	1514 MALLARD HVN		
ROCKWALL, TX 75087	ROCKWALL, TX 75087	SAN ANTONIO, TX 78260		
SUCHAND HAROLD A AND SUSAN W	JONES LALANII	CURRENT RESIDENT		
1596 EDMONDSON TR	1597 EDMONDSON TRAIL	1602 NORTH HILLS		
ROCKWALL, TX 75087	ROCKWALL, TX 75087	ROCKWALL, TX 75087		
KLUTTS BEN A JR & JULIE C	CURRENT RESIDENT	WATSON MATTHEW W & JAMIE D		
1604 N HILLS DR	1604 NORTH HILLS	1606 NORTH HILLS DRIVE		
ROCKWALL, TX 75087	ROCKWALL, TX 75087	ROCKWALL, TX 75087		

CONNALLY DAVID & VICKIE	CONFIDENTIAL	BAUCHMAN NANCY
1608 N HILLS DR	1610 NORTH HILLS DRIVE	16631 MALCOLM LN
ROCKWALL, TX 75087	ROCKWALL, TX 75087	YORBA LINDA, CA 92886
JOHNSON CLARENCE R & CASANDRA L	CURRENT RESIDENT	LYNCH CHRISTOPHER J
1704 BAY WATCH DR	1704 LAKE BREEZE	1705 BAY WATCH DRIVE
ROCKWALL, TX 75087	ROCKWALL, TX 75087	ROCKWALL, TX 75087
RYAN JEFFREY & DARLA	CONFIDENTIAL	PAULSEN LOGAN & BRANDI A
1705 BAYHILL DR	1707 LAKE BREEZE DRIVE	1712 BAY WATCH DRIVE
ROCKWALL, TX 75087	ROCKWALL, TX 75087	ROCKWALL, TX 75087
VAUGHN STEPHEN MICHAEL 1712 LAKE BREEZE DR ROCKWALL, TX 75087	WHITAKER MARTIN & DORIS 1715 BAY WATCH DR ROCKWALL, TX 75087	REPMAN MARK & MICHELLE BASTIDAS 1715 BAYHILL DR ROCKWALL, TX 75087
SIMPSON RODNEY KEITH	PEDDIE STACIE	KEETON KENNETH W & REBECCA
1717 LAKE BREEZE DR	1720 LAKE BREEZE DRIVE	1722 BAY WATCH DR
ROCKWALL, TX 75087	ROCKWALL, TX 75087	ROCKWALL, TX 75087
HIETBRINK BERNARD D & MELISSA L	CURRENT RESIDENT	KETON JAMES H & JEANNETTE S
1725 BAY WATCH DR	1727 BAY HILL	1727 LAKE BREEZE DR
ROCKWALL, TX 75087	ROCKWALL, TX 75087	ROCKWALL, TX 75087
HIGGINS BRADLEY STEPHEN AND AMANDA JO BURT HIGGINS 1730 LAKE BREEZE DR ROCKWALL, TX 75087	CURRENT RESIDENT 1732 BAY WATCH ROCKWALL, TX 75087	WHALIN GREGORY L & TERRI B 1733 BAY WATCH DR ROCKWALL, TX 75087
LOCKWOOD CHARLES DOUGLAS	BOWEN RONALD L & DEANNA K	BYROM JOHNNY R & LYNETTE
1737 BAYHILL DR	1737 LAKE BREEZE DR	1738 LAKE BREEZE DR
ROCKWALL, TX 75087	ROCKWALL, TX 75087	ROCKWALL, TX 75087
TUBBS LAJUAN C 1740 BAY WATCH DR ROCKWALL, TX 75087	LANZONE FAMILY LIVING TRUST CHRIS A LANZONE AND DIANE M LANZONE- TRUSTEES 1741 BAY WATCH DRIVE ROCKWALL, TX 75087	GEHRING CAROLYN S 1745 LAKE BREEZE DR ROCKWALL, TX 75087
BRADLEY TAMMY JEAN	SISKA JAMES W & RITA F	KLECHA MARK AND ANGELA
1747 BAY HILL DR	1748 BAY WATCH DR	1748 LAKE BREEZE DR
ROCKWALL, TX 75087	ROCKWALL, TX 75087	ROCKWALL, TX 75087

AKARD ARTHUR F & DANA D 1751 BAY WATCH DR ROCKWALL, TX 75087 THOMPSON RONALD G & CAROLYN E 1755 BAYHILL DR ROCKWALL, TX 75087 BARKER MARK A 1755 LAKE BREEZE DR ROCKWALL, TX 75087

BOONE WILLIAM R JR & KYOKO N 1756 LAKE BREEZE DR ROCKWALL, TX 75087 CURRENT RESIDENT 1758 BAY WATCH ROCKWALL, TX 75087 WITTIG MILTON G & CYNTHIA J 1759 BAY WATCH DR ROCKWALL, TX 75087

LOWNDES ROBERT 1763 BAYHILL DR ROCKWALL, TX 75087 LONDON REV TR 1763 LAKE BREEZE DR ROCKWALL, TX 75087

CURRENT RESIDENT 1764 LAKE BREEZE ROCKWALL, TX 75087

CURRENT RESIDENT 1766 BAY WATCH ROCKWALL, TX 75087 JACOBSON BRUCE ALLEN & MARGARET 1769 BAY WATCH DR ROCKWALL, TX 75087 SMITH JAMES & JULIE 1773 BAYHILL DR ROCKWALL, TX 75087

MEYN RICHARD B & CATHERINE MEYN FAMILY TRUST 1773 LAKE BREEZE DR ROCKWALL, TX 75087

HAMILTON DOUGLAS C & JANET K 1774 BAY WATCH DR ROCKWALL, TX 75087 GUZMAN PATRICIA MARGARITA & THANH NGUYEN HOANG 1774 LAKE BREEZE DRIVE ROCKWALL, TX 75087

MOORE KERMIT T & GWENDOLYN R 1781 BAYHILL DR ROCKWALL, TX 75087 PERALES LIVING TRUST 1781 LAKE BREEZE DRIVE ROCKWALL, TX 75087 HOLCOMB RICHARD & KATHY 1782 LAKE BREEZE DR ROCKWALL, TX 75087

CURRENT RESIDENT 1790 LAKE BREEZE ROCKWALL, TX 75087

BARBER TRUMAN JOSEPH & BARBARA 1791 BAYHILL DR ROCKWALL, TX 75087 KING DOROTHY 1793 LAKE BREEZE DRIVE ROCKWALL, TX 75087

DAVENPORT JAMES & MARYBETH 1798 LAKE BREEZE DR ROCKWALL, TX 75087 VESTAL JEANETTE & ALSON 1799 BAYHILL DR ROCKWALL, TX 75087 CURRENT RESIDENT 1803 LAKE BREEZE ROCKWALL, TX 75087

CURRENT RESIDENT 1807 BAY HILL ROCKWALL, TX 75087 DAVIS JIMMY GOLAN AND TATIANA KAPOUSTINA-DAVIS 1817 BAYHILL DRIVE ROCKWALL, TX 75087

CURRENT RESIDENT 1822 BAY HILL ROCKWALL, TX 75087

KHABAZ ALLEN BLEEDO 1827 BAYHILL DR ROCKWALL, TX 75087 REED LARRY K 18333 ROE HAMPTON #323 DALLAS, TX 75252 LAZY DALE PARTNERS LP 202 N SAN JACINTO ST ROCKWALL, TX 75087 AMERICAN HOMES 4 RENT PROPERTIES TWO LLC 30601 AGOURA ROAD SUITE 200 AGOURA HILLS, CA 91301

CUTLER ELDON GEORGE & THALIA LONE 40161 E 179TH STREET KINGSVILLE, MO 64061 VILLARREAL GLORIA M & JOSE C 4914 W 106TH ST OAK LAWN, IL 60453

OH SINEUI 5050 QUORUM DRIVE SUITE 610 DALLAS, TX 75254 MATSUMOTO SHINTARO C/O OPEN HOUSE CO. LTD 5050 QUORUM DRIVE SUITE 610 DALLAS, TX 75254 OPEN HOUSE TEXAS REALTY & INVESTMENTS LLC 5050 QUORUM DRIVE SUITE 120 DALLAS, TX 75254

CRETTI DANIEL AND MARTHA TRUST 550 S SILVERADO WAY ANAHEIM, CA 92807 WILLIS RUTH HAYNES 6168 PRESTONDELL DR DALLAS, TX 75240 BREEN ROBERT AND LAURA 661 JUSTIN RD ROCKWALL, TX 75087

TOM MANLEY PROPERTIES INC 915 SUNSET HILL DRIVE ROCKWALL, TX 75087 Property Owner and/or Resident of the City of Rockwall:

You are hereby notified that the City of Rockwall Planning and Zoning Commission and City Council will consider the following application:

Case No. Z2020-030: SUP for an Accessory Building at 1748 Lake Breeze Drive

Hold a public hearing to discuss and consider a request by Mark Klecha for the approval of a Specific Use Permit (SUP) for an accessory building that exceeds the maximum square footage on a 0.2297-acre parcel of land identified as Lot 6, Block O, Hillcrest Shores Addition, City of Rockwall, Rockwall County, Texas, zoned Planned Development District 11 (PD-11) for Single-Family 10 (SF-10) District land uses, addressed as 1748 Lake Breezy Drive, and take any action necessary.

For the purpose of considering the effects of such a request, the Planning and Zoning Commission will hold a public hearing on Tuesday, August 11, 2020 at 6:00 PM, and the City Council will hold a public hearing on Monday, August 17, 2020 at 6:00 PM. These hearings will be held in the City Council Chambers at City Hall, 385 S. Goliad Street.

As an interested property owner, you are invited to attend these meetings. If you prefer to express your thoughts in writing please return the form to:

Ryan Miller

Rockwall Planning and Zoning Dept. 385 S. Goliad Street Rockwall, TX 75087

You may also email your comments to the Planning Department at planning@rockwall.com. If you choose to email the Planning Department please include your name and address for identification purposes.

Your comments must be received by Monday, August 17, 2020 at 4:00 PM to ensure they are included in the information provided to the City Council.

> **USE THIS QR CODE** TO GO DIRECTLY

TO THE WEBSITE

Sincerely,

Ryan Miller, AICP Director of Planning & Zoning

MORE INFORMATION ON THIS CASE CAN BE FOUND AT: https://sites.google.com/site/rockwallplanning/development/development-cases
PLEASE RETURN THE BELOW FORM
Case No. Z2020-030: SUP for an Accessory Building at 1748 Lake Breeze Drive
Please place a check mark on the appropriate line below:
☐ I am in favor of the request for the reasons listed below.
☐ I am opposed to the request for the reasons listed below.
Name:
Address:

Tex. Loc. Gov. Code, Sec. 211.006 (d) If a proposed change to a regulation or boundary is protested in accordance with this subsection, the proposed change must receive, in order to take effect, the affirmative vote of at least three-fourths of all members of the governing body. The protest must be written and signed by the owners of at least 20 percent of either: (1) the area of the lots or land covered by the proposed change; or (2) the area of the lots or land immediately adjoining the area covered by the proposed change and extending 200 feet from that area.

PLEASE SEE LOCATION MAP OF SUBJECT PROPERTY ON THE BACK OF THIS NOTICE

Zoning & Specific Use Permit Input Form

Case Number * Please provide the Case Reference Number of the Zoning or Specific Use Permit (SUP) request that you are providing input on (Example:	
Z2019-001).	
Z2020_030	
Please place a check mark on the appropriate line below: *	
✓ I am in favor of the request.	
I am in opposition to the request.	
Please provide any additional information concerning your support or opposition to the request.	
It does not cause any problems in our neighborhood.	
Respondent Information	
Please provide your information.	
First Name *	
William and Kyoko	
Last Name *	
Boone	

Addr	ake Breeze Dr	
City '	all	
State	*	
Zip C	ode *	
	Address * ne@hotmail.com	
	e Number 1-2988	

Please check all that apply: *				
✓ I live nearby the proposed Zoning or Specific Use Permit (SUP) request.				
I work nearby the proposed Zoning or Specific Use Permit (SUP) request.				
I own property nearby the proposed Zoning or Specific Use Permit (SUP) request.				
I own a business nearby the proposed Zoning or Specific Use Permit (SUP) request.				
Other:				
How did you hear about this Zoning or Specific Use Permit (SUP) request? *				
I received a property owner notification in the mail.				
I read about the request on the City's website.				
I saw a zoning sign on the property.				
I read about the request in the Rockwall Herald Banner.				
My neighbors told me about the request.				
Other:				

This content is neither created nor endorsed by Google.

Google Forms

Case No. Z2020-030: SUP for an Accessory Building at 1748 Lake Breeze Drive Please place a check mark on the appropriate line below: ☐ I am in favor of the request for the reasons listed below. am opposed to the request for the reasons listed below. See attached explaintion of Request to berry. ARTHUR Akend 1751 Bay Watch, Rackwell, Ty 750087 Name:

Tex. Loc. Gov. Code, Sec. 211.006 (d) If a proposed change to a regulation or boundary is protested in accordance with this subsection, the proposed change must receive, in order to take effect, the affirmative vote of at least three-fourths of all members of the governing body. The protest must be written and signed by the owners of at least 20 percent of either. (1) the area of the lots or land covered by the proposed change; or (2) the area of the lots or land immediately adjoining the area covered by the proposed change and extending 200 feet from that area.

Address:

PLEASE SEE LOCATION MAP OF SUBJECT PROPERTY ON THE BACK OF THIS NOTICE

To: Mr. Ryan Miller

Rockwall Planning and Zoning Dept.

385 South Goliad Street Rockwall, Texas 75087

From Arthur Akard

1751 Bay Watch Drive Rockwall, Texas 75087

Ref: Case No, Z2020-030: SUP for an Accessory Building at 1748 Lake Breeze Drive

I would like to register my opposition to the zoning variance request for an accessory building at 1748 Lake Breeze Drive, Rockwall, Texas 75087. Such a structure would be visible from the street as well as from the neighboring houses and it would detract from the overall appearances of the neighborhood. Additionally, it could very well block views of Lake Ray Hubbard for many of the surrounding house which people paid a premium to live in this neighborhood for. But most concerning it it would cause a decrease in the value of the surrounding houses due to negative aesthetic impact on the neighborhood. This in turn would mean reduced revenue for the county and school district via property taxes. Please deny the request.

If you have any questions or need clarification on my position, please feel free to mail me at the above address.

Arthur Akard

Property Owner and/or Resident of the City of Rockwall:



You are hereby notified that the City of Rockwall Planning and Zoning Commission and City Council will consider the following application:

Case No. Z2020-030: SUP for an Accessory Building at 1748 Lake Breeze Drive

Hold a public hearing to discuss and consider a request by Mark Klecha for the approval of a Specific Use Permit (SUP) for an accessory building that exceeds the maximum square footage on a 0.2297-acre parcel of land identified as Lot 6, Block O, Hillcrest Shores Addition, City of Rockwall, Rockwall County, Texas, zoned Planned Development District 11 (PD-11) for Single-Family 10 (SF-10) District land uses, addressed as 1748 Lake Breezy Drive, and take any action necessary.

For the purpose of considering the effects of such a request, the Planning and Zoning Commission will hold a public hearing on <u>Tuesday, August 11, 2020 at 6:00 PM</u>, and the City Council will hold a public hearing on <u>Monday, August 17, 2020 at 6:00 PM</u>. These hearings will be held in the City Council Chambers at City Hall, 385 S. Goliad Street.

As an interested property owner, you are invited to attend these meetings. If you prefer to express your thoughts in writing please return the form to:

Ryan Miller

Rockwall Planning and Zoning Dept. 385 S. Goliad Street Rockwall, TX 75087

You may also email your comments to the Planning Department at planning@rockwall.com. If you choose to email the Planning Department please include your name and address for identification purposes.

Your comments must be received by <u>Monday, August 17, 2020 at 4:00 PM</u> to ensure they are included in the information provided to the City Council.

Sincerely,

Ryan Miller, AICP Director of Planning & Zoning

PLEASE RETURN THE BELOW FORM

MORE INFORMATION ON THIS CASE CAN BE FOUND AT: https://sites.google.com/site/rockwallplanning/development/development-cases

Tex. Loc. Gov. Code, Sec. 211.006 (d) If a proposed change to a regulation or boundary is protested in accordance with this subsection, the proposed change must receive, in order to take effect, the affirmative vote of at least three-fourths of all members of the governing body. The protest must be written and signed by the owners of at least 20 percent of either: (1) the area of the lots or land covered by the proposed change; or (2) the area of the lots or land immediately adjoining the area covered by the proposed change and extending 200 feet from that area.

PLEASE SEE LOCATION MAP OF SUBJECT PROPERTY ON THE BACK OF THIS NOTICE

USE THIS QR CODE TO GO DIRECTLY

TO THE WEBSITE

Case No. Z2020-030: SUP for an Accessory Building at 1748 Lake Breeze Drive

Please place a check mark on the appropriate line below:

I am in favor of the request for the reasons listed below.

\(\sum_{\text{l am opposed}}\) I am opposed to the request for the reasons listed below.

So long as the construction meets safety & industry standards, the property should be authorized for in Accessory Building. It's Their proporty and than should have the right to develop or build os the land.

Name: ROBIN & ERIC MATHIAS

Address: 1011 HILLCREST GR ROCKWAY TX 78087

Tex. Loc. Gov. Code, Sec. 211.006 (d) If a proposed change to a regulation or boundary is protested in accordance with this subsection, the proposed change must receive, in order to take effect, the affirmative vote of at least three-fourths of all members of the governing body. The protest must be written and signed by the owners of at least 20 percent of either: (1) the area of the lots or land covered by the proposed change; or (2) the area of the lots or land immediately adjoining the area covered by the proposed change and extending 200 feet from that area.

PLEASE SEE LOCATION MAP OF SUBJECT PROPERTY ON THE BACK OF THIS NOTICE

Case No. Z2020-030: SUP for an Accessory Building at 1748 Lake Breeze Drive

Please place a check mark on the appropriate line below:

am in favor of the request for the reasons listed below.

☐ I am opposed to the request for the reasons listed below.

A new cedar Sence how been installed at the war of the property, so the new structure will not be very visible from the front street or near alley way

Name:

Trumped Joseph Bisriptic

1791 Bisy Hice Die. Nochwell, TX 75087

Tex. Loc. Gov. Code, Sec. 211.006 (d) If a proposed change to a regulation or boundary is protested in accordance with this subsection, the proposed change must receive, in order to take effect, the affirmative vote of at least three-fourths of all members of the governing body. The protest must be written and signed by the owners of at least 20 percent of either: (1) the area of the lots or land covered by the proposed change; or (2) the area of the lots or land immediately adjoining the area covered by the proposed change and extending 200 feet from that area.

PLEASE SEE LOCATION MAP OF SUBJECT PROPERTY ON THE BACK OF THIS NOTICE

To the Committee Board,

Thank You for taking the time to consider my special use permit application. I wanted to write to the board to explain my situation in hopes that it will answer any questions you may have on my project.

A quick background on what I am trying to do. I have been completing multiple home improvement projects around my home while I have the down time with the current pandemic situation; a new fence and an added driveway to be exact. During a pre-pour concrete inspection, I asked the Rockwall City Inspector to take a look at a potential location in my yard for a detached garage/workshop to get his inputs on what the requirements would be to build it. Because my yard has a drastic slope to it, he said this location would require an addition of a retaining wall and a concrete slab. He explained the property line set backs and how far the structure would need to be from our home. As well as all the precautions for underground water, sewer, gas and electric, which I had the city come out and inspect before I began the project. The inspector also showed me where to find additional information for specific permit requirements on the Rockwall website, which is what I have used as a template to start my project.

Armed with this knowledge I pulled permits for the retaining wall and concrete slab, all of which were approved by the city. That work is now complete and can be seen in the attached photos. I am finishing up the stone veneer around my concrete retaining wall and plan to have the final inspection done upon completion of the stonework. The concrete slab is also complete and has been finalized by the city. I have been fully transparent about my intentions to build this structure and have asked many questions along the way to ensure I was doing it according to city requirements. It wasn't until now that anyone mentioned the square footage limitations I was going to run into.

Fast forward to now. I applied for the permit to begin building the structure and this is where things took a surprise turn for my project. This is technically a detached garage, which affords me up to a 625 sq/ft structure per the city permit requirements. However, I was told in order to permit it as a detached garage, I would need a 12' wide driveway poured to the garage door (which is not mentioned anywhere on the "City of Rockwall Permit Requirements for Residential Portable, Accessory Buildings, Detached Garages and Carports" page). Due to the location of the structure on my property (see attached site plot), it would not be feasible or aesthetically pleasing to pour that much concrete through my backyard. So because of that one requirement, I must permit this

structure as an accessory building, which now forces me to limit the size of the building to 144 sq/ft. My structure will be approximately 360 sq/ft (see attached plan drawings). So I find myself in a sort of play on words where one allows me to build the structure while also requiring a lot of concrete and the other limits the square footage of the structure. This is why my application is in front of you today. If I wanted to pour a driveway through my backyard, I could technically get a detached garage permit and be able to build the structure without a special use permit. However, that would be cost prohibitive and quite frankly, not at all appealing for my back yard. I would think we can all agree on that?

Having said all of that, please allow me to explain how this structure will be an improvement to my property and all of the precautions I have taken to ensure my neighbors and the location of the structure have been taken into account. I have spoken to my neighbor on that side of my property about my plans and what I am doing. They fully support it and are even willing to sign a letter, if needed, to help this process along. My property also has two large oak trees located in front of and behind where this structure will be built (see attached photos) and they will block the majority of the structure from both the street and alley view. I also have a brand new 8' fence to block it from view as much as it can. I designed the structure to tie in with the architectural elements of our home so that it will not be an eyesore to the neighborhood.

I am asking for your consideration and approval of this permit. I began this project based on the information given to me by the Rockwall City Inspector and the information presented on the Rockwall website for permit requirements. I made large financial decisions based on that information and now find myself in this conundrum of what appears to be, in my opinion, a technicality on words vaguely defining what a structure is and the subsequent surrounding requirements that aren't completely defined on the permit requirements page (i.e. detached garage vs accessory building). At this point I have invested over \$7,000 dollars to build the retaining wall and the concrete slab for this structure. To be denied this special use permit at this point would be very unfortunate and put me in a tough situation.

I am hopeful that you will see my due diligence in using the city professionals and resources prior to beginning this project. I am asking for your help to see this project to its completion.

Again, Thank You for your time and consideration on this matter. If you have any questions or need more information, please contact me at (402) 315-8387 or markklecha@hotmail.com.

Warm Regards,

May Much

CITY OF ROCKWALL PERMIT REQUIREMENTS FOR RESIDENTIAL PORTABLE, ACCESSORY BUILDINGS, DETACHED GARAGES & CARPORTS.

A permit is required to erect portable or accessory buildings, detached garages and carports. Requirements are as follows:

- 1. Permit application
- 2. Site plan or property Survey showing the location, size of the building (length, width, height), and the setbacks (distance) from the property line(s) and other structures on the property.
- 3. Buildings with concrete slabs will require two inspections & should not be located over a gas line. Buildings with electrical, Plumbing or mechanical need to be inspected before covered, such as with sheet-rock.
- 4. The permit fee is based on the square footage. .

SUBSECTION 7.04: ACCESSORY STRUCTURE DEVELOPMENT STANDARDS

		Accessory Structures & Accessory Buildings					160		
Accessory Structure Development Standards Zoning Districts or Accessory Structure Type		Single Family Estate 1.5 (SFE-1.5) District	Single Family Estate 2.0 (SFE-2.0) District	Single Family Estate 4.0 (SFE-4.0) District	All Other Single Family Zoning Districts (i.e. SF-7, SF-8.4, SF-10, SF-16 &	Two Family (2F) District	Portable Accessory Building 0 SF - 120 SF 8	Detached Garage	Carports 788
Developme	ent Standards □	ω ← .	s 5	N 4.	₹ N IS				
	Accessory Structures or Specific Accessory Structure	2 ²	2 ²	2 ²	2	1	1	1	1
Maximum	SF of Accessory Structure	1,000 ²	1,000 ²	1250 ²	1446	100	120	625	500
	Rear (Feet)	10	10	10	3	3	3	10	10
Minimum Setbacks	Rear w/ Alleyway (Feet)	20 ⁴	20 ⁴	20 ⁴	3	3	3	200	20
Min	Side (Feet)	See Zoning District	See Zoning District	See Zoning District	See Zoning District	3	3	See Zoning District	See Zoning District
Between E	Buildings (Feet)	10	10	10	6	3	3	10	10
Building H	eight (Feet)	15	15	15	15	10	10	15	15

ADDITIONAL REQUIREMENTS:

- Accessory buildings and accessory structures shall be accessory to a residential use and located on the same lot. Unless stipulated above, only two (2) accessory structures are permitted per single-family lot; excluding carports that are integrated into the main accessory structure.
 - If more than one (1) accessory building is proposed or if an accessory building, 625 SF or less, is existing then the maximum accessory building that can be constructed is 400 SF. If there is an existing accessory building greater than 625 SF no additional accessory buildings or structures are permitted.
- Accessory buildings and structures shall be architecturally compatible with the primary structure, and be situated behind the front façade of the primary structure.
- If the accessory building does not have garage doors facing the alleyway the setback is the same as the base zoning district.
- Accessory buildings and structures not meeting the size requirements stipulated by the section shall require a Specific Use Permit (SUP).
- 6: Each property shall be permitted one (1) detached garage up to 625 SF and one (1) accessory building up to 144 SF.
 7: In residential districts, carports must be open on at least two (2) sides, architecturally integrated into the primary structure, and be located 20-feet behind the corner of the front façade and meet the garage setback adjacent to an alley. Porte-cocheres are not considered carports, and are allowed,
 - if they are attached and integral with the design of the house.

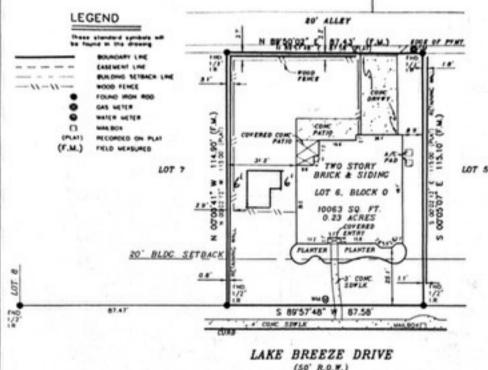
 Two (2) story accessory buildings or structures shall be prohibited.
 - Shall include a minimum of one (1) garage bay door large enough to pull a standard size motor vehicle through.

* NO MENTION OF REQUIRED 12 FOOT DRIVEWAY TO QUALIFY AS A "DETACHED GARAGE"

* NOTE 5 IS SORT OF HIDDEN AND NOTE 6 MAKES IT APPEAR THAT I WAS METTING THE

INTENT WITH MY STRUCTURE.

LOT 25



(50' R.O.W.)

LEGAL DESCRIPTION
BENC TOT 6. BLOCK O OF HILLOREST SHORES,
AN ADDREST TO THE CITY OF ROCKHILL ROCKHILL COUNTY,
TEXAS, ACCORDING TO THE PLAT THEREOF RECORDED IN
CABINET C. SLIGE 199, PLAT RECORDS, ROCKHILL COUNTY,
TEXAS,

FLOOD INSURANCE NOTE: By graphics shalling only, the property is in 20NE. It is not the Flood Insurance Right Map. Community Provide No. 2552NC 2000 L. effective date of SEPTLABER 26, 200 Cast designations can only be determined by a Cleantin Certificate. Besed on the above information, this property JS 2001, in a Special Flood Hissard Area

SUPPLYOR'S HOTE MICORDED PLAT UNLESS OTHERWISE NOTED GRAPHIC SCALE 30

do hereby certify to	OT. a Registered Professional Land Surveyor in the State of Texas. HEXTER-FAIR TITLE COMPANY
and	
under my supervision, of the proper centify that all essements and re-	correct occording to an actual field survey, made by me on the ground or only shawn hereon or described by faild nature accompanying this deserts, I further plate of many which I have been advised are shown hereon and that, except encreachments, no visible overlapping of impresements and no apparent
	boundary lines, and no visible physical evidence of equaments or rights-of-web
on of the dole of the field	survey. I further certify that this survey meets or exceeds the
minimum standards established	by the feves Board of Professional Land Surveying (Section 66318).
	Q NCB Survey No Abstract No

Survey or Supportion MILICREST SHORES, AN ADDITION TO THE CITY OF ROCKESLL Colons C. Scotland 222 of the Stop Deed and Pad Second of ROCKESLL County, Level Barrows Colons C. CHARLES M. MUSTON AND RENDANT MUSTON AND COLO SUBJECT TO RESTRICTIVE COVENINGS MICHORIS RECORDED IN VISUAL 941, PACE THE REAL ESTATE RECORDS, ROCHMAL COUNTY, TEXAS VISUAL 1121, PACE 25, REAL ESTATE RECORDS, ROCHMAL COUNTY, TEXAS

7-14-11 MERISURVEYORS LLC



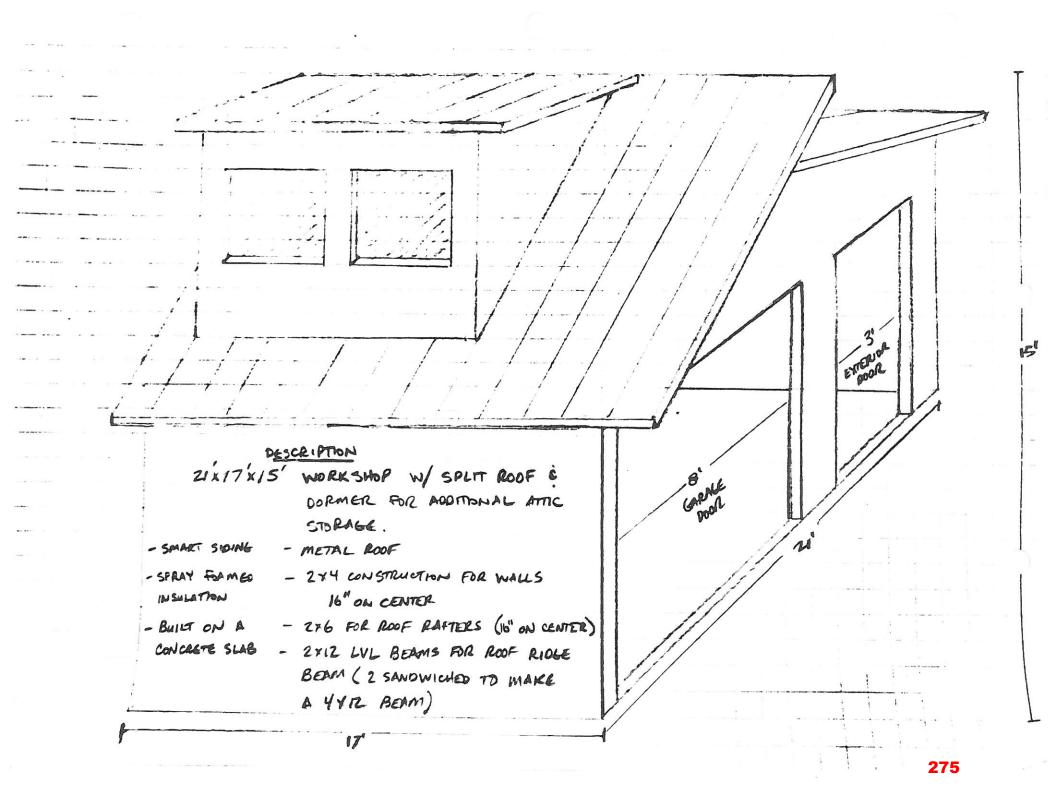
"AS-BUILT" SURVEY FINAL 1105006367 NO

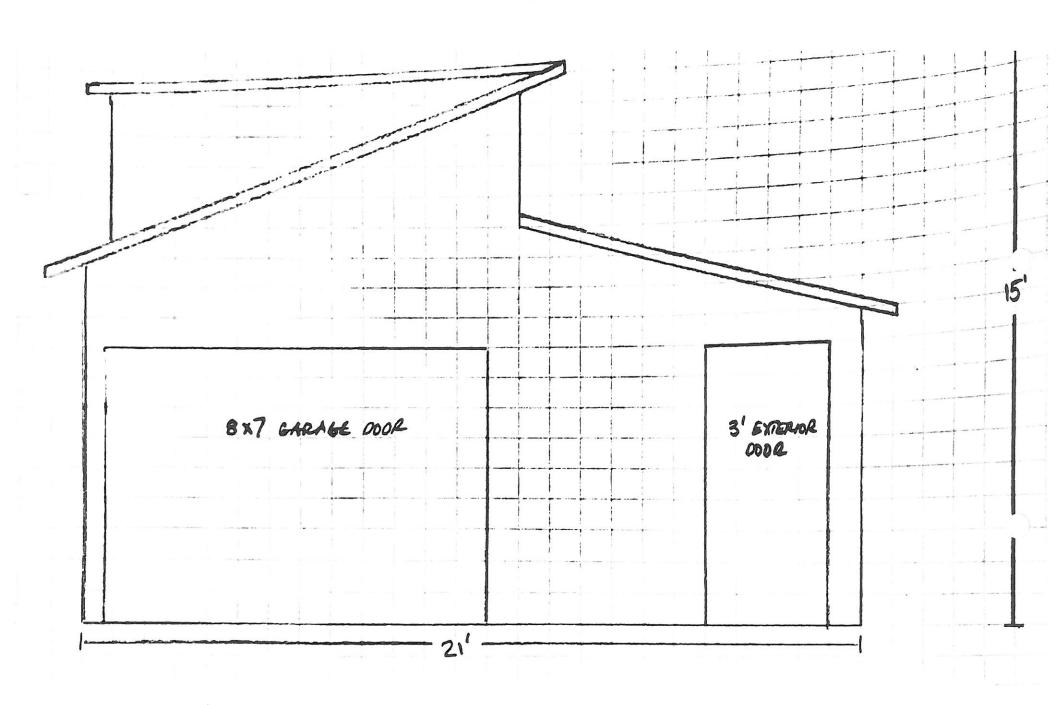
60'

DATE 05/27/11 DREEN BY APPROVED BY SISTER

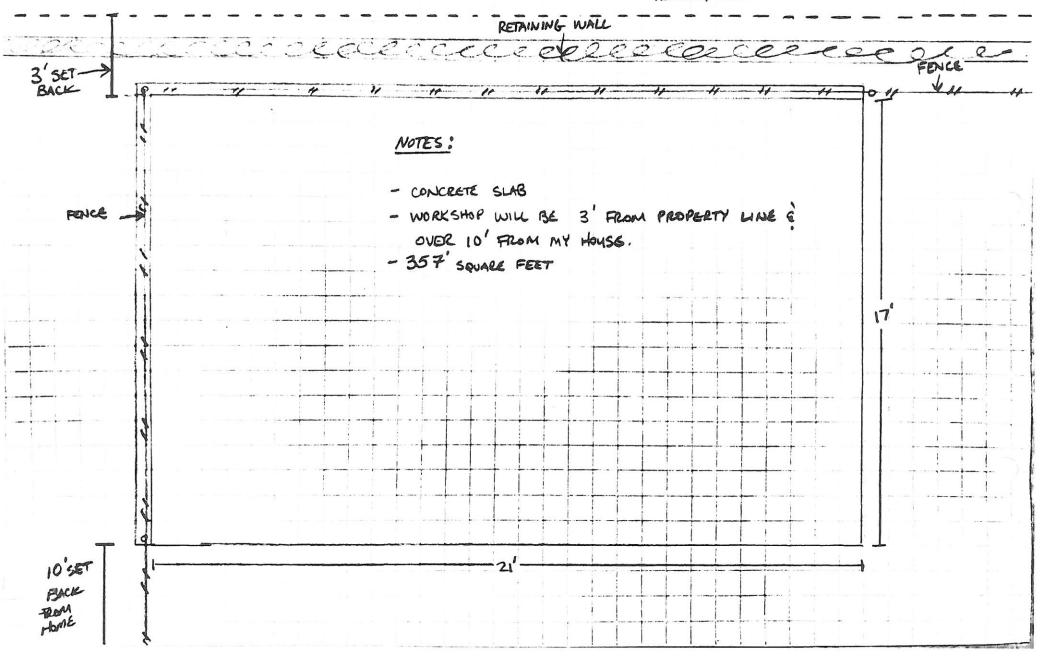
Profession Land Survey Registered Registration No. 3520

* NEW DESIGN DUE TO SET-BACK REQUIREMENTS. * 6 SET-BACK ON PROPERTY LINE AND NEWLY ESTABLISHED SET-BACK FOR THE HOUSE - WHICH IS 6' INSTERNO OF 10' (SEE CRAIL FORME EMAIL) 359 SWFT 21 41. PLOPERT! 10 LINE House * HAD TO CHANGE THE BUILDING SHAPE DUE TO THE GATE LOCATION.






PROPERTY LINE







CITY OF ROCKWALL

ORDINANCE NO. 20-XX

SPECIFIC USE PERMIT NO. S-XXX

AN ORDINANCE OF THE CITY COUNCIL OF THE CITY OF ROCKWALL, TEXAS, **AMENDING** THE UNIFIED DEVELOPMENT CODE (UDC) [ORDINANCE NO. 20-02] OF THE CITY OF ROCKWALL AND PLANNED DEVELOPMENT DISTRICT 11 (PD 11), ROCKWALL COUNTY, TEXAS, AS PREVIOUSLY AMENDED, SO AS TO GRANT A SPECIFIC USE PERMIT (SUP) TO ALLOW AN ACCESSORY BUILDING THAT EXCEEDS THE MAXIMUM ALLOWABLE SIZE ON A 0.2297-ACRE PARCEL OF LAND, IDENTIFIED AS LOT 6, BLOCK O, HILLCREST SHORES ADDITION, CITY OF ROCKWALL, ROCKWALL COUNTY, TEXAS; AND MORE SPECIFICALLY DEPICTED AND DESCRIBED IN EXHIBIT 'A' OF THIS ORDINANCE: PROVIDING FOR SPECIAL CONDITIONS: PROVIDING FOR A PENALTY OF FINE NOT TO EXCEED THE SUM OF TWO THOUSAND DOLLARS (\$2,000.00) FOR EACH OFFENSE: PROVIDING FOR A SEVERABILITY CLAUSE: PROVIDING FOR A REPEALER CLAUSE; PROVIDING FOR AN EFFECTIVE DATE.

WHEREAS, the City has received a request from Mark Klecha for the approval of a Specific Use Permit (SUP) to allow an Accessory Building that exceeds the maximum allowable size on a 0.2297-acre parcel of land being described as Lot 6, Block O, Hillcrest Shores Addition, City of Rockwall, Rockwall County, Texas, zoned Planned Development District 11 (PD-11) for Single-Family 10 (SF-10) District land uses, addressed as 1748 Lake Breeze Drive, and being more specifically depicted and described in *Exhibit 'A'* of this ordinance, which herein after shall be referred to as the *Subject Property* and incorporated by reference herein; and

WHEREAS, the Planning and Zoning Commission of the City of Rockwall and the governing body of the City of Rockwall, in compliance with the laws of the State of Texas and the ordinances of the City of Rockwall, have given the requisite notices by publication and otherwise, and have held public hearings and afforded a full and fair hearing to all property owners generally, and to all persons interested in and situated in the affected area and in the vicinity thereof, the governing body in the exercise of its legislative discretion has concluded that the Unified Development Code (UDC) [Ordinance No. 20-02] and Planned Development District 11 (PD-11) of the City of Rockwall should be amended as follows:

NOW, THEREFORE, BE IT ORDAINED by the City Council of the City of Rockwall, Texas;

SECTION 1. That the Unified Development Code (UDC) [*Ordinance No. 20-02*] of the City of Rockwall, as heretofore amended, be and the same is hereby amended so as to grant a Specific Use Permit (SUP) allowing an *Accessory Building* as stipulated by Subsection 07.04, *Accessory Structure Development Standards*, of Article 05, *District Development Standards*, of the Unified Development Code (UDC) [*Ordinance No. 20-02*] on the *Subject Property*, and,

SECTION 2. That the Specific Use Permit (SUP) shall be subject to the requirements set forth

in Subsection 07.04, Accessory Structure Development Standards, of Article 05, District Development Standards, of the Unified Development Code (UDC) [Ordinance No. 20-20] -- as heretofore amended and as may be amended in the future --, and with the following conditions:

2.1. OPERATIONAL CONDITIONS

The following conditions pertain to the operation of an *Accessory Building* on the *Subject Property* and conformance to these conditions are required for continued operations:

- (1) The Accessory Building shall generally conform to the concept plan and the conceptual building elevations depicted in Exhibits 'B' & 'C' of this ordinance.
- (2) The Accessory Building shall not exceed a maximum size of 360 SF.
- (3) The subject property shall not have more than one (1) accessory building.

2.2. COMPLIANCE

Approval of this ordinance in accordance with Subsection 02.02, *Specific Use Permits (SUP)*, of Article 11, *Development Applications and Review Procedures*, of the Unified Development Code (UDC) will require compliance to the following:

- (1) Upon obtaining a *Building Permit*, should the homeowner fail to meet the minimum operational requirements set forth herein and outline in the Unified Development Code (UDC), the City Council may (*after proper notice*) initiate proceedings to revoke the Specific Use Permit (SUP) in accordance with Section 2.02(F), *Revocation*, of Article 11, *Development Applications and Review Procedures*, of the Unified Development Code (UDC).
- **SECTION 3.** That the official zoning map of the City be corrected to reflect the changes in zoning described herein.
- **SECTION 4.** That all ordinances of the City of Rockwall in conflict with the provisions of this ordinance be, and the same are hereby repealed to the extent of that conflict.
- **SECTION 5.** Any person, firm, or corporation violating any of the provisions of this ordinance shall be deemed guilty of a misdemeanor and upon conviction shall be punished by a penalty of fine not to exceed the sum of *TWO THOUSAND DOLLARS (\$2,000.00)* for each offence and each and every day such offense shall continue shall be deemed to constitute a separate offense.
- **SECTION 6.** If any section or provision of this ordinance or the application of that section or provision to any person, firm, corporation, situation or circumstance is for any reason judged invalid, the adjudication shall not affect any other section or provision of this ordinance or the application of any other section or provision to any other person, firm, corporation, situation or circumstance, and the City Council declares that it would have adopted the valid portions and applications of the ordinance without the invalid parts and to this end the provisions of this ordinance shall remain in full force and effect.
- **SECTION 7.** That this ordinance shall take effect immediately from and after its passage.

PASSED AND APPROVED BY THE CITY COUNCIL OF THE CITY OF ROCKWALL, TEXAS, THIS THE 8^{TH} DAY OF SEPTEMBER, 2020.

ATTEST:	Jim Pruitt, <i>Mayor</i>
Kristy Cole, City Secretary	
APPROVED AS TO FORM:	
Frank J. Garza, City Attorney	
1 st Reading: <u>August 17, 2020</u>	
2 nd Reading: <u>September 8, 2020</u>	

Exhibit 'A' Zoning Exhibit

<u>Address:</u> 1748 Lake Breezy Drive <u>Legal Description:</u> Lot 6, Block O, Hillcrest Shores Addition



Exhibit 'B': Site Plan

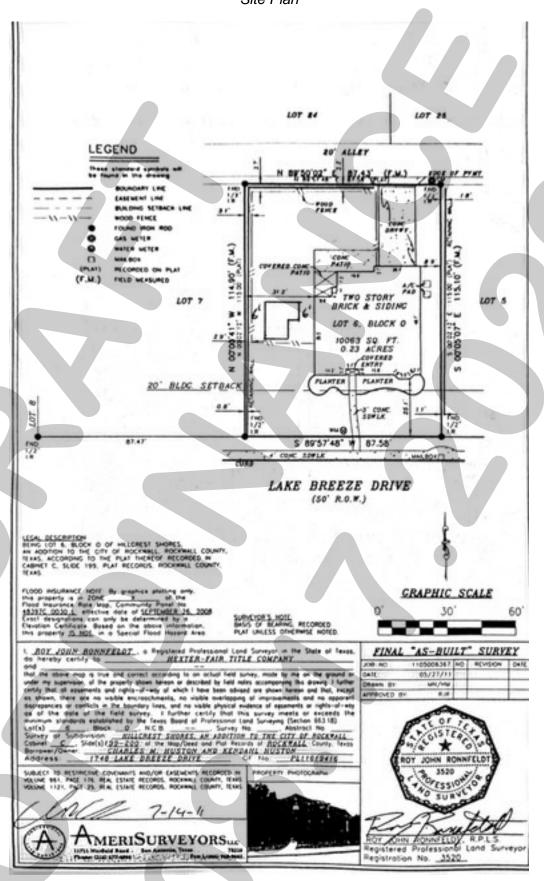


Exhibit 'B':
Site Plan

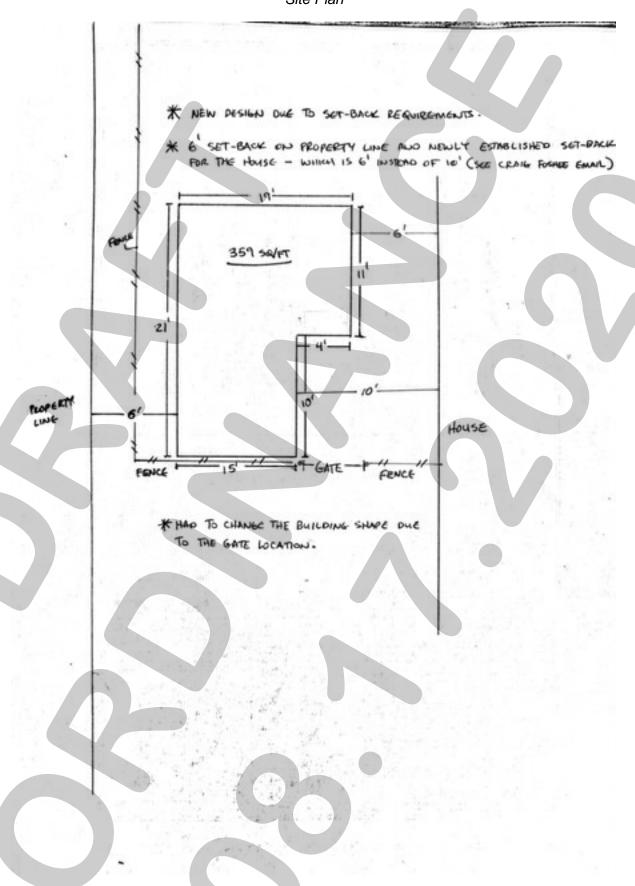
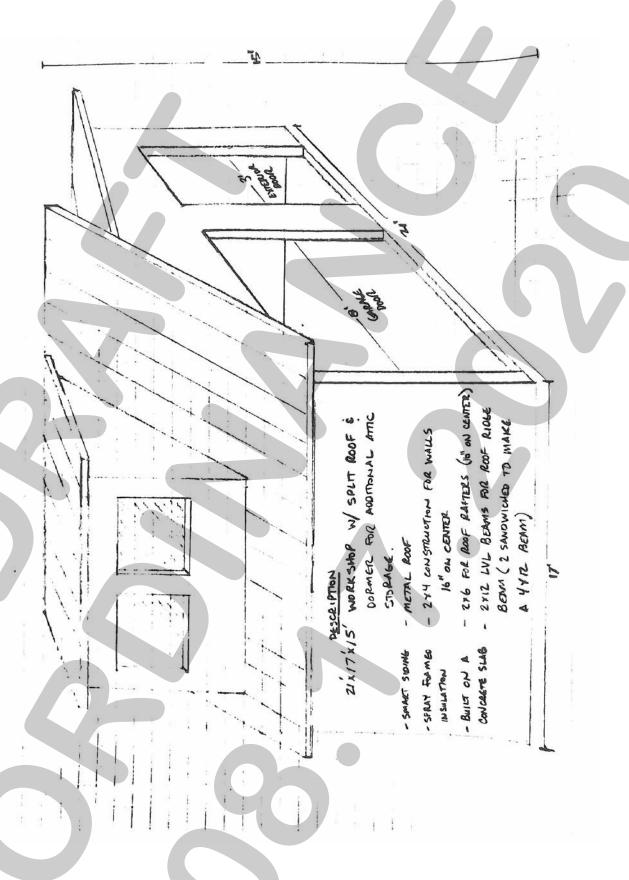
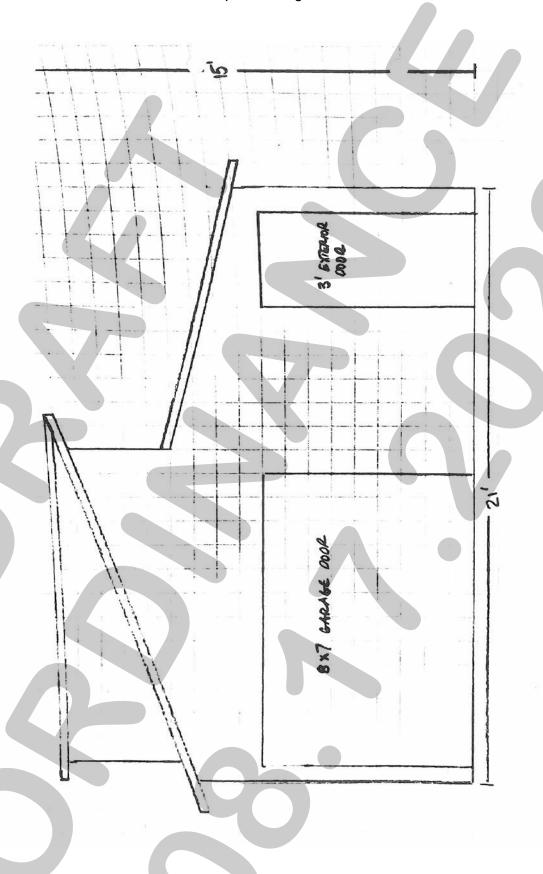


Exhibit 'C': Conceptual Building Elevations



Z2020-030: SUP for Accessory Building Ordinance No. 20-XX; SUP # S-2XX

Exhibit 'C': Conceptual Building Elevations



15

16

17 18

24 25

26

36 37

38 39

56

57

1. CALL TO ORDER

Chairman Eric Chodun called the meeting to order at 6:03 PM. Commissioners present were John Womble, Tracey Logan, Sedric Thomas, Annie Fishman, and Mark Moeller. Absent from the meeting was Vice-Chairman Jerry Welch. Staff members present were Planning and Zoning Director Ryan Miller, Planning and Zoning Manager David Gonzales, Planner Henry Lee, Planning and Zoning Coordinator Angelica Gamez, and Civil Engineer Jeremy White. Absent from the meeting were City Engineer Amy Williams and Civil Engineer Sarah Johnston.

11. **OPEN FORUM**

Chairman Chodun explained how open forum is conducted and asked if anyone wished to speak to come forward at this time. There being no one coming forward, Chairman Chodun closed the open forum.

APPOINTMENTS III.

1. Appointment with the Architectural Review Board (ARB) Chairman to receive the Architectural Review Board's recommendations and comments for items on the agenda requiring architectural review.

Planning and Zoning Director Ryan Miller gave a brief explanation concerning the agenda items that were discussed at the Architectural Review Board meeting.

IV. CONSENT AGENDA

2. Approval of Minutes for the July 28, 2020 Planning and Zoning Commission meeting.

SP2020-012 (DAVID GONZALES)

Discuss and consider a request by Cody Johnson of Cody Johnson Studio, LLC on behalf of Jose Campos of Hines for the approval of a Site Plan for the amenities center for the Saddle Star Estates Subdivision being a 0.782-acre portion of a larger two (2) acre tract of land identified as Tract 1 of the P. B. Harrison Survey, Abstract No. 97, City of Rockwall, Rockwall County, Texas, zoned Planned Development District 79 (PD-79) for Single-Family 8.4 (SF-8.4) District land uses, situated within the SH-205 By-Pass Overlay (SH-205 BY-OV) District, located on the north side of John King Boulevard south of Featherstone Drive, and take any action necessary.

4. SP2020-017 (DAVID GONZALES)

Discuss and consider a request by Jimmy McClintock of HWY 66 Properties, LP for the approval of a Site Plan for an office building on a 0.28-acre parcel of land identified as Lot 2-R, Block A, Washington Place Addition, City of Rockwall, Rockwall County, Texas, zoned Downtown (DT) District, addressed as 407 W. Washington Street, and take any action necessary.

Commissioner Sedric Thomas made a motion to approve the consent agenda. Commissioner John Womble seconded the motion which passed by a vote of 6-0 with Vice-Chairman Welch absent.

٧. PUBLIC HEARING ITEMS

5. **Z2020-030** (RYAN MILLER)

Hold a public hearing to discuss and consider a request by Mark Klecha for the approval of a Specific Use Permit (SUP) for an accessory building that exceeds the maximum square footage on a 0.2297-acre parcel of land identified as Lot 6, Block O, Hillcrest Shores Addition, City of Rockwall, Rockwall County, Texas, zoned Planned Development District 11 (PD-11) for Single-Family 10 (SF-10) District land uses, addressed as 1748 Lake Breeze Drive, and take any action necessary.

Director of Planning and Zoning Ryan Miller provided a brief summary in regards to the request. The applicant is requesting approval of a Specific Use Permit (SUP) of an accessory building that exceeds the maximum square footage. According to the Unified Development Code (UDC), an accessory building in a Single-Family 10 (SF-10) District is limited to 144 square feet with a 3-foot rear setback, a 6-foot side setback, and a 15-foot total overall height. The structure is also required to be 6-feet from the primary structure. According to the new plans provided, the applicant is now in compliance with all setback and height requirements even though the structure itself is 359 square feet. The exterior of the structure is going to be a smart lap-siding and a standing seam metal roof which will be complimentary to the primary structure. Any approval of a specific use permit is a discretionary decision for the City Council pending a

recommendation from the Planning and Zoning Commission. In accordance with all zoning case, Staff sent out 100 notices to property owners and residents within 500-feet of the subject property on July 23, 2020. Any Homeowners Associations within 1500- feet of the property were also notified. Mr. Miller mentioned that one of the conditions of approval of this case was that the applicant was required, if approved, to submit a letter from a structural engineer certifying that the recently built retaining wall can support that building's weight before a building permit is issued. Mr. Miller advised the Commission that the applicant and Staff were present to answer questions.

Commissioner Logan had a question in regards to the retaining wall on the property and on the carports on the area.

Commissioner Womble had a question in regards to the property blocking the lake views.

Commissioner Fishman asked if this was the only accessory structure on the property and, if approved, would it limit the applicant to have additional ones in the future.

Chairman Chodun asked the applicant to come forward.

Mark Klecha 407 W. Washington Street Rockwall, TX 75087

Mr. Klecha came forward and was prepared to answer additional questions.

Chairman Chodun opened the public hearing and asked if anyone wished to speak to come forward and do so at this time.

Doug Hamilton 1774 Baywatch Drive Rockwall, TX 75087

Mr. Hamilton came forward and provided a brief history of himself and his property and explained that the structure would not obstruct the lake views from the property. He expressed his favor in regards to the request.

Chairman Chodun asked if there was anyone else who wished to speak. There being no one doing such, Chairman Chodun closed the public hearing and brought the item back to the Commission for discussion or action.

Commissioner Logan expressed her opposition to the size of the accessory structure.

Commissioner Moeller shared concerns with Commissioner Logan in regards to size but understood there was confusion surrounding the case and why the applicant started the process beforehand.

Commissioner Womble expressed his opposition in regards to the size of the structure as well.

Chairman Chodun expressed his being in favor of the request.

Commissioner Moeller made a motion to approve item Z2020-030 with staff recommendations. Commissioner Fishman seconded the motion which passed by a vote of 4-2, with Commissioners Logan and Womble dissenting.

Chairman Chodun advised the applicant that the case would go before the City Council on August 17, 2020.

Z2020-031 (RYAN MILLER)

Hold a public hearing to discuss and consider a request by Pat Atkins of KPA Consulting, Inc. on behalf of the owners C. D. T. Rockwall 2017, LLC for the approval of a *Zoning Amendment* to Planned Development District 79 (PD-79) [*Ordinance No. 16-39*] for the purpose of amending the development standards contained in *Ordinance No. 16-39* for a 70.408-acre tract of land identified as Tracts 1, 1-03, 1-5 & 2-03 of the P. B. Harrison Survey, Abstract No. 97, City of Rockwall, Rockwall County, Texas, zoned Planned Development District 79 (PD-79) for Single-Family 8.4 (SF-8.4) District land uses, situated within the SH-205 By-Pass Overlay (SH-205 BY-OV) District, located on the north side of John King Boulevard east of the intersection of John King Boulevard and Featherstone Drive, and take any action necessary.

Planning and Zoning Director Ryan Miller provided a brief background in regards to the request. The property was originally zoned in 2016 and is commonly referred to Saddle Star Estates South. At the time of approval, the original zoning allowed 113 lots that were 70 x 125-foot and all the garage orientations were either a traditional swing or j-swing with both of these conforming to the requirements of the Unified Development Code at that time. In October of 2016, the applicant requested to amend the Planned Development district to add 25 lots along with adding additional area to the Planned Development district. Along with this request, the applicant also requested to allow 80% front entry garages in the subdivision and was ultimately approved 50% front entry by the City Council. In September 2019, the applicant submitted a subsequent request to amend the Planned Development District to add 38 additional lots to bring the total to 176 lots. All of the proposed 80x100 foot lots were to have a traditional swing or j-swing orientation. The request brought before the Commission tonight is for the applicant to have the ability have 30% of the lots in a flat front entry format. The remaining 70% of the lots are to be either in a traditional swing or modified swing format. Mr. Miller then explained the four (4) different format for the garages

Commissioner Chodun stated that he was in agreeance with the Commissioners and he knew the applicant's intentions were good but maybe the applicant need to have more discussions with the City to reach a resolution.

Commissioner Logan then asked for clarification on what exactly they were voting on.

Mr. Miller explained that the approval would be of incidental display. And the applicant would be requesting 5 variances and it would cause 10 compensatory measures.

Mr. Miller explained that the applicant is requesting to amend the site plan to add the incidental display. Incidental display has very specific standards in the Code. What the applicant is requesting to do is similar to outside sales which are not allowed and the only way to facilitate it would be through the incidental display. The incidental display outlines exactly what you can and cannot do and the applicant does not meet the majority of those requirements. Each one that he does not meet is a variance or exception and the only way to request exceptions in the code is to provide offsetting compensatory measures. In this case, the applicant is requesting five (5) variances and, in order to meet the code, he would need to provide ten (10) offsetting compensatory measures. There is not enough space for him to be able to meet those measures so he is basically requesting the exceptions not in conformance to the code. What the Commission would be approving would be a request that doesn't conform to the incidental display requirements.

Commissioner Womble made a motion to deny item SP2020-015 without prejudice. Commissioner Thomas seconded the motion which passed by a vote of 6-0.

VII. DISCUSSION ITEMS

- 11. <u>Director's Report</u> of post City Council meeting outcomes for development cases (RYAN MILLER).
 - P2020-028: Replat for Lot 9, Block A, Bodin Industrial Tract [APPROVED]
 - Z2020-023: SUP for Residential Infill Adjacent to an Established Subdivision for 54 Shadydale Lane [APPROVED; 2ND READING]
 - Z2020-024: Zoning Amendment to Planned Development District 78 (PD-78) [APPROVED; 2ND READING]
 - Z2020-025: SUP for a General Retail Store and Hair Salon and/or Manicurist for 507 N. Goliad Street [APPROVED; 2ND READING]
 - Z2020-027: SUP for a General Retail Store and Banquet Facility/Event Hall for 803 N. Goliad Street [APPROVED; 2ND READING]
 - Z2020-028: Zoning Amendment to Planned Development District 10 (PD-10) [APPROVED; 2ND READING]
 - Z2020-029: Zoning Change (AG to SFE-2.0) [APPROVED; 2ND READING]

Planning and Zoning Director Ryan Miller provided a brief update about the outcome of the above referenced cases at the City Council meeting.

VIII. ADJOURNMENT

Chairman Chodun adjourned the meeting at 7:25 PM.

Eric Chodun, Chairman

Attest:

Angelica Gamez, Planning and Zoning Coordinator



ROCKWALL CITY COUNCIL REGULAR MEETING Monday, August 17, 2020 - 5:00 PM City Hall Council Chambers - 385 Goliad St., Rockwall, TX 75087

I. CALL PUBLIC MEETING TO ORDER

Mayor Pruitt called the meeting to order at 5:00 p.m. Present were Mayor Jim Pruitt, Mayor Pro Tem Kevin Fowler and Council Members Anna Campbell, John Hohenshelt, Bennie Daniels and Trace Johannesen. Also present were City Manager Rick Crowley and Assistant City Managers Mary Smith and Joey Boyd. City Attorney Frank Garza joined Ex. Session via telephone. Councilmember Dana Macalik arrived to the meeting and joined Ex. Session at 5:05 p.m.

II. EXECUTIVE SESSION.

THE CITY OF ROCKWALL CITY COUNCIL WILL RECESS INTO EXECUTIVE SESSION TO DISCUSS THE FOLLOWING MATTER AS AUTHORIZED BY CHAPTER 551 OF THE TEXAS GOVERNMENT CODE:

- 1. Discussion regarding appointments to city regulatory boards, commissions, and committees (Board of Adjustments & Planning and Zoning Commission), pursuant to Section 551.074 (Personnel Matters)
- 2. Discussion regarding City of Rockwall vs. Richard Brooks pursuant to Section §551.071 (Consultation with Attorney).
- 3. Discussion regarding the appeal to the Public Utility Commission filed by the cities of Garland, Mesquite, Plano and Richardson against the North Texas Municipal Water District (NTMWD) regarding water rates pursuant to Section §551.071 (Consultation with Attorney)

Consent Agenda Item # 2. Consider approval of an ordinance reducing the City of Rockwall's Extraterritorial Jurisdiction (ETJ) by releasing a 3,796.18 acre tract of land generally located South of FM-550, North and West of FM-548, and East of Edwards Road to the County of Rockwall, and take any action necessary. (2nd Reading)

Action Item #1. P2020-029 - Discuss and consider a request by DR Horton – Texas, LTD on behalf of DMDS Land Company, LLC for the approval of a <u>Preliminary Plat</u> for River Rock Trails, Phase 1A Addition being a 35.28-acre portion of a larger 1,225.721-acre tract of land identified as Tract 11 of the F. Baugess Survey, Abstract No. 7, Rockwall County, Texas, situated within the City of Rockwall's Extraterritorial Jurisdiction (ETJ), generally north of the intersection of FM-548 and High Plains Trail, and take any action necessary. pursuant to Section §551.071 (Consultation with Attorney)

III. ADJOURN EXECUTIVE SESSION

Council adjourned from Ex. Session at 5:25 p.m.

IV. RECONVENE PUBLIC MEETING (6:00 P.M.)

Mayor Pruitt reconvened the public meeting at 6:02 p.m. with all seven city council members being present.

V. INVOCATION AND PLEDGE OF ALLEGIANCE - COUNCILMEMBER CAMPBELL

CORPORATE BOUNDARIES OF THE CITY OF ROCKWALL; PROVIDING FOR AMENDING AND CORRECTING THE OFFICIAL CORPORATE AND EXTRATERRITORIAL BOUNDARIES OF THE CITY AS HERETOFORE ADOPTED AND CORRECTING THE OFFICIAL CITY MAPS; PROVIDING A SAVINGS CLAUSE; PROVIDING A SEVERABILITY CLAUSE; PROVIDING A REPEALER CLAUSE; AND PROVIDING FOR AN EFFECTIVE DATE.

The motion passed by a vote of 7 ayes to 0 nays.

X. PUBLIC HEARING ITEMS

1. Z2020-030 - Hold a public hearing to discuss and consider a request by Mark Klecha for the approval of an ordinance for a <u>Specific Use Permit (SUP)</u> for an accessory building that exceeds the maximum square footage on a 0.2297-acre parcel of land identified as Lot 6, Block O, Hillcrest Shores Addition, City of Rockwall, Rockwall County, Texas, zoned Planned Development District 11 (PD-11) for Single-Family 10 (SF-10) District land uses, addressed as 1748 Lake Breeze Drive, and take any action necessary (1st Reading).

Planning Director Ryan Miller provided background information pertaining to this agenda item. Notices were sent out to property owners located within 500' of the subject property, with four notices having been received back in favor and one notice receive in opposition.

Mayor Pruitt opened the public hearing. The applicant briefly came forth and indicated he would be happy to answer any questions council may have. There being no one else wishing to come forth and speak, Mayor Pruitt then closed the Public Hearing.

General discussion ensued pertaining to the applicant's request and what he is wanting to do. Extensive discussion also took place pertaining to the way the city's code(s) is currently written pertaining to these types of structures and if, potentially, those regulations need to be changed.

Mayor Pro Tem Fowler moved to approve Z2020-030. Mayor Pruitt seconded the motion. The ordinance was read as follows:

CITY OF ROCKWALL ORDINANCE NO. <u>20-XX</u> SPECIFIC USE PERMIT NO. <u>S-XXX</u>

AN ORDINANCE OF THE CITY COUNCIL OF THE CITY OF ROCKWALL, TEXAS, AMENDING THE UNIFIED DEVELOPMENT CODE (UDC) [ORDINANCE NO. 20-02] OF THE CITY OF ROCKWALL AND PLANNED DEVELOPMENT DISTRICT 11 (PD 11), ROCKWALL COUNTY, TEXAS, AS PREVIOUSLY AMENDED, SO AS TO GRANT A SPECIFIC USE PERMIT (SUP) TO ALLOW AN ACCESSORY BUILDING THAT EXCEEDS THE MAXIMUM ALLOWABLE SIZE ON A 0.2297-ACRE PARCEL OF LAND, IDENTIFIED AS LOT 6, BLOCK O, HILLCREST SHORES ADDITION, CITY OF ROCKWALL, ROCKWALL COUNTY, TEXAS; AND MORE SPECIFICALLY DEPICTED AND DESCRIBED IN EXHIBIT 'A' OF THIS ORDINANCE; PROVIDING FOR SPECIAL CONDITIONS; PROVIDING FOR A PENALTY OF FINE NOT TO EXCEED THE SUM OF TWO THOUSAND DOLLARS (\$2,000.00) FOR EACH OFFENSE; PROVIDING FOR A SEVERABILITY CLAUSE; PROVIDING FOR A REPEALER CLAUSE; PROVIDING FOR AN EFFECTIVE DATE.

unanimously of those present. Johannesen then moved to newly appoint to the Park Board Amanda Fowler (to replace Charles Johnson). Councilmember Macalik seconded the motion, which passed by a vote of 6 ayes to 1 abstention (Fowler).

Mayor Pro Tem Fowler moved to reappoint Steve Albers and Gary Freedman to the Animal Advisory Board. Councilmember Campbell seconded the motion, which passed by a vote of 7 ayes to 0 nays.

Councilmember Campbell moved to appoint Gary Cannavo to the Main Street Advisory Board (to replace Stuart Smith for a term to expire in Jan. of 2022). Councilmember Daniels seconded the motion, which passed by a vote of 7 ayes to 0 nays.

XII. EXECUTIVE SESSION.

THE CITY OF ROCKWALL CITY COUNCIL WILL RECESS INTO EXECUTIVE SESSION TO DISCUSS THE FOLLOWING MATTER AS AUTHORIZED BY CHAPTER 551 OF THE TEXAS GOVERNMENT CODE:

- 1. Discussion regarding appointments to city regulatory boards, commissions, and committees (Board of Adjustments & Planning and Zoning Commission), pursuant to Section 551.074 (Personnel Matters)
- 2. Discussion regarding City of Rockwall vs. Richard Brooks pursuant to Section §551.071 (Consultation with Attorney).
- 3. Discussion regarding the appeal to the Public Utility Commission filed by the cities of Garland, Mesquite, Plano and Richardson against the North Texas Municipal Water District (NTMWD) regarding water rates pursuant to Section §551.071 (Consultation with Attorney)

XIII. RECONVENE PUBLIC MEETING & TAKE ANY ACTION AS RESULT OF EXECUTIVE SESSION

Council did not convene in Ex. Session following the close of the public meeting agenda.

XIV. ADJOURNMENT

Mayor Pruitt adjourned the meeting at 7:36 p.m.

PASSED AND APPROVED BY THE CITY COUNCIL OF THE CITY OF ROCKWALL, TEXAS, THIS

MINIMARIA

8th DAY OF <u>SEPTEMBER</u>, <u>2020</u>.

JIM PRUITT, MAYOR

ATTEST:

KRISTY COLF CITY SECRETARY



ROCKWALL CITY COUNCIL REGULAR MEETING Tuesday, September 08, 2020 - 4:00 PM City Hall Council Chambers - 385 Goliad St., Rockwall, TX 75087

I. CALL PUBLIC MEETING TO ORDER

Mayor Pruitt called the public meeting to order at 4:00 p.m. Present were Mayor Jim Pruitt, Mayor Pro Tem Kevin Fowler and Council Members Anna Campbell, Dana Macalik, John Hohenshelt, Bennie Daniels and Trace Johannesen. Also present were City Manager Rick Crowley, Assistant City Managers Mary Smith and Joey Boyd and City Legal Counsel, Patrick Lindner.

II. WORK SESSION

 Hold a work session on itinerant vendors to discuss and consider changes to Article III, Peddlers, Solicitors, and Itinerant Vendors, of Chapter 12, Businesses and Sales, of the Municipal Code of Ordinances, and take any action necessary.

Planning Director, Ryan Miller, briefed the Council on proposed changes to this portion of the Code, mainly related to changes associated with itinerant vendors. Council took no action concerning this work session item at this time. However, Mayor Pruitt pointed out that this topic is listed as an "Action Item" on tonight's agenda. Council members generally indicated that they would like to take action on this later this evening.

Hold a work session on residential accessory structures to discuss changes to Article 05, District Development Standards, of the Unified Development Code (UDC), and take any action necessary.

Planning Director, Ryan Miller, briefed Council on this topic. No action was taken as a result of this work session discussion. Indication was given that staff will bring forth formal changes to the ordinance provisions at a future Council meeting.

Mayor Pruitt read the following discuss items into the public record before recessing the meeting to go into Executive Session at 4:53 p.m.

III. EXECUTIVE SESSION.

THE CITY OF ROCKWALL CITY COUNCIL WILL RECESS INTO EXECUTIVE SESSION TO DISCUSS THE FOLLOWING MATTER AS AUTHORIZED BY CHAPTER 551 OF THE TEXAS GOVERNMENT CODE:

- Discussion regarding City Manager employee evaluation, pursuant to Section 551.074 (Personnel Matters)
- 2. Discussion regarding City of Rockwall vs. Richard Brooks pursuant to Section §551.071 (Consultation with Attorney).
- 3. Discussion and interviews regarding appointments to city regulatory boards, commissions, and committees (Rockwall Economic Development Corporation (REDC), Board of Adjustments & Planning and Zoning Commission), pursuant to Section 551.074 (Personnel Matters)

Mayor Pruitt provided brief comments pertaining to the RCAD in general and to this proposed expansion request. He expressed that he believes this request is needed and reasonable.

Councilmember Johannesen moved to approve the RCAD's expansion proposal, as presented. Councilmember Daniels seconded the motion, which passed by a vote of 6 ayes with 1 abstention (Hohenshelt).

XII. PUBLIC HEARING ITEMS

1. Hold a public hearing to receive comments regarding the Proposed FY2021 City of Rockwall Budget and tax rate and take any action necessary.

City Manager Rick Crowley provided introductory comments pertaining to this agenda item. He generally indicated that this budget reflects a very conservative approach, especially in light of COVID-19 and its potential impacts on the local economy. He went on to explain that the city's charter does allow for budget amendments, so staff will remain mindful of this and will be sure to come to Council, accordingly, should the need for amendment requests arise.

Following Mr. Crowley's comments, Mayor Pruitt shared that a work session on the budget was held with staff and Council about two weeks ago.

Mrs. Mary Smith, Assistant City Manager/Finance Director, then provided comments, sharing a little more details regarding 'numbers' associated with both the budget and proposed tax rate.

Mayor Pruitt opened the public hearing, asking if anyone would like to come forth and speak at this time.

Bob Wacker 309 Featherstone Drive Rockwall, TX

Mr. Wacker came forth and shared that he lives in a very vibrant area of the city. He generally encouraged that the City consider finding additional revenue sources in the future. He acknowledged that City of Rockwall residents enjoy one of the lowest (total) tax bills of any other place/county in the area. He thanked the Council for all it does.

There being no one else wishing to come forth and speak, Mayor Pruitt closed the public hearing.

Mayor Pruitt moved to advertise the adoption of the tax rate on September 21, 2020 at a rate of .3700 per \$100 of valuation. Mayor Pro Tem Fowler seconded the motion. Following brief, clarifying comments, the motion passed by a vote of 6 ayes to 1 nay (Macalik).

XIII. ACTION ITEMS

Z2020-030 - Discuss and consider a request by Mark Klecha for the approval of an ordinance for a
 <u>Specific Use Permit (SUP)</u> for an accessory building that exceeds the maximum square footage on a
 0.2297-acre parcel of land identified as Lot 6, Block O, Hillcrest Shores Addition, City of Rockwall,

Rockwall County, Texas, zoned Planned Development District 11 (PD-11) for Single-Family 10 (SF-10) District land uses, addressed as 1748 Lake Breeze Drive, and take any action necessary (2nd Reading).

Mayor Pro Tem Fowler moved to approve Z2020-030. Councilmember Hohenshelt seconded the motion. The ordinance was read as follows:

CITY OF ROCKWALL ORDINANCE NO. 20-34 SPECIFIC USE PERMIT NO. S-231

AN ORDINANCE OF THE CITY COUNCIL OF THE CITY OF ROCKWALL, AMENDING THE UNIFIED DEVELOPMENT CODE (UDC) [ORDINANCE NO. 20-02] OF THE CITY OF ROCKWALL AND PLANNED DEVELOPMENT DISTRICT 11 (PD 11), ROCKWALL COUNTY, TEXAS, AS PREVIOUSLY AMENDED, SO AS TO GRANT A SPECIFIC USE PERMIT (SUP) TO ALLOW AN ACCESSORY BUILDING THAT EXCEEDS THE MAXIMUM ALLOWABLE SIZE ON A 0.2297-ACRE PARCEL OF LAND, IDENTIFIED AS LOT 6, BLOCK O, HILLCREST SHORES ADDITION, CITY OF ROCKWALL, ROCKWALL COUNTY, TEXAS; AND MORE SPECIFICALLY DEPICTED AND DESCRIBED IN EXHIBIT 'A' OF THIS ORDINANCE; PROVIDING FOR SPECIAL CONDITIONS; PROVIDING FOR A PENALTY OF FINE NOT TO EXCEED THE SUM OF TWO THOUSAND DOLLARS (\$2,000.00) FOR EACH OFFENSE; PROVIDING FOR A SEVERABILITY CLAUSE; PROVIDING FOR A REPEALER CLAUSE; PROVIDING FOR AN EFFECTIVE DATE.

The motion passed by a vote of 5 ayes with 2 nays (Daniels, Macalik).

2. P2020-031 - Discuss and consider a request by Kerry Joshua Sparks for the approval of a <u>Final Plat</u> for Lot 1, Block A, Sparks Six Addition being a 2.88-acre tract of land identified as Tract 3-03, 3-05, & 3-07 of the M. Simmons Survey, Abstract No. 194, Rockwall County, Texas, situated within the City of Rockwall's Extraterritorial Jurisdiction (ETJ), generally located on the west side of Old Millwood Road north of the intersection of Old Millwood Road and FM-552, and take any action necessary.

Planning Director Ryan Miller provided background information pertaining to this agenda item. Councilmember Johannesen asked for clarification on the lot frontage requirements, and Mr. Miller provided said clarification.

Councilmember Johannesen moved to approve P2020-031. Councilmember Macalik seconded the motion, which passed unanimously of those present (7 ayes to 0 nays).

3. Discuss and consider proposal from Republic Waste to extend the current Solid Waste Collection agreement and take any action necessary.

Mary Smith, Assistant City Manager / Finance Director, introduced Rick Bernas from Republic Waste. Mr. Bernas came forth and provided brief comments to Council, generally indicating that his company is requesting a five-year extension of the current contract. There has been about a 37% increase in residential volume since COVID-19 hit. He went on to share details of what Republic did for its own employees during COVID (i.e. buying lunch for its employees and their families (up to 4 people) every Friday and issuing gift cards to stimulate the local economy).

City Manager Rick Crowley pointed out that he gave each council member a handout related to the countywide roadway traffic consortium and its recent activities. He encouraged the Council to be thinking about what future roadway related projects it would like to see, as the consortium is seeking said input from each member entity that participates in these countywide roadway planning projects.

Mayor Pruitt then indicated that Council would be going back into Executive Session to address item #1 shown below. He recessed the public meeting to do so at 7:30 p.m.

XV. EXECUTIVE SESSION.

THE CITY OF ROCKWALL CITY COUNCIL WILL RECESS INTO EXECUTIVE SESSION TO DISCUSS THE FOLLOWING MATTER AS AUTHORIZED BY CHAPTER 551 OF THE TEXAS GOVERNMENT CODE:

- Discussion regarding City Manager employee evaluation, pursuant to Section 551.074 (Personnel Matters)
- 2. Discussion regarding City of Rockwall vs. Richard Brooks pursuant to Section §551.071 (Consultation with Attorney).
- 3. Discussion and interviews regarding appointments to city regulatory boards, commissions, and committees (Rockwall Economic Development Corporation (REDC), Board of Adjustments & Planning and Zoning Commission), pursuant to Section 551.074 (Personnel Matters)
- 4. Discussion regarding the appeal to the Public Utility Commission filed by the cities of Garland, Mesquite, Plano and Richardson against the North Texas Municipal Water District (NTMWD) regarding water rates pursuant to Section §551.071 (Consultation with Attorney)

XVI. RECONVENE PUBLIC MEETING & TAKE ANY ACTION AS RESULT OF EXECUTIVE SESSION

Council came out of Ex. Session and took no action.

XVII. ADJOURNMENT

Mayor Pruitt adjourned the meeting at 8:25 p.m.

PASSED AND APPROVED BY THE CITY COUNCIL OF THE CITY OF ROCKWALL, TEXAS, THIS 21st DAY OF SEPTEMBER, 2020.

JIM PRUITT, MAYOR

ATTEST:

KRISTY COLE, CITY SECRETARY



CITY OF ROCKWALL

ORDINANCE NO. 21-XX

SPECIFIC USE PERMIT NO. <u>S-2XX</u>

AN ORDINANCE OF THE CITY COUNCIL OF THE CITY OF ROCKWALL, TEXAS, AMENDING PLANNED DEVELOPMENT DISTRICT 11 (PD 11) AND THE UNIFIED DEVELOPMENT CODE (UDC) [ORDINANCE NO. 20-02] OF THE CITY OF ROCKWALL, ROCKWALL COUNTY, TEXAS, AS PREVIOUSLY AMENDED, SO AS TO GRANT A SPECIFIC USE PERMIT (SUP) TO ALLOW AN ACCESSORY BUILDING THAT EXCEEDS THE MAXIMUM ALLOWABLE HEIGHT AND SIZE ON A 0.2297-ACRE PARCEL OF LAND, IDENTIFIED AS LOT 6, BLOCK O. HILLCREST SHORES ADDITION, CITY OF ROCKWALL, ROCKWALL COUNTY, TEXAS; AND MORE SPECIFICALLY DEPICTED AND DESCRIBED IN EXHIBIT 'A' OF THIS ORDINANCE: PROVIDING FOR SPECIAL CONDITIONS: PROVIDING FOR A PENALTY OF FINE NOT TO EXCEED THE SUM OF TWO THOUSAND DOLLARS (\$2,000.00) FOR EACH OFFENSE: PROVIDING FOR A SEVERABILITY CLAUSE: PROVIDING FOR A REPEALER CLAUSE; PROVIDING FOR AN EFFECTIVE DATE.

WHEREAS, the City has received a request from Mark Klecha for the approval of a Specific Use Permit (SUP) to allow an *accessory building* that exceeds the maximum allowable height and size on a 0.2297-acre parcel of land being described as Lot 6, Block O, Hillcrest Shores Addition, City of Rockwall, Rockwall County, Texas, zoned Planned Development District 11 (PD-11) for Single-Family 10 (SF-10) District land uses, addressed as 1748 Lake Breeze Drive, and being more specifically depicted and described in *Exhibit 'A'* of this ordinance, which herein after shall be referred to as the *Subject Property* and incorporated by reference herein; and

WHEREAS, the Planning and Zoning Commission of the City of Rockwall and the governing body of the City of Rockwall, in compliance with the laws of the State of Texas and the ordinances of the City of Rockwall, have given the requisite notices by publication and otherwise, and have held public hearings and afforded a full and fair hearing to all property owners generally, and to all persons interested in and situated in the affected area and in the vicinity thereof, the governing body in the exercise of its legislative discretion has concluded that the Unified Development Code (UDC) [Ordinance No. 20-02] and Planned Development District 11 (PD-11) of the City of Rockwall should be amended as follows:

NOW, THEREFORE, BE IT ORDAINED by the City Council of the City of Rockwall, Texas;

SECTION 1. That the approval of this Specific Use Permit (SUP) ordinance shall supersede all requirements stipulated by *Ordinance No. 20-34* [S-231]; and,

SECTION 2. That the Unified Development Code (UDC) [Ordinance No. 20-02] of the City of Rockwall, as heretofore amended, be and the same is hereby amended so as to grant a Specific Use Permit (SUP) allowing an Accessory Building as stipulated by Subsection 07.04, Accessory Structure Development Standards, of Article 05, District Development Standards, of the Unified

Development Code (UDC) [Ordinance No. 20-02] on the Subject Property; and,

SECTION 3. That the Specific Use Permit (SUP) shall be subject to the requirements set forth in Subsection 07.04, *Accessory Structure Development Standards*, of Article 05, *District Development Standards*, of the Unified Development Code (UDC) [Ordinance No. 20-20] -- as heretofore amended and as may be amended in the future --, and with the following conditions:

3.1. OPERATIONAL CONDITIONS

The following conditions pertain to the operation of an *Accessory Building* on the *Subject Property* and conformance to these conditions are required for continued operations:

- (1) The Accessory Building shall generally conform to the concept plan and the conceptual building elevations depicted in Exhibits 'B' & 'C' of this ordinance.
- (2) The *Accessory Building* shall not exceed a maximum size of 570 SF (i.e. 330 SF 1st floor & 240 SF 2nd floor).
- (3) The Accessory Building shall not exceed a height of more than 16-feet, 6-inches.
- (4) The Accessory Building shall not be used as a guest quarters/secondary living unit.
- (5) The subject property shall not have more than one (1) accessory building.

3.2. COMPLIANCE

Approval of this ordinance in accordance with Subsection 02.02, *Specific Use Permits (SUP)*, of Article 11, *Development Applications and Review Procedures*, of the Unified Development Code (UDC) will require compliance to the following:

- (1) Upon obtaining a *Building Permit*, should the homeowner fail to meet the minimum operational requirements set forth herein and outline in the Unified Development Code (UDC), the City Council may (*after proper notice*) initiate proceedings to revoke the Specific Use Permit (SUP) in accordance with Section 2.02(F), *Revocation*, of Article 11, *Development Applications and Review Procedures*, of the Unified Development Code (UDC).
- **SECTION 4.** That the official zoning map of the City be corrected to reflect the changes in zoning described herein.
- **SECTION 5.** That all ordinances of the City of Rockwall in conflict with the provisions of this ordinance be, and the same are hereby repealed to the extent of that conflict.
- **SECTION 6.** Any person, firm, or corporation violating any of the provisions of this ordinance shall be deemed guilty of a misdemeanor and upon conviction shall be punished by a penalty of fine not to exceed the sum of *TWO THOUSAND DOLLARS* (\$2,000.00) for each offence and each and every day such offense shall continue shall be deemed to constitute a separate offense.
- **SECTION 7.** If any section or provision of this ordinance or the application of that section or provision to any person, firm, corporation, situation or circumstance is for any reason judged invalid, the adjudication shall not affect any other section or provision of this ordinance or the application of

any other section or provision to any other person, firm, corporation, situation or circumstance, and the City Council declares that it would have adopted the valid portions and applications of the ordinance without the invalid parts and to this end the provisions of this ordinance shall remain in full force and effect.

SECTION 8. That this ordinance shall take effect immediately from and after its passage.

PASSED AND APPROVED BY THE CITY COUNCIL OF THE CITY OF ROCKWALL, TEXAS, THIS THE 7^{TH} DAY OF JUNE, 2021.

ATTEST:	Kevin Fowler, Mayor
Kristy Cole, City Secretary	
APPROVED AS TO FORM:	
Frank J. Garza, City Attorney	
1 st Reading: <i>May 17, 2021</i>	

2nd Reading: June 7, 2021

Exhibit 'A' Zoning Exhibit

<u>Address:</u> 1748 Lake Breezy Drive <u>Legal Description:</u> Lot 6, Block O, Hillcrest Shores Addition



Exhibit 'B': Site Plan

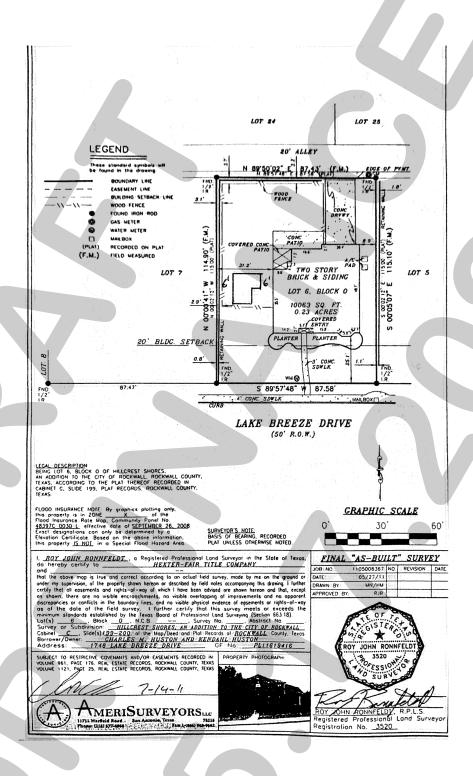


Exhibit 'B': Site Plan


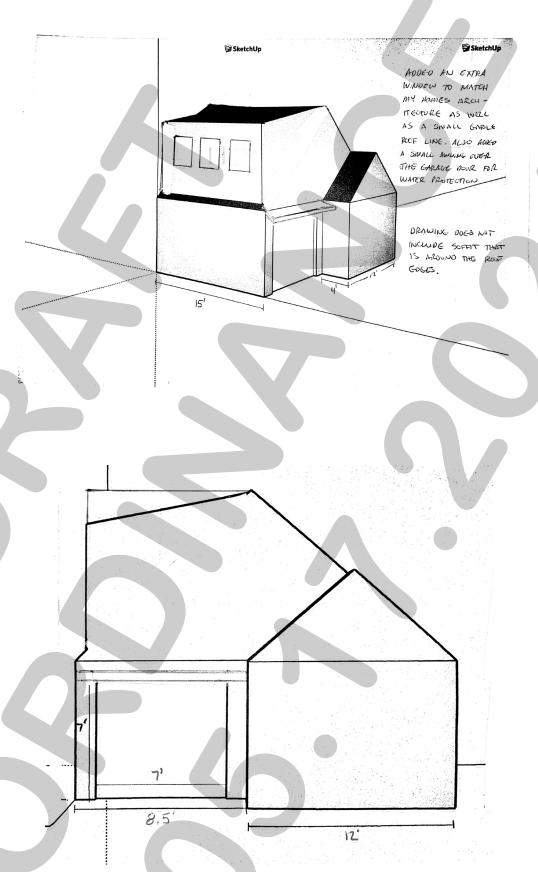


Exhibit 'C': Conceptual Building Elevations

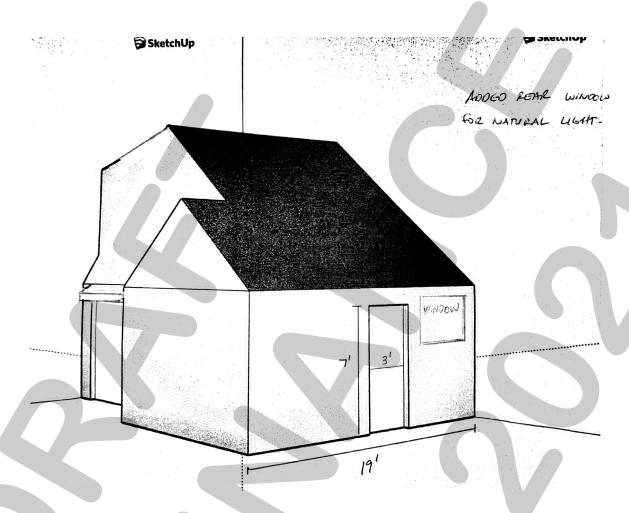


Z2021-010: SUP for Accessory Building Ordinance No. 21-XX; SUP # S-2XX

Page | 7

City of Rockwall, Texas

Exhibit 'C': Conceptual Building Elevations





MEMORANDUM

TO: Mary Smith, Interim City Manager

CC: Honorable Mayor and City Council

FROM: Ryan Miller, Director of Planning and Zoning

DATE: May 17, 2021

SUBJECT: Z2021-011; SPECIFIC USE PERMIT (SUP) FOR AN EXISTING

GREENHOUSE ON 804 S. ALAMO ROAD

Attachments

Case Memo

Development Application

Location Map

HOA Notification Map

Neighborhood Notification Email

Property Owner Notification Map

Property Owner Notification List

Public Notice

Property Owner Notifications

Notice of Code Violation

Applicant's Photo

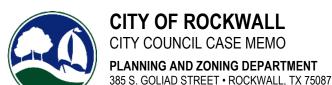
Draft Ordinance

Summary/Background Information

Hold a public hearing to discuss and consider a request by Kristi Bryant for the approval of an ordinance for a *Specific Use Permit (SUP)* for an *Accessory Building* to allow an existing greenhouse on a 0.496-acre tract of land identified as Lot 5 & 6, Block A, Highridge Estates Addition, City of Rockwall, Rockwall County, Texas, zoned Single-Family 10 (SF-10) District, addressed as 710 & 804 S. Alamo Road, and take any action necessary (1st Reading).

Action Needed

The City Council is being asked to approve, approve with condition, or deny the proposed Specific Use Permit (SUP).



PHONE: (972) 771-7745 • EMAIL: PLANNING@ROCKWALL.COM

TO: Mayor and City Council

DATE: May 17, 2021 **APPLICANT:** Kristi Bryant

CASE NUMBER: Z2021-011; Specific Use Permit (SUP) for an Existing Greenhouse on 804 S. Alamo Road

SUMMARY

Hold a public hearing to discuss and consider a request by Kristi Bryant for the approval of a Specific Use Permit (SUP) for an Accessory Building for the purpose of allowing an existing greenhouse on a 0.496-acre tract of land identified as Lot 5 & 6, Block A, Highridge Estates Addition, City of Rockwall, Rockwall County, Texas, zoned Single-Family 10 (SF-10) District, addressed as 710 & 804 S. Alamo Road, and take any action necessary.

BACKGROUND

The subject property was annexed prior to August 25, 1934 according to the 1934 Sanborn Maps. Based on the January 3, 1972 zoning map, the subject property was zoned Single Family 2 (SF-2) District. On June 1, 1972 the subject property was platted as Lots 5 & 6, Block A, Highridge Estates Addition. According to Rockwall Central Appraisal District (RCAD), a 3,422 SF single-family home was constructed on Lot 5, Block A, Highridge Estates Addition (710 S. Alamo Road) in 1981. In 1983, a 528 SF addition, a 792 SF attached garage, and 70 SF covered porch were constructed onto the single-family home. Sometime between January 3,1972 and May 16, 1983 the subject property was rezoned from a Single-Family 2 (SF-2) District to a Single Family 10 (SF-10) District. No other changes have been made to the subject property since the addition in 1983.

On March 10, 2021, the applicant was sent a *Notice of Code Violation* for the construction of a greenhouse (*i.e. accessory building*) without a building permit (*Case No. CE2021-996*). A copy of this notice has been included in the attached packet for the Planning and Zoning Commission's review. Based on this notice, the applicant contacted the Building Inspections Department to seek the necessary permits for the greenhouse; however, since the structure exceeded the maximum permissible size, the property owners was told that she would have to request a Specific Use Permit (SUP).

PURPOSE

The property owner and applicant -- Kristi Bryant -- is requesting the approval of a Specific Use Permit (SUP) to permit an accessory building that was constructed on a gravel foundation without a building permit and that exceeds the maximum square footage permitted for accessory buildings as stipulated by Subsection 07.04, Accessory Structure Development Standards, of Article 05, District Development Standards, of the Unified Development Code (UDC).

ADJACENT LAND USES AND ACCESS

The subject property is located at 804 S. Alamo Road. The land uses adjacent to the subject property are as follows:

North:

Directly north of the subject property is a 0.50-acre parcel of land developed with a single-family home situated on it (706 S. Alamo Road). Beyond this are two (2) vacant parcels of land (702 & 704 S. Alamo Road). North of this is W. Boydstun Avenue, which is designated as a R2 (i.e. residential, two [2] lane, undivided roadway) on the Master Thoroughfare Plan contained within the OURHometown Vision 2040 Comprehensive Plan. Beyond W. Boydstun Avenue is 9.43-acre parcel of land that is developed with House of Worship (i.e. First Baptist Church). All of these properties are zoned Single-Family 10 (SF-10) District.

<u>South</u>: Directly south of the subject property are seven (7) lots developed with residential homes that are zoned Single Family 10 (SF-10) District. Beyond this is Glenn Avenue, which is designated as a R2 (*i.e. residential, two* [2] lane, undivided roadway) on the Master Thoroughfare Plan contained within the OURHometown Vision 2040 Comprehensive Plan.

East: Directly east of the subject property is S. Alamo Road, which is designated as a R2 (*i.e. residential, two* [2] lane, undivided roadway) on the Master Thoroughfare Plan contained in the OURHometown Vision 2040 Comprehensive Plan. Beyond this are three (3) lots developed with residential homes (801, 803, & 805 S. Alamo Road) that are zoned Zero Lot Line (ZL-5) District. East of this is a parking lot situated on a 1.80-acre parcel of land zoned General Retail (GR) District. Beyond this is S. Goliad Street, which is identified as a P6D (*i.e. principal arterial, six lane* [6] lane, divided roadway) on the Master Thoroughfare Plan contained within the OURHometown Vision 2040 Comprehensive Plan.

<u>West</u>: Directly west of the subject property is one (1) vacant parcel of land (709 Forest Trace) and two (2) lots developed with single-family homes (711 & 713 Forest Trace). All of these properties are zoned Single Family 10 (SF-10) District. Beyond this is Forest Trace, which is designated as a R2 (*i.e. residential, two* [2] lane, undivided roadway) on the Master Thoroughfare Plan contained within the OURHometown Vision 2040 Comprehensive Plan. Beyond this are two (2) rows of residential homes that are zoned Single Family 10 (SF-10) District.

CHARACTERISTICS OF THE REQUEST

The applicant has submitted an application and photos requesting to permit a 288 SF greenhouse (*i.e. accessory building*) that was constructed without a building permit. The applicant has indicated that the accessory building is ten (10) feet in height and is situated on a gravel foundation. Based on the information provided by the applicant, the accessory building is 12-feet by 24-feet (*or 288 SF*). The exterior of the building is composed of a wood frame, with aluminum supports, and plexiglass panels. The proposed building is situated at the rear of the southernmost lot that makes up a portion of the subject property. This structure is approximately situated 8.25-feet from the rear property line and 17.67-feet from the southern side yard property line.

CONFORMANCE TO THE CITY'S CODES

According to Subsection 07.04, Accessory Structure Development Standards, of Article 05, District Development Standards, of the Unified Development Code (UDC), the Single-Family 7 (SF-7) District allows a total of two (2) accessory buildings each being 144 SF in size or one (1) accessory building at 144 SF in size and one (1) detached garage at 625 SF in size. In addition, accessory buildings are limited to a maximum height of 15-feet and a minimum setback of three (3) feet from the rear property line and six (6) feet from the side property line. Accessory buildings are required to have a minimum of six (6) feet of separation from any other primary or accessory structure. This section of the code goes on to state, "(a)ccessory buildings and structures shall be architecturally compatible with the primary structure, and be situated behind the front façade of the primary structure ... [and] (a)ccessory buildings and structures not meeting the size requirements stipulated by this section shall require a Specific Use Permit (SUP)."

STAFF ANALYSIS

In this case, the applicant's request conforms with the setback and height requirements for accessory buildings; however, the size of the accessory building exceeds the maximum permissible size by 144 SF. Staff performed a review using aerial imagers of the surrounding area (i.e. a total of 26 single-family homes are in this area) and determined only two (2) of the 26 homes surveyed had accessory structures. These accessory structures were estimated to measure 90 SF and 616 SF. Staff should note that the existing accessory structure does not have a concrete foundation, and as part of the draft ordinance for this Specific Use Permit (SUP) request a condition of approval allows the structure to remain on the existing gravel foundation. With this being said, the approval of a Specific Use Permit (SUP) request is a discretionary decision for the City Council pending a recommendation from the Planning and Zoning Commission.

NOTIFICATIONS

On April 26, 2021, staff mailed 88 notices to property owners and occupants within 500-feet of the subject property. Staff also notified the Brent Creek Condos, Stonebridge Meadows, and the Highridge Estates Homeowners Associations (HOAs), which is are the only HOA's/Neighborhood Organizations within 1,500-feet of the subject property participating in the Neighborhood Notification Program. Additionally, staff posted a sign on the subject property, and advertised the public hearings in the Rockwall Herald Banner as required by the Unified Development Code (UDC). At the time this report was drafted staff had received one (1) notice within the notification area in opposition to the applicant's request.

CONDITIONS OF APPROVAL

If the City Council chooses to approve the applicant's request for a <u>Specific Use Permit (SUP)</u> for an accessory building on a gravel foundation that exceeds the maximum permissible size, then staff would propose the following conditions of approval:

- (1) The applicant shall be responsible for maintaining compliance with the operational conditions contained in the Specific Use Permit (SUP) ordinance and which are detailed as follows:
 - (a) The Accessory Building shall generally conform to the concept plan depicted in Exhibit 'B' of the draft ordinance.
 - (b) The Accessory Building shall not exceed a maximum size of 288 SF.
 - (c) The subject property shall not have more than one (1) accessory building.
- (2) Any construction resulting from the approval of this Specific Use Permit (SUP) shall conform to the requirements set forth by the Unified Development Code (UDC), the International Building Code (IBC), the Rockwall Municipal Code of Ordinances, city adopted engineering and fire codes and with all other applicable regulatory requirements administered and/or enforced by the state and federal government.

PLANNING AND ZONING COMMISSION

On May 11, 2021, the Planning and Zoning Commission approved a motion to recommend approval of the Specific Use Permit (SUP) by a vote of 4-1, with Commissioner Womble dissenting and Commissioners Moeller and Conway absent.



DEVELOPMENT APPLICATION

DEVELOPMENT APPLICATION

City of Rockwall Planning and Zoning Department 385 S. Goliad Street Rockwall, Texas 75087

STAFF	HSF	ONIV	

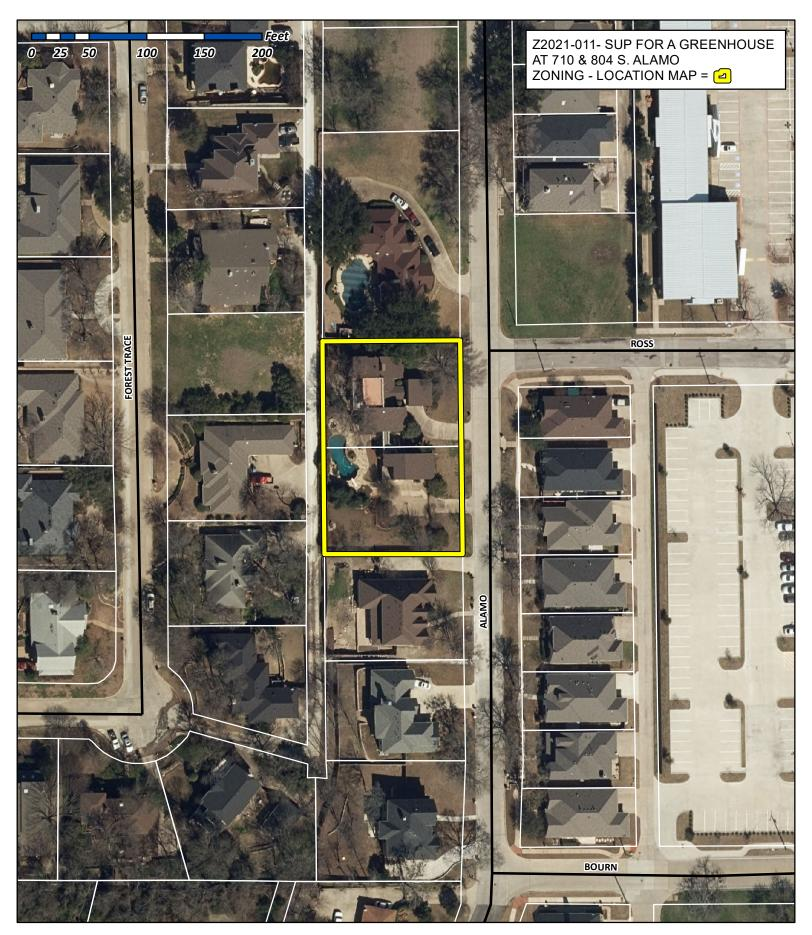
PLANNING & ZONING CASE NO. Z2021-011

<u>NOTE:</u> THE APPLICATION IS NOT CONSIDERED ACCEPTED BY THE CITY UNTIL THE PLANNING DIRECTOR AND CITY ENGINEER HAVE SIGNED BELOW.

DIRECTOR OF PLANNING:

CITY ENGINEER:

PLEASE CHECK THE APPROPRIATE BOX BELOW TO INDICATE THE TYPE OF	DEVELOPMENT REQUEST [SELECT ONLY ONE BOX]:
PLATTING APPLICATION FEES: MASTER PLAT (\$100.00 + \$15.00 ACRE) PRELIMINARY PLAT (\$200.00 + \$15.00 ACRE) FINAL PLAT (\$300.00 + \$20.00 ACRE) REPLAT (\$300.00 + \$20.00 ACRE) AMENDING OR MINOR PLAT (\$150.00) PLAT REINSTATEMENT REQUEST (\$100.00) SITE PLAN APPLICATION FEES: SITE PLAN (\$250.00 + \$20.00 ACRE) AMENDED SITE PLAN/ELEVATIONS/LANDSCAPING PLAN (\$100.00)	ZONING APPLICATION FEES: ZONING CHANGE (\$200.00 + \$15.00 ACRE) PERMIT (\$200.00 + \$15.00 ACRE) PD DEVELOPMENT PLANS (\$200.00 + \$15.00 ACRE) OTHER APPLICATION FEES: TREE REMOVAL (\$75.00) VARIANCE REQUEST (\$100.00) NOTES: IN DETERMINING THE FEE, PLEASE USE THE EXACT ACREAGE WHEN MULTIPLYING BY THE PER ACRE AMOUNT. FOR REQUESTS ON LESS THAN ONE ACRE, ROUND UP TO ONE (1) ACRE.
PROPERTY INFORMATION [PLEASE PRINT]	
ADDRESS 804 S. Alamo Ro	pad
SUBDIVISION Highridge Est	LOT 5 BLOCK A
GENERAL LOCATION	
ZONING, SITE PLAN AND PLATTING INFORMATION (PLEASE	PRINT]
CURRENT ZONING	CURRENT USE
PROPOSED ZONING	PROPOSED USE
ACREAGE LOTS [CURRENT]	LOTS [PROPOSED]
	AT DUE TO THE PASSAGE OF <u>HB3167</u> THE CITY NO LONGER HAS FLEXIBILITY WITH STAFF'S COMMENTS BY THE DATE PROVIDED ON THE DEVELOPMENT CALENDAR WILL
OWNER/APPLICANT/AGENT INFORMATION (PLEASE PRINT/CHE	CK THE PRIMARY CONTACT/ORIGINAL SIGNATURES ARE REQUIRED]
DOWNER Kristi Bryant	DAPPLICANT Same
	CONTACT PERSON _
ADDRESS 710 S. Alamo Rd	ADDRESS
CITY, STATE & ZIP ROCKWALL TX 75087	CITY, STATE & ZIP
PHONE 972 - 989 - 7005	PHONE
E-MAIL Kristiand brent a) gmail.com	A E-MAIL
NOTARY VERIFICATION [REQUIRED] BEFORE ME, THE UNDERSIGNED AUTHORITY, ON THIS DAY PERSONALLY APPEARED STATED THE INFORMATION ON THIS APPLICATION TO BE TRUE AND CERTIFIED THE I	Kristi + Brent Bryant undersigned, who
TO COVER THE COST OF THIS APPLICATION, HAS APPLICATION, I AGREE	LINFORMATION SUBMITTED HEREIN IS TRUE AND CORRECT: AND THE APPLICATION FEE OF BEEN PAID TO THE CITY OF ROCKWALL (N. THIS THE DAY OF THE THE CITY OF ROCKWALL (I.E. "CITY") IS AUTHORIZED AND PERMITTED TO PROVIDE ALSO AUTHORIZED AND PERMITTED TO REPRODUCE ANY COPYRIGHTED INFORMATION CIATED OR IN RESPONSE TO A RECUEST LINE PUBLICATION OF MATION.
GIVEN UNDER MY HAND AND SEAL OF OFFICE ON THIS THE 16 DAY OF APOWNER'S SIGNATURE	VICKY MORTON My Notary ID # 126778218 Expires March 8, 2023
NOTARY PUBLIC IN AND FOR THE STATE OF TEXAS	Morten March 8, 2023





City of Rockwall

Planning & Zoning Department 385 S. Goliad Street Rockwall, Texas 75032 (P): (972) 771-7745 (W): www.rockwall.com The City of Rockwall GIS maps are continually under development and therefore subject to change without notice. While we endeavor to provide timely and accurate information, we make no guarantees. The City of Rockwall makes no warranty, express or implied, including warranties of merchantability and fitness for a particular purpose. Use of the information is the sole responsibility of the user.

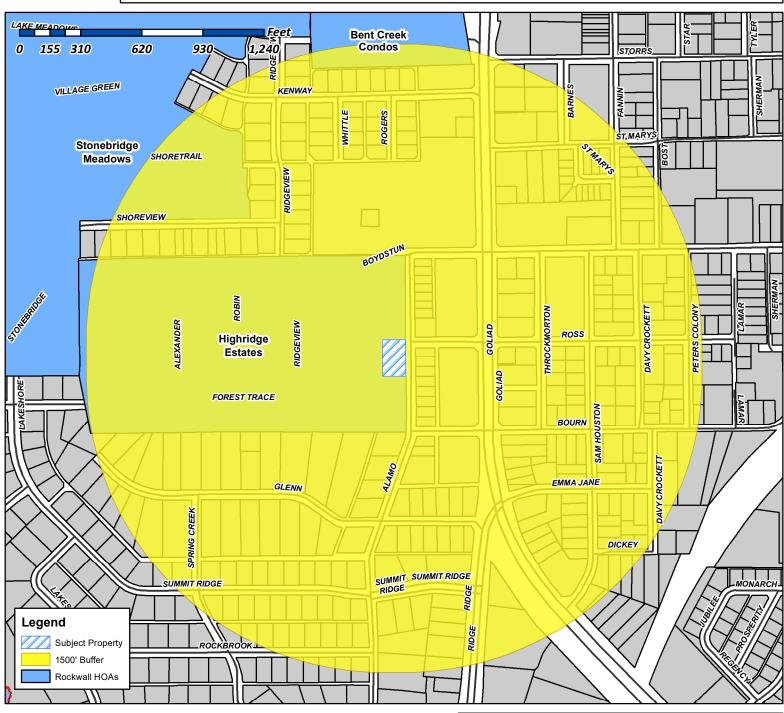




City of Rockwall

Planning & Zoning Department 385 S. Goliad Street Rockwall, Texas 75087 (P): (972) 771-7745 (W): www.rockwall.com The City of Rockwall GIS maps are continually under development and therefore subject to change without notice. While we endeavor to provide timely and accurate information, we make no guarantees. The City of Rockwall makes no warranty, express or implied, including warranties of merchantability and fitness for a particular purpose. Use of the information is the sole responsibility of the user.





Case Number: Z2021-011

Case Name: SUP for A Greenhouse

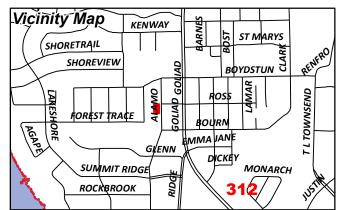
Case Type: Zoning

Zoning: Single-Family 10 (SF-10) District

Case Address: 710 & 804 S. Alamo Road

Date Created: 4/19/2021

For Questions on this Case Call (972) 771-7745



Lee, Henry

From: Gamez, Angelica

Sent: Friday, April 23, 2021 3:34 PM

Cc: Miller, Ryan; Gonzales, David; Lee, Henry **Subject:** Neighborhood Notification Map [Z2021-011]

Attachments: Public Notice (04.27.2021).pdf; HOA Map Z2021-011.pdf

HOA/Neighborhood Association Representative:

Per your participation in the <u>Neighborhood Notification Program</u>, you are receiving this notice to inform your organization that a zoning case has been filed with the City of Rockwall that is located within 1,500-feet of the boundaries of your neighborhood. As the contact listed for your organization, you are encouraged to share this information with the residents of your subdivision. Please find the attached map detailing the property requesting to be rezoned in relation to your subdivision boundaries. Additionally, below is the summary of the zoning case that will be published in the Rockwall Herald Banner on <u>April 23, 2021</u>. The Planning and Zoning Commission will hold a public hearing on <u>Tuesday, May 11, 2021 at 6:00 PM</u>, and the City Council will hold a public hearing on <u>Monday, May 17, 2021 at 6:00 PM</u>. Both hearings will take place at 6:00 PM at City Hall, 385 S. Goliad, Rockwall, TX 75087.

All interested parties are encouraged to submit public comments via email to Planning@rockwall.com at least 30 minutes in advance of the meeting. Please include your name, address, and the case number your comments are referring to. These comments will be read into the record during each of the public hearings. Additional information on all current development cases can be found on the City's website:

https://sites.google.com/site/rockwallplanning/development/development-cases.

Z2021-011 SUP for an Accessory Building

Hold a public hearing to discuss and consider a request by Kristi Bryant for the approval of a <u>Specific Use Permit (SUP)</u> for an *Accessory Building* for the purpose of allowing an existing greenhouse on a 0.496-acre tract of land identified as Lot 5 & 6, Block A, Highridge Estates Addition, City of Rockwall, Rockwall County, Texas, zoned Single-Family 10 (SF-10) District, addressed as 710 & 804 S. Alamo Street, and take any action necessary.

Thank you,

Angelica Gamez

Planning & Zoning Coordinator City of Rockwall 972.771.7745 Office 972.772.6438 Direct http://www.rockwall.com/planning/

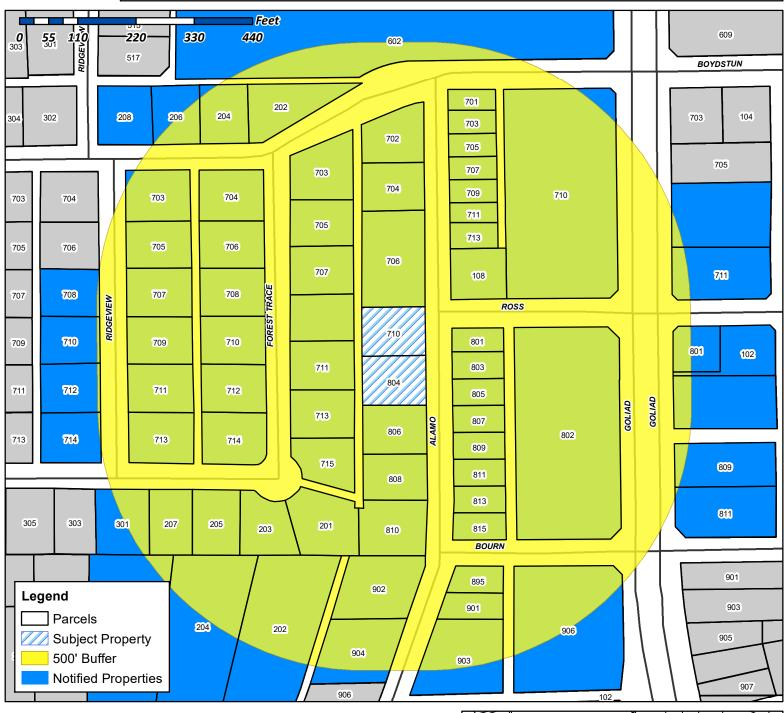
This email was scanned by Bitdefender



City of Rockwall

Planning & Zoning Department 385 S. Goliad Street Rockwall, Texas 75087 (P): (972) 771-7745 (W): www.rockwall.com The City of Rockwall GIS maps are continually under development and therefore subject to change without notice. While we endeavor to provide timely and accurate information, we make no guarantees. The City of Rockwall makes no warranty, express or implied, including warranties of merchantability and fitness for a particular purpose. Use of the information is the sole responsibility of the user.





Case Number: Z2021-011

Case Name: SUP for A Greenhouse

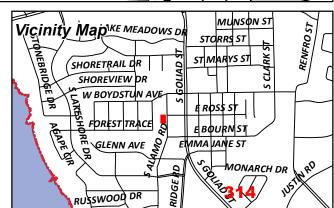
Case Type: Zoning

Zoning: Single-Family 10 (SF-10) District

Case Address: 710 & 804 S. Alamo Road

Date Created: 4/19/2021

For Questions on this Case Call (972) 771-7745



= PROPERTY OWNER NOTIFICATION RECIEVED

EDWARDS JASON 10 DANCING WATERS ROCKWALL, TX 75032 BAUMANN HARRY EDWARD 10 WATERS EDGE CT HEATH, TX 75032 LIVAY LLC 1009 HOT SPRINGS DR ALLEN, TX 75013

ROHLF DAVID E 102 E ROSS AVE ROCKWALL, TX 75087

MILLS CHARLES O 108 ROSS AVE ROCKWALL, TX 75087 MCCAMPBELL CHARLES C & PATRICIA S 1203 WYNDEN CREEK DR HOUSTON, TX 77056

ADLOR ENTERPRISES LLC 1208 S LAKESHORE DR ROCKWALL, TX 75087 OTTO IRIS 1502 S 1ST ST STE 3 GARLAND, TX 75040 SCROGGS CHARLES E AND MARLA D 1748 BISON MEADOW LANE HEATH, TX 75032

RADNEY JAMES C 1972 CR 2296 QUINLAN, TX 75474 HUTTO JENNIFER L AND MICHAEL 201 FOREST TRACE ROCKWALL, TX 75087 SHIPMAN EARL RAPHE & DELAMIE 202 GLENN AVE ROCKWALL, TX 75087

LAZY DALE PARTNERS LP 202 N SAN JACINTO ST ROCKWALL, TX 75087 RUESS JOHN CHARLES & KATHY LEA 202 W BOYDSTUN ST ROCKWALL, TX 75087 STOVALL RAYMOND P 203 FOREST TRACE ROCKWALL, TX 75087

CHANHMISAY KESONE & SYAMPHAY 204 GLENN AVE ROCKWALL, TX 75087 MARKS RICHARD R & JUNE
TRUSTEES OF THE MARKS FAMILY LIVING TRUST
204 W BOYDSTUN AVE
ROCKWALL, TX 75087

HAYDICKY JOSEPH N 205 FOREST TRACE ROCKWALL, TX 75087

ANGIEL JOHN H & KAY M 206 GLENN AVE ROCKWALL, TX 75087 UPTON RHONDA D AND CHUCK L 206 W BOYDSTUN AVE ROCKWALL, TX 75087 TABOR WHITNEY J 207 FOREST TRACE ROCKWALL, TX 75087

JUSTICE BLAKE AND CHELSEA 208 BOYDSTUN AVE ROCKWALL, TX 75087 STOVALL RAYMOND P 2404 DOVE CREEK DR LITTLE ELM, TX 75068 ST CLAIR DOUG & KELLY 301 FOREST TRACE ROCKWALL, TX 75087

FIRST BAPTIST CHURCH OF ROCKWALL 602 S GOLIAD ROCKWALL, TX 75087 FIRST BAPTIST CHURCH OF ROCKWALL 610 S GOLIAD ST ROCKWALL, TX 75087 DELGADILLO VICTORIA E 6104 LYNDON B JOHNSON FREEWAY APT#2502 DALLAS, TX 75240

SCUDDER PERRIN AND SHELLY K HARPER 664 SORITA CIR HEATH, TX 75032 REED DARLENE 701 S ALAMO RD ROCKWALL, TX 75087 OTTO IRIS 702 S ALAMO DR ROCKWALL, TX 75087 BONFANTE VITTORIO & ANGELA 703 FOREST TRCE ROCKWALL, TX 75087 JOHNSON ROBERT M AND CATHY 703 RIDGEVIEW DRIVE ROCKWALL, TX 75087 BAUMANN HARRY EDWARD 703 S ALAMO ROCKWALL, TX 75087

FREED SARAH 704 FOREST TRACE ROCKWALL, TX 75087 MILLS CHARLES O 704 S ALAMO DR ROCKWALL, TX 75087 MEINECKE ANGELA AND JEFFERY 705 FOREST TRACE ROCKWALL, TX 75087

SCHLUMPF REVOCABLE TRUST C/O ROBERT LOUIS AND 705 RIDGEVIEW DR ROCKWALL, TX 75087

SCUDDER PERRIN AND SHELLY K HARPER 705 S ALAMO ROCKWALL, TX 75087 FORD CLYDE G 706 FOREST TRACE ROCKWALL, TX 75087

MILLS CHARLES O 706 S ALAMO RD ROCKWALL, TX 75087 WRIGHT MELISSA ANN &
DAVID SCOTT
707 FOREST TRCE
ROCKWALL, TX 75087

BRADFORD KENNETH AND LESLIE 707 RIDGEVIEW DR ROCKWALL, TX 75087

SCUDDER PERRIN AND SHELLY K HARPER 707 S ALAMO ROCKWALL, TX 75087

WILSON CATHI E AND GLEN H 708 FOREST TRACE ROCKWALL, TX 75087 FLOURA ROSEANN EXECUTOR 708 RIDGEVIEW DR ROCKWALL, TX 75087

FALCON ANN L & LEONARD 709 RIDGEVIEW DR ROCKWALL, TX 75087 FLEMING LINDA 709 S ALAMO RD ROCKWALL, TX 75087 PERSYN KYLE AND LINDSEY 710 FOREST TRACE ROCKWALL, TX 75087

RADNEY JAMES C 710 RIDGEVIEWDR ROCKWALL, TX 75087 BRYANT KRISTI & BRENT 710 S ALAMO ROAD ROCKWALL, TX 75087 FIRST BAPTIST CHURCH OF ROCKWALL 710 S GOLIAD ST ROCKWALL, TX 75087

SMITH MARY AND KEITH H 711 FOREST TRACE ROCKWALL, TX 75087 CONWAY SCOTT A & DEIRDRE M 711 RIDGEVIEW ROCKWALL, TX 75087 POPP KATHLEEN 711 S ALAMO ROCKWALL, TX 75087

MILLER FRANK 711 S GOLIAD ST ROCKWALL, TX 75087 GRAY JIM & KATHERINE 712 FOREST TRCE ROCKWALL, TX 75087 MORI DANIEL J & JUDY 712 RIDGEVIEW DR ROCKWALL, TX 75087

HILLMAN DORIANN E 713 FOREST TRACE ROCKWALL, TX 75087 COHEN MARK A 713 RIDGEVIEW DR ROCKWALL, TX 75087 SHERA DEBORAH K 713 S ALAMO RD ROCKWALL, TX 75087 COLLETT CYNTHIA DAVISS 714 FOREST TRCE ROCKWALL, TX 75087 SIPLE MARIAN C 714 RIDGEVIEW DR ROCKWALL, TX 75087 DELBOSQUE ROLOLFO & LORENA P 715 FOREST TRCE ROCKWALL, TX 75087

LEITHE KURT 7702 STONEHAVEN DR ROWLETT, TX 75089 WATSON RONNIE BILL AND BARBARA JEAN 801 S ALAMO ROAD ROCKWALL, TX 75087 DELGADILLO VICTORIA E 801 S GOLIAD ROCKWALL, TX 75087

FIRST BAPTIST CHURCH OF ROCKWALL 802 S GOLIAD ROCKWALL, TX 75087 TALLEY CRAIG J AND JAMIE S 803 S ALAMO RD ROCKWALL, TX 75087 BRYANT KRISTI & BRENT 804 S ALAMO DR ROCKWALL, TX 75087

LOTT JOHN DOUGLAS AND CYNTHIA 805 S ALAMO RD ROCKWALL, TX 75087 FRENCH SHARON K LIVING TRUST SHARON K FRENCH, TRUSTEE 806 SOUTH ALAMO ROAD ROCKWALL, TX 75087

MCCAMPBELL CHARLES C & PATRICIA S 807 S ALAMO RD ROCKWALL, TX 75087

KELLY RYAN AND LACEY WALLACE 808 S ALAMO ROAD ROCKWALL, TX 75087

LAZY DALE PARTNERS LP 809 ALAMO RD ROCKWALL, TX 75087 LIVAY LLC 809 S GOLIAD ROCKWALL, TX 75087

BRANNON CHRISTOPHER AND MELANIE 810 S ALAMO ROAD ROCKWALL, TX 75087 SHIELDS MIKE AND DEBBIE 811 S ALAMO RD ROCKWALL, TX 75087 EDWARDS JASON 811 S GOLIAD ROCKWALL, TX 75087

SCROGGS CHARLES E AND MARLA D 813 S ALAMO RD ROCKWALL, TX 75087 RAMSEY JUDY LYNN 815 S ALAMO RD ROCKWALL, TX 75087 BRUNNER WILLIAM E & MARGIE L 895 S ALAMO ROAD ROCKWALL, TX 75087

ROCHIER KELLY BRUNNER 901 S ALAMO RD ROCKWALL, TX 75087 ANDREWS VIRGINIA 902 S ALAMO ROCKWALL, TX 75087 COMPTON EARL D AND BETH C ROETHER 903 S ALAMO ROCKWALL, TX 75087

PRESLEY ELIZABETH 904 S ALAMO RD ROCKWALL, TX 75087 ADLOR ENTERPRISES LLC 906 S GOLIAD ROCKWALL, TX 75087 ROHLF DAVID E PO BOX 1137 ROCKWALL, TX 75087

ANDREWS VIRGINIA PO BOX 254 REPUBLIC, MO 65738 Property Owner and/or Resident of the City of Rockwall:

You are hereby notified that the City of Rockwall Planning and Zoning Commission and City Council will consider the following application:

Case No. Z2021-011: SUP for an Accessory Building

Hold a public hearing to discuss and consider a request by Kristi Bryant for the approval of a Specific Use Permit (SUP) for an Accessory Building for the purpose of allowing an existing greenhouse on a 0.496-acre tract of land identified as Lot 5 & 6, Block A, Highridge Estates Addition, City of Rockwall, Rockwall County, Texas, zoned Single-Family 10 (SF-10) District, addressed as 710 & 804 S. Alamo Street, and take any action necessary.

For the purpose of considering the effects of such a request, the Planning and Zoning Commission will hold a public hearing on <u>Tuesday, May 11, 2021 at 6:00 PM</u>, and the City Council will hold a public hearing on <u>Monday, May 17, 2021 at 6:00 PM</u>. These hearings will be held in the City Council Chambers at City Hall, 385 S. Goliad Street.

As an interested property owner, you are invited to attend these meetings. If you prefer to express your thoughts in writing please return the form to:

Henry Lee

Rockwall Planning and Zoning Dept. 385 S. Goliad Street Rockwall, TX 75087

You may also email your comments to the Planning Department at planning@rockwall.com. If you choose to email the Planning Department please include your name and address for identification purposes.

Your comments must be received by Monday, May 17, 2021 at 4:00 PM to ensure they are included in the information provided to the City Council.

Sincerely,

Ryan Miller, AICP
Director of Planning & Zoning





MORE INFORMATION ON THIS CASE CAN BE FOUND AT: https://sites.google.com/site/rockwallplanning/development/development-cases

- · - PLEASE RETURN THE BELOW FORM - · - · - · - · - · - · - · - · - · -
Case No. Z2021-011: Specific Use Permit for Accessory Building
Please place a check mark on the appropriate line below:
☐ I am in favor of the request for the reasons listed below.
☐ I am opposed to the request for the reasons listed below.
Name:
Address:

Tex. Loc. Gov. Code, Sec. 211.006 (d) If a proposed change to a regulation or boundary is protested in accordance with this subsection, the proposed change must receive, in order to take effect, the affirmative vote of at least three-fourths of all members of the governing body. The protest must be written and signed by the owners of at least 20 percent of either: (1) the area of the lots or land covered by the proposed change; or (2) the area of the lots or land immediately adjoining the area covered by the proposed change and extending 200 feet from that area.

PLEASE SEE LOCATION MAP OF SUBJECT PROPERTY ON THE BACK OF THIS NOTICE

Lee, Henry

From:	Planning
Sent:	Friday, April 23, 2021 8:04 AM
To:	Lee, Henry
Subject:	FW: Zoning notice at 710 S. Alamo Rd
From: Sharon Edwa Sent: Thursday, Apr To: Planning	il 22, 2021 3:15 PM
Subject: Zoning not	ice at 710 S. Alamo Rd
that does not match the The greenhouse is in wais The barn type struct my fence on open grow The family also parks back yard in tents. The Please update me on the I expect due process of precise adherence to compare the that the transfer of the transfer	
Sent from my Verizon LO	G Smartphone
Semifrom my verizon Ex	s omat prone
This email was scanned	ed by Bitdefender
	email originated from outside of the organization. Do not click links or open ss you recognize the sender and know the content is safe.
This email was scanne	ed by Bitdefender

Property Owner and/or Resident of the City of Rockwall:

You are hereby notified that the City of Rockwall Planning and Zoning Commission and City Council will consider the following application:

Case No. Z2021-011: SUP for an Accessory Building

Hold a public hearing to discuss and consider a request by Kristi Bryant for the approval of a Specific Use Permit (SUP) for an Accessory Building for the purpose of allowing an existing greenhouse on a 0.496-acre tract of land identified as Lot 5 & 6, Block A, Highridge Estates Addition, City of Rockwall, Rockwall County, Texas, zoned Single-Family 10 (SF-10) District, addressed as 710 & 804 S. Alamo Street, and take any action necessary.

For the purpose of considering the effects of such a request, the Planning and Zoning Commission will hold a public hearing on Tuesday, May 11. 2021 at 6:00 PM, and the City Council will hold a public hearing on Monday, May 17, 2021 at 6:00 PM. These hearings will be held in the City Council Chambers at City Hall, 385 S. Goliad Street.

As an interested property owner, you are invited to attend these meetings. If you prefer to express your thoughts in writing please return the form to:

Henry Lee

Rockwall Planning and Zoning Dept. 385 S. Goliad Street Rockwall, TX 75087

You may also email your comments to the Planning Department at planning@rockwall.com. If you choose to email the Planning Department please include your name and address for identification purposes.

Your comments must be received by Monday, May 17, 2021 at 4:00 PM to ensure they are included in the information provided to the City Council.

Sincerely,

Ryan Miller, AICP Director of Planning & Zoning USE THIS OR CODE TO GO DIRECTLY TO THE WEBSITE



MORE INFORMATION ON THIS CASE CAN BE FOUND AT: https://sites.google.com/site/rockwallplanning/development/development-cases

PLEASE RETURN THE BELOW FORM -----Case No. Z2021-011: Specific Use Permit for Accessory Building

Please place a check mark on the appropriate line below:

I am in favor of the request for the reasons listed below.

I am opposed to the request for the reasons listed below.

Unsightly and Unsafe Blocks Drainage Breaks Precedent

Address:

Sharon French 806 S. Alamo Pd Pochwall, TX75087

Tex. Loc. Gov. Code, Sec. 211.006 (d) If a proposed change to a regulation or boundary is protested in accordance with this subsection, the proposed change must receive, in order to take effect, the affirmative vote of at least three-fourths of all members of the governing body. The protest must be written and signed by the owners of at least 20 percent of either: (1) the area of the lots or land covered by the proposed change; or (2) the area of the lots or land immediately adjoining the area covered by the proposed change and extending 200 feet from that area.

PLEASE SEE LOCATION MAP OF SUBJECT PROPERTY ON THE BACK OF THIS NOTICE

Dear City Commissioners and Board,

I am writing today in reference to Z2021-011 request by Kristi Bryant for a special use permit for an accessory building greenhouse discussed in the April 27th Planning and zoning meeting. I own the property at 806 S. Alamo Rd adjacent to Mrs. Bryant.

My concern today is upholding a standard that is consistent with Rockwall living. It is not to find fault or assign blame to anyone. This community prides itself in development and new growth. As we grow we need to follow ordinances and regulations while we exemplify consideration for our neighborhoods.

High Ridge Estates was developed in the 1970's and contains infrastructure not current as modern cities. Lot to Lot Drainage is the standard of the day in my neighborhood. Water roars though the streets, across property lines, and empties into drainage confluences. Storm and sewer drains are either absent or improperly placed.

When accessory structures are relocated against city ordinances and without proper permits the outcome can be devastating to other homeowners. My property is living proof of these conditions.

As city improvements and infrastructure upgrades began, my neighborhood was not included in the projects. I was told it was too expensive to tie in to these upgrades and would require securing extra funds through bonds. Over the past 3 to 5 years I have been battling flooding from street runoff and adjacent neighbor properties. None of those damages were covered by homeowners insurance or FEMA. I have had conversations with city engineers and neighbors about my concerns.

I have spent more than \$75,000 restoring my property from damage and that does not include my swimming pool. For a single mother those costs were financially devastating. I have worked very hard to provide a nice home for my family. This was a serious economic investment. Restoration required engineered retaining walls, 3 patios, decking, fences, a French drainage system and catch basins to make my property usable and accessible. Water shed and poor drainage eroded and damaged my property. Some of those repairs bettered 804 S. Alamo Rd and prevented more damage to my own property. All repairs were permitted and performed to code standards. All contractor deficiencies were corrected.

Barbara Merriman sold her home at 804 S. Alamo Rd in 2019 to Brent and Kristy Bryant for cash and avoided disclosing the issues and paying for those repairs. The Bryant's did not pay the contractor for those repairs and I was subsequently charged.

Last February I began to notice tree clearing and open burning during ban periods at 804 S. Alamo Rd. On Feb 26th I called the fire department and sprayed my fence and surrounding ground when the flames rose above my 8 foot fence. The burning continued.

The evening of March 5th I noticed more burning and heard hydraulic lift and air brake sounds. I was unable to determine the source until the following morning when a very large structure was dropped.

I have included a flash drive of photos and video to assist with my explanation. Please refer to the photos titled 804 S. Alamo Accessory Building View. In the photos you will see the structure is visible from each angle of my property (i.e. pool area, sun patio, garage, drive way, mailbox, and street.) You will also notice the structure was not preexisting in my photo from 2/11/21.

This 12 ft. x24 ft. weathered barn like structure with a shiny metal roof rises 3 to 4 feet above my 8 foot fence. In full sun, sunshades are required to avoid blinding glare. In the photo there appears to be a sandy base flanked by railroad ties not fastened together. The structure does not appear to be anchored to any foundation and yet sits more than 8 feet above homes below. Please refer to the photos titled Elevation Viewpoint and Viewpoint Prior and Post Structure.

With the sticky clay soil and high ground water, the building is very unstable. Please refer to the videos titled Bryant runoff North to South and Driveway. You can see the watershed from the Bryant's property in the corner where the building sits as well as water rushing onto my driveway. Please also view the other mp4 and quick time videos. Water sheds in the area

- 1) East to West across S. Alamo Rd into my lawn as seen in the video of the stairs
- 2) North to South in the drainage confluence in the alley below, parallel to S. Alamo Rd and Forest Trace as seen jumping the curb in the alley video
- 3) East to West down the drainage flew adjacent to my property at 806 S. Alamo Rd as seen in the video of the drainage confluence
- 4) North to South from 804 S. Alamo Rd onto my driveway and into my garage
- 5) Corner of 804 S. Alamo Rd. into the alley below and under my fence

Events such as these are ongoing and contributed to my property damages, requiring repairs. Poor drainage creates perfect conditions for mosquitos and termites. I noticed today a termite exterminator was onsite at 804 S. Alamo Rd.

Please refer to photos titled 806 S. Alamo Renovations and Drains. The drain boxes, I purchased and paid for installation, are buried by debris, mud and are blocked by the accessory structure and additional railroad ties. My property is once again impacted in spite of repairs. I noticed the effects after the structure arrived. Please refer to the photo titled mudflow.

Mrs. Bryant said on April 27th "She liked our neighborhood because there were no rules." She stated," the structure arrived as a gift from her mother in law." She indicated she didn't have fore knowledge on an item that was big enough to require a permit for shipping along highways and roads and a shipping address before departure. The building has a base of sand and railroad ties underneath that required time to assemble prior to arrival. My property is frequented and dusted by blowing sand since the install. Additionally, Mrs. Bryant said," A solid foundation would be bad for her cactus due to poor drainage." Humidity in a greenhouse is bad for desert dwelling cactus too and so are floods. Mrs. Bryant

referred to her accessory building as a "she shed". She said,' Isn't it cute. It's for her cactus. Again what is the purpose for this 2nd accessory structure in addition to her detached garage?

Trees were cleared and burned several weeks prior to the arrival of the structure. Mrs. Bryant stated," If she had known size restrictions she would have chosen something else." She implicated herself for not checking into the rules or obtaining a permit prior to ordering and arrival. The structure is twice what is allowed and bigger than my swimming pool. The size is characteristic of a commercial application and institutional learning. Permits are required for both situations in a residential neighborhood.

Previously Ms. Bryant parked a school bus on the city streets, driveway, and on her lawn. She claimed it was her art studio where she taught classes. Additionally she has frequent visitor traffic and large gatherings. Multiple guests have camped in tent s on her property. Mrs. Bryant's intent for use needs to be carefully examined based on her history.

My three areas of major concern are as follow

- 1) The Bryant's accessory structure is unsightly, dangerous, visible from each angle of my property and does not match the surroundings aesthetically
- 2) The accessory structure was not existing but was transported in and now requires zone changes and exceptions to the rules. A permit was not obtained prior and the building is not within sizing guidelines. The building also is not properly supported without a secure foundation. If this structure is allowed to remain it sets a new precedent that opens opportunity for future violations and will decrease property value. Today's cactus house is tomorrow's chicken coup, dog kennel, horse stable, sheep pen, or multiple resident low rent housing, or commercial warehouse.
- 3) The accessory structure blocks critical drainage to the confluence and redirects water to my property causing potential property damage. This has greater environmental impact on watershed.

If this new precedent is allowed to stand you face creating an arbitrary and capricious situation where one neighbor is favored over the other. When you justify the rules for one and break them for another you are in danger of violating the public trust and set a double standard. As city commissioners, zoning and planning committee, I encourage you to hold the line. Your fellow citizens are counting on you to do what is right when others try to bend the rules for their own interest. My story could be your daughter's, sister's, mother's, wife's, or best friend's future. Your duty is to protect the public. Do what is right. Thank you for your time and attention to this matter.

Sincerely,

Sharon French

806 S. Alamo Rd

Rockwall TX 75087



3/10/2021

BRYANT KRISTI & BRENT 710 S ALAMO ROAD ROCKWALL, TX 75087

NEIGHBORHOOD IMPROVEMENT SERVICES DEPARTMENT

RE: Notice of Code Violation
Case Number: CE2021-996

Legal Description: HIGHRIDGE EST, BLOCK A, LOT 5 Location: 710 S ALAMO RD, ROCKWALL, 75087

During a recent inspection of your property located at 710 S ALAMO RD, ROCKWALL, 75087, the following violation of the City of Rockwall Code of Ordinances has been identified:

Article XII, Sec 3, 3.1 Building Permits Required:

No building or other structure shall be erected, moved, added to, or structurally altered without a permit issued by the Building Official. A building permit shall not be issued except in conformity with the provisions of this Ordinance, unless otherwise authorized by the Board of Adjustment in the form of a variance as provided by this Ordinance.

PLEASE CONTACT BUILDING INSPECTIONS DEPARTMENT TO OBTAIN PERMIT FOR GREENHOUSE IN REAR YARD. 972-771-7709. THANK YOU.

assessorbling rockwall.com

The compliance date for the above noted violation is Ten (10) Days from the date of this letter. Failure to comply may result in the issuance of a citation or a case being filed in Municipal Court.

If I can be of any assistance, please contact me at

972-772-6437

Sincerely,

Jennifer Wolfe Neighborhood Improvement Services Email: jwolfe@rockwall.com



Map data @2021 , Map data @2021 20 ft

Green house here





















CITY OF ROCKWALL

ORDINANCE NO. 21-XX

SPECIFIC USE PERMIT NO. S-XXX

AN ORDINANCE OF THE CITY COUNCIL OF THE CITY OF ROCKWALL, TEXAS, **AMENDING** THE UNIFIED DEVELOPMENT CODE (UDC) [ORDINANCE NO. 20-02] OF THE CITY OF ROCKWALL, ROCKWALL COUNTY, TEXAS, AS PREVIOUSLY AMENDED, SO AS TO GRANT A SPECIFIC USE PERMIT (SUP) TO ALLOW AN ACCESSORY BUILDING THAT EXCEEDS THE MAXIMUM ALLOWABLE SIZE ON A 0.496-ACRE TRACT OF LAND, IDENTIFIED AS LOTS 5 & 6, BLOCK A, HIGHRIDGE ESTATES ADDITION, CITY OF ROCKWALL, ROCKWALL COUNTY, TEXAS: AND MORE SPECIFICALLY DEPICTED AND DESCRIBED IN EXHIBIT 'A' OF THIS ORDINANCE: PROVIDING FOR SPECIAL CONDITIONS: PROVIDING FOR A PENALTY OF FINE NOT TO EXCEED THE SUM OF TWO THOUSAND DOLLARS (\$2,000.00) FOR EACH OFFENSE; PROVIDING FOR A SEVERABILITY CLAUSE; PROVIDING FOR A REPEALER CLAUSE; PROVIDING FOR AN EFFECTIVE DATE.

WHEREAS, the City has received a request from Kristi Bryant for the approval of a Specific Use Permit (SUP) to allow an *Accessory Building* that exceeds the maximum allowable size on a 0.496-acre tract of land described as Lots 5 & 6, Block A, Highridge Estates Addition, City of Rockwall, Rockwall County, Texas, zoned Single-Family 10 (SF-10) District, addressed as 710 & 804 S. Alamo Road, and being more specifically depicted and described in *Exhibit 'A'* of this ordinance, which herein after shall be referred to as the *Subject Property* and incorporated by reference herein; and

WHEREAS, the Planning and Zoning Commission of the City of Rockwall and the governing body of the City of Rockwall, in compliance with the laws of the State of Texas and the ordinances of the City of Rockwall, have given the requisite notices by publication and otherwise, and have held public hearings and afforded a full and fair hearing to all property owners generally, and to all persons interested in and situated in the affected area and in the vicinity thereof, the governing body in the exercise of its legislative discretion has concluded that the Unified Development Code (UDC) [Ordinance No. 20-02] of the City of Rockwall should be amended as follows:

NOW, THEREFORE, BE IT ORDAINED by the City Council of the City of Rockwall, Texas;

SECTION 1. That the Unified Development Code (UDC) [*Ordinance No. 20-02*] of the City of Rockwall, as heretofore amended, be and the same is hereby amended so as to grant a Specific Use Permit (SUP) allowing an *Accessory Building* as stipulated by Subsection 07.04, *Accessory Structure Development Standards*, of Article 05, *District Development Standards*, of the Unified Development Code (UDC) [*Ordinance No. 20-02*] on the *Subject Property*; and,

SECTION 2. That the Specific Use Permit (SUP) shall be subject to the requirements set forth in Subsection 07.04, *Accessory Structure Development Standards*, of Article 05, *District Development Standards*, of the Unified Development Code (UDC) [Ordinance No. 20-02] -- as

heretofore amended and as may be amended in the future --, and with the following conditions:

2.1. OPERATIONAL CONDITIONS

The following conditions pertain to the operation of an *Accessory Building* on the *Subject Property* and conformance to these conditions are required for continued operations:

- (1) The *Accessory Building* shall generally conform to the concept plan depicted in *Exhibit* 'B' of this ordinance.
- (2) The Accessory Building shall not exceed a maximum size of 288 SF.
- (3) The subject property shall not have more than one (1) accessory building.

2.2. COMPLIANCE

Approval of this ordinance in accordance with Subsection 02.02, *Specific Use Permits (SUP)*, of Article 11, *Development Applications and Review Procedures*, of the Unified Development Code (UDC) will require compliance to the following:

(1) Upon obtaining a *Building Permit*, should the homeowner fail to meet the minimum operational requirements set forth herein and outline in the Unified Development Code (UDC), the City Council may (after proper notice) initiate proceedings to revoke the Specific Use Permit (SUP) in accordance with Section 2.02(F), *Revocation*, of Article 11, *Development Applications and Review Procedures*, of the Unified Development Code (UDC).

SECTION 3. That the official zoning map of the City be corrected to reflect the changes in zoning described herein.

SECTION 4. That all ordinances of the City of Rockwall in conflict with the provisions of this ordinance be, and the same are hereby repealed to the extent of that conflict.

SECTION 5. Any person, firm, or corporation violating any of the provisions of this ordinance shall be deemed guilty of a misdemeanor and upon conviction shall be punished by a penalty of fine not to exceed the sum of *TWO THOUSAND DOLLARS* (\$2,000.00) for each offence and each and every day such offense shall continue shall be deemed to constitute a separate offense.

SECTION 6. If any section or provision of this ordinance or the application of that section or provision to any person, firm, corporation, situation or circumstance is for any reason judged invalid, the adjudication shall not affect any other section or provision of this ordinance or the application of any other section or provision to any other person, firm, corporation, situation or circumstance, and the City Council declares that it would have adopted the valid portions and applications of the ordinance without the invalid parts and to this end the provisions of this ordinance shall remain in full force and effect.

SECTION 7. That this ordinance shall take effect immediately from and after its passage.

PASSED AND APPROVED BY THE CITY COUNCIL OF THE CITY OF ROCKWALL, TEXAS, THIS THE 7TH DAY OF JUNE, 2021.

	Kevin Fowler, <i>Mayor</i>
ATTEST:	reviii i owiei, wayoi
Kristy Cole, City Secretary	
APPROVED AS TO FORM:	
Frank J. Garza, City Attorney	

1st Reading: <u>May 17, 2021</u>


2nd Reading: <u>June 7, 2021</u>

Exhibit 'A' Zoning Exhibit

<u>Address:</u> 710 & 804 S. Alamo Street <u>Legal Description:</u> Lots 5 & 6, Block A, Highridge Estates Addition



Exhibit 'B':
Site Plan



Z2021-011: SUP for Accessory Building Ordinance No. 21-XX; SUP # S-2XX

Page | 5



MEMORANDUM

TO: Mary Smith, Interim City Manager

CC: Honorable Mayor and City Council

FROM: Ryan Miller, Director of Planning and Zoning

DATE: May 17, 2021

Z2021-013; AMENDMENT TO SUBSECTION 06.15, LAKE RAY HUBBARD

TAKELINE OVERLAY (TL OV) DISTRICT, OF ARTICLE 05, DISTRICT

DEVELOPMENT STANDARDS, OF THE UNIFIED DEVELOPMENT CODE

(UDC)

Attachments

SUBJECT:

Case Memo

Memorandum to the City Council from April 5, 2021

Draft Ordinance

Summary/Background Information

Hold a public hearing to discuss and consider approval of an ordinance for a *Text Amendment* to Subsection 06.15, *Lake Ray Hubbard Takeline Overlay (TL OV) District* of Article 05, *District Development Standards*, of the Unified Development Code (UDC) [Ordinance No. 20-02] for the purpose of clarifying the requirements for temporary structures on leased property within the takeline area (1st Reading).

Action Needed

The City Council is being asked to approve or deny the proposed text amendment.



PHONE: (972) 771-7745 • EMAIL: PLANNING@ROCKWALL.COM

TO: Mayor and City Council

CC: Mary Smith, Interim City Manager

Joey Boyd, Assistant City Manager

FROM: Ryan Miller, *Director of Planning and Zoning*

DATE: May 17, 2021

SUBJECT: Z2021-013; Amendment to Subsection 06.15, Lake Ray Hubbard Takeline Overlay (TL OV)

District, of Article 05, District Development Standards, of the Unified Development Code

(UDC)

On April 5, 2021, the City Council directed staff to make a minor clarification to Subsection 06.15, *Lake Ray Hubbard Takeline Overlay (TL OV) District*, of Article 05, *District Development Standards*, of the Unified Development Code (UDC). Attached to this memorandum is a copy of the memorandum provided to the City Council outlining the purpose of this amendment. The changes being proposed are as follows:

[ADDITIONS: HIGHLIGHTED]

(F) General Requirements.

(5) <u>Temporary Structures</u> on <u>Leased Property</u> in the <u>Takeline Area</u>. Temporary structures (e.g. portable residential barbecue grills and ranges, trampolines, etc.) are permitted to be brought out into the takeline area providing that they are not allowed to remain in any part of the takeline area for more than 72 consecutive hours unless completely enclosed within a fenced area constructed in accordance with Subsection 06.15(J)(6). For temporary structures on unleased property in the takeline area see Article III, Offenses Regarding the Use of the Lake Ray Hubbard Takeline, of Chapter 22, Miscellaneous Offenses, of the Municipal Code of Ordinances.

Also attached to this memorandum is a copy of the draft ordinance for the proposed change. In accordance, with Section 02.04(B) of Article 11, *Development Applications and Review Procedures*, of the Unified Development Code (UDC), staff brought the proposed amendment forward to the Planning and Zoning Commission for a recommendation to the City Council. On May 11, 2021, the Planning and Zoning Commission approved a motion to recommend approval of the text amendment by a vote of 5-0, with Commissioners Moeller and Conway absent.

Staff has sent out a 15-day notice to the Rockwall Herald Banner in accordance with all applicable state laws and Section 02.03(A)(3) of Article 11, *Development Applications and Review Procedures*, of the Unified Development Code (UDC). Should the City Council have any questions staff will be available at the meeting on *May 17, 2021*.



PHONE: (972) 771-7745 • EMAIL: PLANNING@ROCKWALL.COM

TO: Mayor and City Council

CC: Mary Smith, Interim City Manager

Joey Boyd, Assistant City Manager

Frank Garza, City Attorney

Jeffrey Widmer, Chief Building Official

FROM: Ryan Miller, Director of Planning and Zoning

DATE: April 5, 2021

SUBJECT: Regulatory Actions for Improvements and Storage on Unleased Land within the Takeline

Mayor Pruitt has asked staff to include this item on the April 5, 2021 City Council agenda for discussion and direction. Specifically, staff has been asked to address unlawful improvements and storage within the takeline on property that is not currently being leased. As the City Council is aware, changes to the takeline ordinance contained in the Unified Development Code (UDC) were recently adopted by the City Council [Ordinance No. 21-01] on January 4, 2021. As part of these changes the takeline lease fees were decreased to \$200.00 for new leases with an annual renewal fee of \$100.00. The City Council also directed staff to offer leases at no cost to all property owners who do not currently have a valid takeline lease for a period of 30-days. The attached letter and updated lease would offer free leases to owners that do not have current leases under the new terms adopted by the takeline ordinance (approximately 98 properties). If directed to proceed, the attached letter and lease will be sent out to these property owners by certified mail on April 20, 2021.

However, while the City has reduced the fees and will waive the costs of a new or renewal lease for a 30-day period, there may be some property owners who may refuse to lease the takeline. Therefore, to address the unlawful use of the takeline -- at the City Council's discretion -- the following example language could be adopted and codified in the Municipal Code of Ordinances under a new article in Chapter 22, Miscellaneous Offenses:

Section 22-139 - 22-150. RESERVED

Article III. Offenses Regarding the Use of the Lake Ray Hubbard Takeline

Section 22-51. Unlawful Use of Unleased Land within the Lake Ray Hubbard Takeline

- (a) It shall be unlawful for any person to construct, store, or place any permanent or temporary improvement (e.g. raised garden beds, gardens, landscaping, patios, decks, lighting [decorative or otherwise], boat whips, and etc.) or object (e.g. patio furniture, chairs, decorative landscape pots, trampolines, hammocks, and etc.) on any portion of the unleased land within the Lake Ray Hubbard Takeline that remains in place for a period of 24 consecutive hours.
- (b) It shall be unlawful for any person to alter the unleased land within the Lake Ray Hubbard Takeline in anyway so as to change the grade of the property, remove vegetation, alter or remove trees, change the natural coast line of the lake, alter drainage patterns, or any other change that effects the natural environment of the property.
- (c) It is an exception to an offense under Subsection (a) and (b) for a person that holds a valid takeline lease; however, these properties shall be subject to the regulations contained within Subsection 06.15, *Lake Ray Hubbard Takeline Overlay (TL OV) District*, of Article 05, *District Development Standards*, of the Unified Development Code (UDC).

Section 22-52. Enforcement within the Lake Ray Hubbard Takeline

- (a) The City shall have the authority to administer and enforce the provisions of this article as may be permitted by the City's Interlocal Agreement with the City of Dallas and as allowed by this Municipal Code of Ordinances. Any person who violates a provision of this article, or fails to comply therewith, or with any of the requirements thereof, is subject to suit for injunctive relief as well as in Municipal Court. Any violation of this article is declared to be a nuisance.
- (b) In the event of a violation of this article, the City shall first issue a notice of violation and allow the property owner five (5) business days to remove the violation and return the property to its natural state. Thereafter, any person violating any provision of this article shall -- *upon conviction* -- be fined a sum not exceeding \$500.00. Each day that a provision of this article is violated shall constitute a separate offence. An offense under this article is a *Class C Misdemeanor*, punishable by a fine not to exceed \$500.00.
- (c) Nothing in this article shall be construed as a waiver of the City's right to bring a civil action to enforce the provisions of this article and to seek remedies as allowed by law, including but not limited to the following: [1] injunctive relief to prevent specific conduct that violates this article or to require specific conduct that is necessary for compliance with this article; and [2] other available relief.

Staff has included an example ordinance with this language for the City Council's review. In addition, to the changes to the Municipal Code of Ordinances, the following changes to the Subsection 06.15, *Lake Ray Hubbard Takeline Overlay (TL OV) District*, of Article 05, *District Development Standards*, of the Unified Development Code (UDC) were also identified:

[ADDITIONS: HIGHLIGHTED]

- (F) General Requirements.
 - (5) <u>Temporary Structures on Leased Property in the Takeline Area</u>. Temporary structures (e.g. portable residential barbecue grills and ranges, trampolines, etc.) are permitted to be brought out into the takeline area providing that they are not allowed to remain in any part of the takeline area for more than 72 consecutive hours unless completely enclosed within a fenced area constructed in accordance with Subsection 06.15(J)(6). For temporary structures on unleased property in the takeline area see Article III, Offenses Regarding the Use of the Lake Ray Hubbard Takeline, of Chapter 22, Miscellaneous Offenses, of the Municipal Code of Ordinances.

Staff has included an example ordinance with this language for the City Council's review. If the City Council chooses to direct staff to proceed with these changes, the following is the timeline for all necessary actions:

- April 16, 2021: Staff initiates the text amendments to the Unified Development Code (UDC).
- April 19, 2021: The first reading of the ordinance changing the Municipal Code of Ordinances.
- April 20, 2021: The letter and lease is sent -- by certified mail -- to all property owners who have property adjacent to
 the takeline and which are eligible to lease property.
- April 25, 2021: The 30-day window for property owners who do not currently have a valid lease agreement to enter into a lease agreement at no charge begins.
- May 3, 2021: The second reading of the ordinance changing the Municipal Code of Ordinances.
- <u>May 11, 2021</u>: The Planning and Zoning Commission public hearing concerning ordinance changing the Unified Development Code (UDC).
- May 17, 2021: The City Council public hearing and first reading of the ordinance changing the Unified Development Code (UDC).
- May 25, 2021: The offer for lease agreements with no charge expires and staff begins enforcing the changes with regard to the Municipal Code of Ordinances.
- <u>June 7, 2021</u>: The second reading of the ordinance changing the Unified Development Code (UDC).

As stated above this is an example of the actions that can be taken by the City Council should they wish to regulate improvements and storage on unleased land within the takeline. With this being said, staff can proceed with any action amenable to the City Council. If the City Council has any questions staff and the City Attorney will be available at the April 5, 2021 City Council meeting.

CITY OF ROCKWALL

ORDINANCE NO. 21-XX

AN ORDINANCE OF THE CITY COUNCIL OF THE CITY OF ROCKWALL, TEXAS, AMENDING THE UNIFIED DEVELOPMENT CODE [ORDINANCE NO. 20-02] OF THE CITY OF ROCKWALL, AS HERETOFORE AMENDED, BY AMENDING SUBSECTION 06.15, LAKE RAY HUBBARD TAKELINE OVERLAY (TL OV) DISTRICT, OF ARTICLE 05, DISTRICT DEVELOPMENT STANDARDS, AS DEPCITED IN EXHIBIT 'A' OF THIS ORDINANCE; PROVIDING FOR A PENALTY OF FINE NOT TO EXCEED THE SUM OF TWO THOUSAND DOLLARS (\$2,000.00) FOR EACH OFFENSE; PROVIDING FOR A SEVERABILITY CLAUSE; PROVIDING FOR A REPEALER CLAUSE; PROVIDING FOR AN EFFECTIVE DATE.

WHEREAS, an amendment to the City of Rockwall's Unified Development Code [Ordinance No. 20-02] has been initiated by the City Council of the City of Rockwall to amend Subsection 06.15, Lake Ray Hubbard Takeline Overlay (TL OV) District, of Article 05, District Development Standards, of the Unified Development Code [Ordinance No. 20-02]; and,

WHEREAS, the Planning and Zoning Commission of the City of Rockwall and the governing body of the City of Rockwall in compliance with the laws of the State of Texas and the ordinances of the City of Rockwall have given the requisite notices by publication and otherwise, and have held public hearings and afforded a full and fair hearing to all property owners generally and to all persons interested in and situated in the city's corporate boundaries, and the governing body in the exercise of its legislative discretion, has concluded that the Unified Development Code [Ordinance No. 20-02] should be amended as follows:

NOW, THEREFORE, BE IT ORDAINED BY THE CITY COUNCIL OF THE CITY OF ROCKWALL, TEXAS:

SECTION 1. That Section 06.15, *Lake Ray Hubbard Takeline Overlay (TL OV) District*, of Article 05, *District Development Standards*, of the Unified Development Code [*Ordinance No. 20-02*] of the City of Rockwall, as heretofore amended, be and the same is hereby amended as specifically described in *Exhibit 'A'* of this ordinance:

SECTION 2. That any person, firm, or corporation violating any of the provisions of this ordinance shall be deemed guilty of a misdemeanor and upon conviction shall be punished by a penalty of fine not to exceed the sum of *Two Thousand Dollars* (\$2,000.00) for each offense and each and every day such offense shall continue shall be deemed to constitute a separate offense;

SECTION 3. That if any section, paragraph, or provision of this ordinance or the application of that section, paragraph, or provision to any person, firm, corporation or situation is for any reason judged invalid, the adjudication shall not affect any other section, paragraph, or provision of this ordinance or the application of any other section, paragraph or provision to any other person, firm, corporation or situation, nor shall adjudication affect any other section, paragraph, or provision of the Unified Development Code [Ordinance No. 04-38], and the City Council declares that it would have adopted the valid portions and applications of the ordinance without the invalid parts and to this end the provisions for this ordinance are declared to be severable;

SECTION 4. That this ordinance shall take effect immediately from and after its passage.

PASSED AND APPROVED BY THE CITY COUNCIL OF THE CITY OF ROCKWALL, TEXAS, THIS THE 7^{TH} DAY OF JUNE, 2021.

Kevin	Fowler,	Mayor	
reviii	rowiei.	IVIAVUI	

ATTEST:

Kristy Cole, City Secretary

APPROVED AS TO FORM:

Frank J. Garza, City Attorney

1st Reading: <u>May 17, 2021</u>

2nd Reading: June 7, 2021

Exhibit 'A'

Section 06.15, Lake Ray Hubbard Takeline Overlay (TL OV) District, of Article 05, Development Standards, of the Unified Development Code (UDC)

- (F) General Requirements.
 - (5) Temporary Structures on Leased Property in the Takeline Area. Temporary structures (e.g. portable residential barbecue grills and ranges, trampolines, etc.) are permitted to be brought out into the takeline area providing that they are not allowed to remain in any part of the takeline area for more than 72 consecutive hours unless completely enclosed within a fenced area constructed in accordance with Subsection 06.15(J)(6). For temporary structures on unleased property in the takeline area see Article III, Offenses Regarding the Use of the Lake Ray Hubbard Takeline, of Chapter 22, Miscellaneous Offenses, of the Municipal Code of Ordinances.

CITY OF ROCKWALL, TEXAS MEMORANDUM

TO: Honorable Mayor and City Council

CC: Mary Smith, Interim City Manager

Joey Boyd, Assistant City Manager

FROM: Travis E. Sales, Director of Parks and Recreation

DATE: May 17, 2021

SUBJECT: Scott Self Lighthouse at The Harbor

The Park and Recreation Board acting as the Park Naming Committee heard a request to name the lighthouse at The Harbor after Scott Self. The board was provided a list of Scott Self's community achievements and community involvement. The board voted 5-0 with Kevin Johnson and Peggy Mauroff absent to approve the request.

If approved by City Council, the Director of Parks and Recreation will meet with the Self family to design a bronze plaque with verbiage. Parks and Recreation staff will schedule a dedication at the start of one of the Concerts by the Lake in the summer of 2021 to do a ribbon cutting and recognize Scott Self by unveiling the Scott Self Lighthouse at The Harbor.

Parks and Recreation Staff request that the City Council review and consider this request.



MEMORANDUM

TO: Mary Smith, Interim City Manager

CC: Honorable Mayor and City Council

FROM: Ryan Miller, Director of Planning and Zoning

DATE: May 17, 2021

SUBJECT: A2021-001; EXPIRING 212 DEVELOPMENT AGREEMENTS FOR AREAS 1

AND 4

Attachments
Memorandum
Location Maps
Example Notification Letters
Extension Request Letters

Summary/Background Information

A2021-001 - Discuss and consider the expiration of existing 212 Development Agreements for two (2) areas contiguous with the City of Rockwall's corporate limits and being identified as: (Area 1) approximately 177.47-acres of land generally located southeast of Hanby Lane and Buffalo Way Road; and (Area 4) approximately 24.98-acres of land located along the southeast side of FM550, south of SH276; and take any action necessary.

Action Needed

The City Council is being asked to extend the 212 Development Agreements or annex the subject properties in Areas 1 & 4 as identified above.



PHONE: (972) 771-7745 • EMAIL: PLANNING@ROCKWALL.COM

TO: Mayor and City Council

CC: Mary Smith, *Interim City Manager*

Joey Boyd, Assistant City Manager

FROM: Ryan Miller, Director of Planning and Zoning

DATE: May 17, 2021

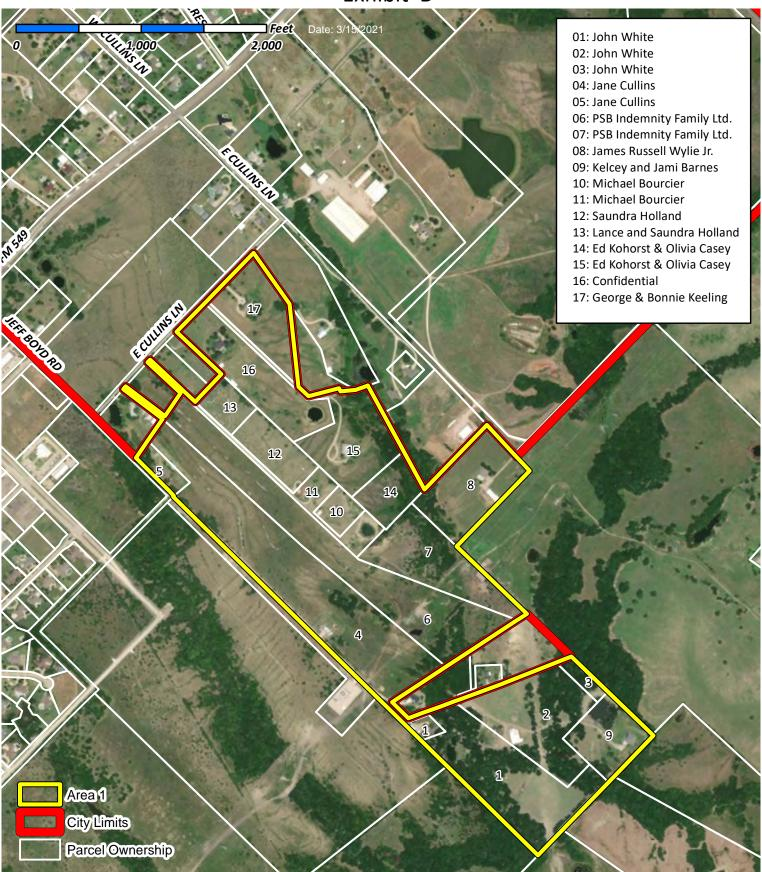
SUBJECT: A2021-001; Expiring 212 Development Agreements for Area's '1 & 4'

On October 18, 2010, the City Council approved an action to execute a 212 Development Agreement [Case No. A2010-001] with various property owners within the two (2) annexation areas depicted in Exhibit 'A'. The initial term of the 212 Development Agreement was three (3) years from the date the original agreement was executed (i.e. October 18, 2010); however, the City Council approved two (2) subsequent terms for an additional eight (8) years (i.e. a five [5] year extension in 2013 and a three [3] year extension in 2018), which extended the expiration to October 18, 2021. In accordance with Section 12, Term and Extension, of the approved 212 Development Agreement, city staff has mailed a written notification to all qualifying property owners notifying them of the expiration date. The notifications were sent by mail more than 180 days prior to the expiration of the agreement. Additionally, staff mailed ten (10) of the property owners a second notice by mail on April 16, 2021 or more than 150 days prior to the expiration of the agreement. A final notice was mailed to three (3) of the property owners by staff via certified mail on April 30, 2021. As of this memorandum, staff has received extension requests from all property owners. A map of the areas with the property owner information is contained in Exhibit 'B' of the attached packet.

Section 12, Terms and Extension, of the approved 212 Development Agreement permits the City Council to grant a subsequent term. Furthermore, the Texas Local Government Code allows the City Council to extend a 212 Development Agreement for successive time periods not to exceed a period of 15 years, with the total duration of the contract (i.e. the initial time period plus each successive time period) not to exceed 45 years. The 212 Development Agreement was originally approved in 2010, and granted a five (5) year extension on October 18, 2013 and a subsequent extension for three (3) years on October 18, 2021. This means that the total term of the agreement is at 11-years, and is set to expire on October 18, 2021.

Staff has placed a copy of the extension requests, the 180-day, and 150-day expiration notices in the packet for the City Council's review. It should be noted that the City Council has the discretion to continue the 212 Development Agreement for a subsequent term or elect to annex the subject properties at the termination of this agreement. Regardless of the City Council's choice, staff will be required to send a letter via certified mail notifying the affected property owners of the City Council's decision by <u>July 10, 2021</u>. Should the City Council have any questions staff will be available at the May 17, 2021 meeting.

Exhibit 'B'





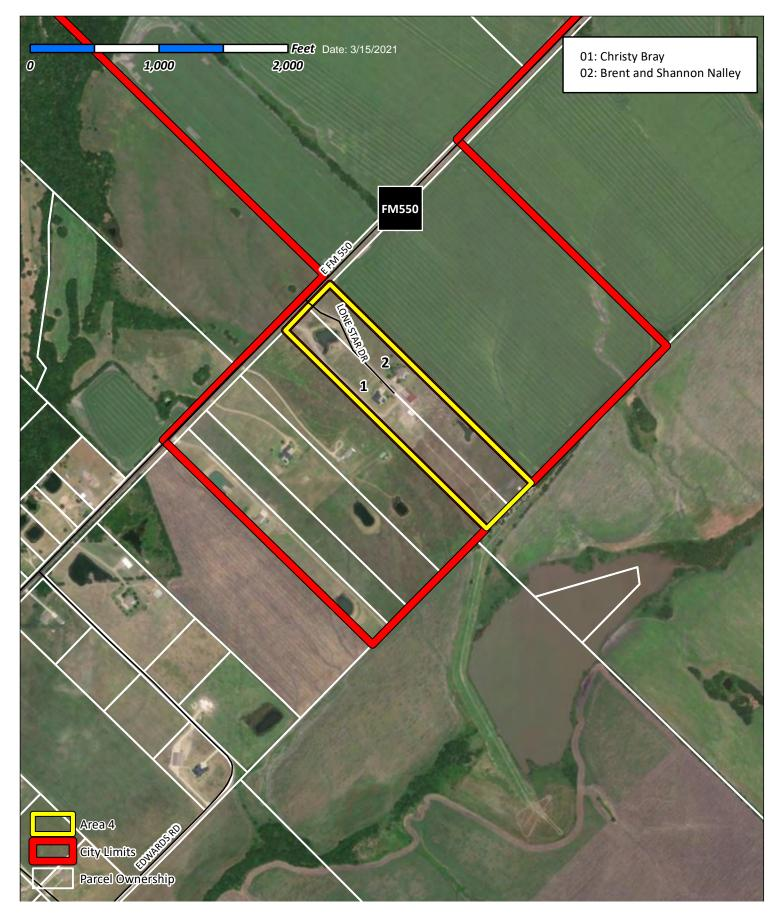
City of Rockwall Planning and Zoning Department

Planning and Zoning Department 385 S. Goliad Street Rockwall, Texas 75087 (P): (972) 771-7745 (W): www.rockwall.com

A2021-001 Area 1

The City of Rockwall GIS maps are continually under development and therefore subject to change without notice. While we endeavor to provide timely and accurate information, we make no guarantees. The City of Rockwall makes no warranty, express or implied, including warranties of merchantability and fitness for a particular purpose. Use of the information is the sole responsibility of the user.







City of Rockwall Planning and Zoning Department 385 S. Goliad Street

Rockwall, Texas 75087 (P): (972) 771-7745 (W): www.rockwall.com

A2021-001 Area 4

The City of Rockwall GIS maps are continually under development and therefore subject to change without notice. While we endeavor to provide timely and accurate information, we make no guarantees. The City of Rockwall makes no warranty, express or implied, including warranties of merchantability and fitness for a particular purpose. Use of the information is the sole responsibility of the user.





March 19, 2021

Property Owner Name Attn: Property Owner Property Address Rockwall, TX 75087

RE: A2021-001; Extension of 212 Development Agreement for property that is generally contiguous with the City of Rockwall's city limits line and being described as follows:

☑ Tract 00-00 of the W. W. Ford Survey, Abstract No. 80, 0.00-Acres (PT of 10.00 AC TR)

Dear Property Owner:

On October 18, 2010 (*i.e.* the effective date), the City of Rockwall entered into a 212 Development Agreement (Case No. A2010-001) with you as authorized by the Texas Local Government Code. The term of this original agreement was for three (3) years expiring on October 18, 2013; however, the City Council approved two (2) subsequent terms for an additional eight (8) years (*i.e.* a five [5] year extension in 2013 and a three [3] year extension in 2018), which extended the expiration to October 18, 2021. Effectively, the 212 Development Agreement -- in accordance with Section 212 of the Texas Local Government Code -- allows a property owner to request an extension or termination of this agreement prior to its expiration and under the following terms:

<u>Section 12.</u> Term and Extension. The initial term of this Agreement shall be for a period of five (5) years from the Effective Date (the 'Term'). The Effective Date of the agreement shall be the date the agreement is executed by the City. Within 180 days prior to end of the Term of the agreement, the City shall notify the Owner(s) in writing that the agreement is due to expire.

If the owner(s) desire to extend the operation of this agreement beyond its initial and subsequent terms, the owner(s), at least 150 days prior to the end of the initial term, shall submit a written request to the City for such extension (*i.e. Extension Request*). The City, will at least 90 days prior to the end of the term notify owners in writing, delivered by certified mail, with respect to its decision whether to extend the agreement for an additional term (*referred to as a "Subsequent Term"*). In the event such written notice from the City of its decision is not received by the owner(s) at least 90 days prior to the end of that term such extension request is deemed granted and this agreement continues for another subsequent term. In addition, according to the agreement:

<u>Section 13.</u> Termination. The Owner(s) shall be deemed to have filed a petition for voluntary annexation as of the end of the Term of this agreement. Any annexation proceedings pursuant to this section shall be commenced within thirty-one (31) days after the end of the Term.

If the owner(s) does not provide an extension request pursuant to Section 12, or upon a written decision by the City not to extend the term of this agreement for a subsequent term following the term, then owner(s) shall be deemed to have filed a petition for voluntary annexation as of the end of the term of this agreement. If the owner(s) submitted an extension request, then a notice pursuant to Section 13 by the City stating that it has decided not to extend the term of this agreement shall also include a notification whether it intends -- subject to the procedures required by law -- to accept the petition for voluntary annexation. If owner(s) did not submit an extension request then the City, at least 90 days prior to the end of the initial term, shall provide a written notification to owner(s), by certified mail, whether it intends -- subject



to the procedures required by law -- to accept the petition for voluntary annexation. Any annexation proceedings pursuant to this section shall be commenced within 31 days after the end of the term.

If you intend to submit an Extension Request, the written request must be received by the City no later than May 21, 2021 -- which is 150 days prior to the end of term -- to be considered by the City Council. If you have already submitted a request for extension, please disregard this requirement.

All extension requests should be submitted to the City of Rockwall Planning Department at 385 South Goliad Street, Rockwall, Texas, 75087. If you have any specific questions about your options under this procedure please feel free to contact the Planning Department staff at (972) 771-7745.

Sincerely,

Ryan Miller, AICP
Director of Planning and Zoning
City of Rockwall

CC: Planning Department





2nd NOTICE – (First notice mailed on March 19, 2021 [180 days prior to the end of the term])

April 16, 2021

Property Owner Name Attn: Property Owner Property Address Rockwall, TX 75087

RE: A2021-001; Extension of 212 Development Agreement for property that is generally contiguous with the City of Rockwall's city limits line and being described as follows:

☑ Tract 00-00 of the W. W. Ford Survey, Abstract No. 80, 0.00-Acres (PT of 10.00 AC TR)

Dear Property Owner:

On October 18, 2010 (*i.e.* the effective date), the City of Rockwall entered into a 212 Development Agreement (Case No. A2010-001) with you as authorized by the Texas Local Government Code. The term of this original agreement was for three (3) years expiring on <u>October 18, 2013</u>; however, the City Council approved two (2) subsequent terms for an additional eight (8) years (*i.e.* a five [5] year extension in 2013 and a three [3] year extension in 2018), which extended the expiration to <u>October 18, 2021</u>. Effectively, the 212 Development Agreement -- in accordance with Section 212 of the Texas Local Government Code -- allows a property owner to request an extension or termination of this agreement prior to its expiration and under the following terms:

<u>Section 12.</u> Term and Extension. The initial term of this Agreement shall be for a period of five (5) years from the Effective Date (the 'Term'). The Effective Date of the agreement shall be the date the agreement is executed by the City. Within 180 days prior to end of the Term of the agreement, the City shall notify the Owner(s) in writing that the agreement is due to expire.

If the owner(s) desire to extend the operation of this agreement beyond its initial and subsequent terms, the owner(s), at least 150 days prior to the end of the initial term, shall submit a written request to the City for such extension (i.e. Extension Request). The City, will at least 90 days prior to the end of the term notify owners in writing, delivered by certified mail, with respect to its decision whether to extend the agreement for an additional term (referred to as a "Subsequent Term"). In the event such written notice from the City of its decision is not received by the owner(s) at least 90 days prior to the end of that term such extension request is deemed granted and this agreement continues for another subsequent term. In addition, according to the agreement:

<u>Section 13.</u> Termination. The Owner(s) shall be deemed to have filed a petition for voluntary annexation as of the end of the Term of this agreement. Any annexation proceedings pursuant to this section shall be commenced within thirty-one (31) days after the end of the Term.

If the owner(s) does not provide an extension request pursuant to Section 12, or upon a written decision by the City not to extend the term of this agreement for a subsequent term following the term, then owner(s) shall be deemed to have filed a petition for voluntary annexation as of the end of the term of this agreement. If the owner(s) submitted an extension request, then a notice pursuant to Section 13 by the City stating that it has decided not to extend the term of this agreement shall also include a notification whether it intends -- subject to the procedures required by law -- to accept



the petition for voluntary annexation. If owner(s) did not submit an extension request then the City, at least 90 days prior to the end of the initial term, shall provide a written notification to owner(s), by certified mail, whether it intends -- *subject* to the procedures required by law -- to accept the petition for voluntary annexation. Any annexation proceedings pursuant to this section shall be commenced within 31 days after the end of the term.

If you intend to submit an Extension Request, the written request must be received by the City no later than May 21, 2021 -- which is 150 days prior to the end of term -- to be considered by the City Council. If you have already submitted a request for extension, please disregard this requirement.

All extension requests should be submitted to the City of Rockwall Planning Department at 385 South Goliad Street, Rockwall, Texas, 75087. If you have any specific questions about your options under this procedure please feel free to contact the Planning Department staff at (972) 771-7745.

Sincerely,

Ryan Miller, AICP
Director of Planning and Zoning
City of Rockwall

CC: Planning Department





Final Reminder – (First notice mailed on March 19, 2021, 2nd notice mailed on April 16, 2021)

April 30, 2021

ATTN: Property Owner Property Address Rockwall, TX 75087

RE: A2021-001; Extension of 212 Development Agreement for property that is generally contiguous with the City of Rockwall's city limits line and being described as follows:

☑ Tract 0-0 of the J W Pitman Survey, Abstract No. 181 (0.00- Acres)

Dear Property Owner:

On October 18, 2010 (*i.e.* the effective date), the City of Rockwall entered into a 212 Development Agreement (Case No. A2010-001) with you as authorized by the Texas Local Government Code. The term of this original agreement was for three (3) years expiring on October 18, 2013; however, the City Council approved two (2) subsequent terms for an additional eight (8) years (*i.e.* a five [5] year extension in 2013 and a three [3] year extension in 2018), which extended the expiration to October 18, 2021. Effectively, the 212 Development Agreement -- in accordance with Section 212 of the Texas Local Government Code -- allows a property owner to request an extension or termination of this agreement prior to its expiration and under the following terms:

<u>Section 12.</u> Term and Extension. The initial term of this Agreement shall be for a period of five (5) years from the Effective Date (the 'Term'). The Effective Date of the agreement shall be the date the agreement is executed by the City. Within 180 days prior to end of the Term of the agreement, the City shall notify the Owner(s) in writing that the agreement is due to expire.

If the owner(s) desire to extend the operation of this agreement beyond its initial and subsequent terms, the owner(s), at least 150 days prior to the end of the initial term, shall submit a written request to the City for such extension (*i.e. Extension Request*). The City, will at least 90 days prior to the end of the term notify owners in writing, delivered by certified mail, with respect to its decision whether to extend the agreement for an additional term (*referred to as a "Subsequent Term"*). In the event such written notice from the City of its decision is not received by the owner(s) at least 90 days prior to the end of that term such extension request is deemed granted and this agreement continues for another subsequent term. In addition, according to the agreement:

<u>Section 13.</u> Termination. The Owner(s) shall be deemed to have filed a petition for voluntary annexation as of the end of the Term of this agreement. Any annexation proceedings pursuant to this section shall be commenced within thirty-one (31) days after the end of the Term.

If the owner(s) does not provide an extension request pursuant to Section 12, or upon a written decision by the City not to extend the term of this agreement for a subsequent term following the term, then owner(s) shall be deemed to have filed a petition for voluntary annexation as of the end of the term of this agreement. If the owner(s) submitted an extension request, then a notice pursuant to Section 13 by the City stating that it has decided not to extend the term of this agreement shall also include a notification whether it intends -- subject to the procedures required by law -- to accept the petition for voluntary annexation. If owner(s) did not submit an extension request then the City, at least 90 days prior



to the end of the initial term, shall provide a written notification to owner(s), by certified mail, whether it intends -- subject to the procedures required by law -- to accept the petition for voluntary annexation. Any annexation proceedings pursuant to this section shall be commenced within 31 days after the end of the term.

If you intend to submit an *Extension Request*, the written request must be received by the City no later than May 21, 2021 -- which is 150 days prior to the end of term -- to be considered by the City Council. If you have already submitted a request for extension, please disregard this requirement.

All extension requests should be submitted to the City of Rockwall Planning Department at 385 South Goliad Street, Rockwall, Texas, 75087. If you have any specific questions about your options under this procedure please feel free to contact the Planning Department staff at (972) 771-7745.

Sincerely,

Ryan Miller, AICP
Director of Planning and Zoning
City of Rockwall

CC: Planning Department



Brent and Shannon Nalley

269 Lonestar Dr.

Royse City, TX 75189

RE: A2021-001; Extension of 212 Development

Agreement for Tract 1-9 of the JW Pitman Survey Abstract No.

181 (12.49 Acres)

To Whom It May Concern,

In response to the letter we received on April 20th, 2021,

regarding the need to submit a written request to extend the term of the annexation, we would like this to officially serve as notice that we do wish to extend.

Please advise if there is any additional requirements in order for the extension to be granted. In the event we hear nothing further, we will assume this will suffice.

Regards,

Brent Nalley 214 676 3336

Brent.nalley@examworks.com

Sunt Mol

Ryan Miller, AICP Director of Planning & Zoning Department City of Rockwall

We desire to extend the operation of the 212 Development Agreement for Area 4, 270 Lonestar Dr, Royse City, TX 75189.

Sincerely,

Christy Bray Huddleston

270 Lonestar Dr

Royse City, TX 75189

214-499-5052

Ryan Miller, AICP Director of Planning and Zoning City of Rockwall

April 2, 2021

Dear Mr. Miller,

We are in receipt of your letter dated March 19, 2021 regarding terms and extension of the 212 Development agreement.

Please let this letter serve as our request to not end the extension but extend it another five (5) years.

Thank you. Respectfully,

Ed Kohorst Follows
Olivia Casey

831 Cullins Road

Rockwall, Texas 75032



To: City of Rockwall

Planning + Zoning Department

385 S. Coliad St

Rockwall, Dx. 75087

From: Georgew/Bonnie C. Keeling 2008 Cullins Road Rockwall, 2x 75032

RE: A2021-001 Ext. of 212 Development Agreement Tract 40-6 Of the W.W. Ford Survey Abstract # 80, 8.0 acres

I am requesting an extension of this agreement.

Thank-You, Bonnie C. Keeling 4/18/21





March 26, 2021

Ryan Miller. AICP Director of Planning & Zoning City of Rockwall 385 S. Goliad Street Rockwall, TX 75087

Re:

Extension Request of 212 Development Agreement for property description

A0080 W W Ford, Tract 17-02, Acres 9.75

Dear Mr. Miller:

Please accept this letter as a formal request to extend the 212 Development Agreement as it relates to my property described above. The current agreement will terminate this October unless there is an agreement for an extension. I would like to continue under the terms of the Agreement for an additional five year period. I understand that this request for an extension is subject to the approval and acceptance of the Rockwall City Council.

Thank you for accepting this request for an extension and communicating same to the City Council of Rockwall for their review. If you have any questions, please feel free to contact me.

Sincerely,

James Russell Wylie Jr.

Enclosures:

Notice Letter dated March 19, 2021

Kursell Wylie fr.

March 23, 2021

Rockwall City Council 385 South Goliad Street Rockwall, Texas 75087

RE: A2021-001 Extension Request of 212 Agreement

Tract 13-1 of the W.W. Ford Survey, Abstract No 80, 16.53 ac (PT of 30.61 AC TR)

Tract 13-7 of the W.W. Ford Survey, Abstract No 80, 1.2 ac (PT of 30.61 AC TR)

Tract 13-2 of the W.W. Ford Survey, Abstract No 80, 11.88 ac (PT of 30.61 AC TR)

Dear City Council Members,

I am formally requesting an extension of my 212 agreement for a subsequent term.

Please let me know if you have any questions.

Sincerely,

John R. White 636 Hanby Lane

Rockwall, Texas 75032

March 28, 2021

Rockwall City Council 385 South Goliad Street Rockwall, Texas 75087

RE:

A2021-001 Extension Request of 212 Agreement

Property ID 86814

Barnes Estate, Block A, Lot 1, Acres 6.0000

Dear City Council Members,

I am formally requesting an extension of my 212 agreement for a subsequent term.

Please let me know if you have any questions.

Sincerely,

Kelcey Barnes

721 Hanby Lane

Rockwall, Texas 75032



Mr. Ryan Miller, AICP
Director of Planning and Zoning
City of Rockwall
385 South Goliad
Rockwall, Texas 75087

RE: EXTENSION OF 212 DEVELOPMENT AGREEMENT PROPERTY: Tract 13-17 of the W.W. Ford Survey, Abs. No. 80, 4.53 Acres and; Tract 13-16 of the W.W. Ford Survey, Abs. No. 80, (pt of 4.66 ac tract)

Dear Mr. Miller:

Per the terms of the current agreement regarding the extension of 212 Development Agreement, I am requesting a 3 year extension for the above described property. If you have any questions, please do not hesitate to call me at 214-926-5649.

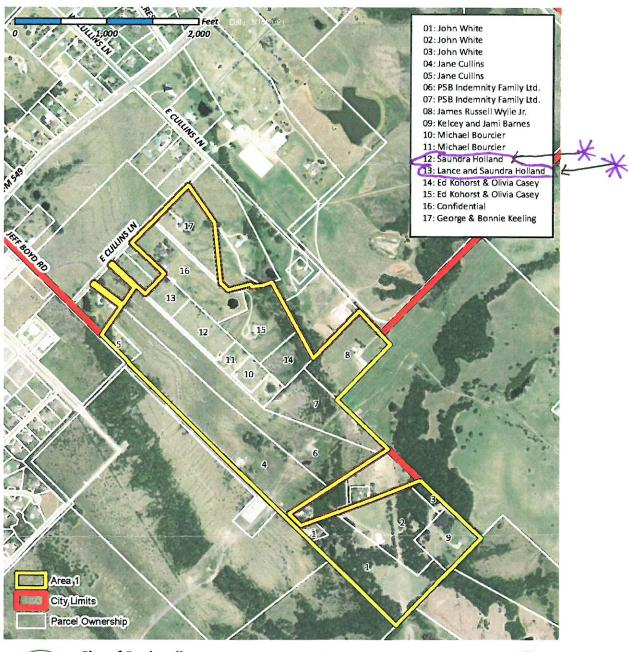
Thank you for your consideration.

Sincerely,

Saundra G. Holland Property Owner



212 Development Agreement Area:





City of Rockwall
Planning and Zoning Department
385 S. Goliad Street
Rockwall, Texas 75087
(P): (972) 771-7745
(W): www.rockwall.com
A2021-001 Area 1

The City of Rockwall GIS maps are continually under development and therefore subject to change without notice. While we endeavor to provide timely and accurate information, we make no guarantees. The City of Rockwall makes no warranty, express or implied, including warranties of merchantability and fitness for a particular purpose. Use of the information is the sole responsibility of the user.



MICHAEL BOURCIER, P.C.

Certified Public Accountant
A PROFESSIONAL CORPORATION

2020 Bill Owens Pkwy, Ste 140 Longview, TX 75604 TEL: (903) 297-8297 FAX: (903) 212-6378

April 16, 2021

City of Rockwall 385 South Goliad Street Rockwall, TX 75087

Re: A2021-001; Extension of 212 Development Agreement for property that is generally contiguous with the City of Rockwall's city limits line and being described as follows:

Tract 13-12 of the W.W. Ford Survey, Abstract No. 80, 3.0- Acres (being part of a larger 5.21-acre tract of land).

Tract 13-13 of the W.W. Ford Survey, Abstract No. 80 2.21-Acres (being part of a larger 5.21-acres tract of land).

Via: Certified mail

Dear Sir or Madame,

It is the desire of Michael Bourcier at 961 Cullins Rd, Rockwall, TX 75032 pursuant to a 212 Development Agreement (case no. A2010-001) as authorized by the Texas local government code to extend this agreement.

Per the attached letter, I am hereby requesting an extension of five (5) years.

Very truly yours,

Michael Bourcier

March 23, 2021

Terry and Sherry Woods 863 Cullins Road Rockwall, Texas 75032

City of Rockwall Attention: Ryan Miller, AICP Director of Planning & Zoning 385 South Goliad Street Rockwall, Texas 75087



RE: **Extension Request** A2021-001; Extension of 212 Development Agreement Tract 40-05 of the W.W. Ford Survey, Abstract No. 80, 10.5- Acres

Dear Mr. Miller:

We are requesting an extension of the 212 Development Agreement for properties contiguous with the City of Rockwall's city limits line and being generally located in the following area:

Area 1: Being a 538.90-Acre Tract of Land located West of SH205, South of FM549, and Northeast of Hanby Lane.

Area 4: Being a 92.25-Acre Tract of land located along the Southeast side of FM 550, South of SH276.

This extension request is in compliance with your letter dated March 19, 2021 and reflects our desire to extend the operation of this Agreement beyond its Term, for an additional 5 years to 2026.

Sherry Nools

Thank you for your consideration.

Sincerely,

Terry and Sherry Woods

Owners